# **DRAFT**

# **2023 TITLE VI PROGRAM UPDATE**



# Information Submitted by:

Sharon Jenkins Marketing & Communication

Maribeth Feke Programming & Planning Felicia Brooks-Williams Office of Equal Opportunity

Joel Freilich Service Management



Chapter 1 INTRODUCTION	4
What Is Title VI?	5
Who Is Responsible for Ensuring Title VI Is Implemented?	5
Chapter 2 THE GENERAL REQUIREMENTS	7
Notice to the Public	8
Title VI Complaint Procedures	8
The Complaint Form	11
Chapter 3 TRANSIT-RELATED INVESTIGATIONS, COMPLAINTS AND LAWSUITS	14
Language Assistance Plan	15
Four Factor Analysis	16
Public Participation Plan	30
Summary of Outreach Activities since last Title VI submission	34
Monitoring Sub-Recipient	34
Non-Elected Committee Membership	35
Board Meeting Policy Decision Documentation	35
Chapter 4 ASSESSMENT AND MONITORING	36
Demographic and Service Profile Maps and Charts	36
Requirement to Set Service Standards and Policies	36
Other Areas of Title VI Considerations.	38
Meaningful Access to LEP Persons	38
Chapter 5 MONITORING PROCEDURES FOR TRANSIT PROVIDERS	39
Requirement for Transit Providers	39
Level of Service Methodology	39
Vehicle Assignment	41
Vehicle Headway	42
On-Time Performance	42
Distribution of Transit Amenities	43
Service Availability	43
Service Quality Supervisory Work Zones	43
Attached Transit and Service Maps	44
Chapter 6 ATTACHMENTS	57
Attachment A: Notice to the Public in English and Spanish – Title VI Signage	58
Attachment B: NEXT GEN RTA System Redesign Public Participation Summary and Schedule	59
Attachment C: The Title VI Board Presentation	65
Attachment D: GCRTA Board Resolution 2023-XXXX	87
Attachment E: Staff Summary & Comments	88
Attachment F: Board Meeting Minutes	89

Attachment G: GCRTA Services Code (December 2018)	90
Attachment H: 2022 Service Management Plan	105
Attachment I: GCRTA Tracts ACS 2020	112
Attachment J: GCRTA Vehicle Assignment by Route 2021	117
Attachment K: GCRTA Vehicle Headway by Route 2021	118
Attachment L: GCRTA On-Time Performance 2021	119
Attachment M: GCRTA Title VI Analysis 4.12.2020	121

# **Chapter 1 INTRODUCTION**

The U.S. Department of Transportation, Federal Transit Administration has implemented guidelines governing applicants, recipients and subrecipients of federal assistance regarding Title VI of the Civil Rights Act of 1964. Specifically, these requirements dictate that the Greater Cleveland Regional Transit Authority (hereinafter the Authority or GCRTA) must ensure that no person, on the ground of race, color, or national origin, be excluded from participation in, be denied benefits of, or be subjected to discrimination under any program or activity receiving federal financial assistance.

GCRTA is committed to providing equality of opportunity for employees, vendors, and customers and to complying with all appropriate Federal and State laws, rules and regulations pertaining to the treatment of minorities, women, disabled persons, and Vietnam-era veterans in all facets of the Authority's activities. GCRTA is equally committed to:

- Ensuring any federally funded transit-related benefits and services are made available and are equitably distributed without regard to race, color, or national origin.
- Ensuring that the level and quality of transit services provide equal access and mobility for any person without regard to race, color, or national origin.
- Ensuring that opportunities to participate in the transit planning and decision-making processes are provided to persons without regard to race, color, or national origin.
- Ensuring that decisions on the location of transit services and facilities are made without regard to race, color, or national origin; and
- Ensuring that corrective and remedial action is taken to prevent discriminatory treatment of any beneficiary based on race, color, or national origin.

The U.S. Department of Transportation, Federal Transit Administration, Region V, approved the Authority's 2020 Title VI Program Update. The approval expires on February 17, 2023. This Program Update conforms to the requirements set forth in Circular 4702.1B, dated October 1, 2012.

#### What Is Title VI?

Title VI is a provision that resulted from the Civil Rights Act of 1964.

"No person shall, on the grounds of race, color, or national origin, be excluded from participation in, be denied the benefits of, or be subjected to discrimination under any program or activity receiving federal assistance."

# -Civil Rights Act of 1964

The purpose of Title VI is to remove barriers and conditions that prevent minority, low-income, and persons with limited English proficiency (LEP) from access to public goods and services. In result, Title VI promotes fairness and equity in federally assisted programs and activities.

### What Does This Mean For GCRTA?

GCRTA, as a recipient of federal financial assistance through the Federal Transit Administration (FTA) is required to prepare a Title VI program update every three years.

GCRTA is subjected to rules and regulations provided through FTA Circular 4702.1B. "Title VI Requirements and Guidelines for Federal Transit Administration Recipients effective October 1, 2012, Circular". This report is provided as documentation of compliance with Title VI of Civil Rights Act of 1964 in accordance with FTA grant recipient requirements. The update is to include policies, practices, and analysis that will illustrate how GCRTA ensures compliance with Title VI.

GCRTA will ensure full compliance with Title VI of the Civil Rights Act of 1964, as amended, and related statutes and regulations in all GCRTA programs and activities. Regarding Title VI, GCRTA is equally committed to ensure that:

- The benefits of its bus and rail services are shared equitably throughout the service area.
- The level and quality of bus and rail services are sufficient to provide equal access to all riders in its service area.
- No one is precluded from participating in GCRTA's service planning and development process.
- Decisions regarding service changes or facility locations are made without regard to race, color or national origin and that development and urban renewal benefitting a community.
- A program is in place for correcting any discrimination, whether intentional or unintentional.

### Who Is Responsible for Ensuring Title VI Is Implemented?

The Board of Trustees, General Manager, Chief Civil Rights Officer, management, and all employees share the responsibility for carrying out GCRTA's commitment to Title VI.

The Sr. Manager of OEO, ADA & DEI of the Office of Equal Opportunity, ADA & DEI is responsible for the day-to-day operation of the program as it relates to complaints and coordinating efforts. The Sr. Manager of OEO, ADA & DEI works with a Title VI team to ensure equal protection of the law as it relates to services and programs provided by GCRTA.

#### The Team consists of the following:

- Felicia Brooks-Williams, Office of Equal Opportunity, ADA & DEI
- Joel Freilich, Director of Service Management
- Sharon Jenkins, Director of Marketing & Communications
- Maribeth Feke, Director of Programming & Planning

To ensure that the Authority continues to comply with all the requirements set forth in Circular 4702.1B, effective date October 12, 2012, the Sr. Manager of OEO, ADA & DEI of the OEO will report quarterly to the Civil Rights (CR) Committee. The CR Committee serves as an opportunity to update the GM and Executive Team of all the civil rights functions. The Sr. Manager provides an update on Title VI, Title VII, ADA, and DEI. In addition, the GM receives updates on Disadvantaged Business Enterprise (DBE), Human Resources (HR) Recruitment and Training efforts, ADA, and legal matters. The agenda includes formal and informal personnel practices to ensure equal treatment; making recommendations to the GM for modifications of GCRTA's policies and practices to enhance affirmative action and equal opportunity efforts; reviewing quarterly department/division reports on goals and timetables and recommending approval; and reporting on Title VI Updates.

GCRTA Board of Directors must also approve the Authority's Title VI program prior to its submittal to FTA.

# **Chapter 2 THE GENERAL REQUIREMENTS**

FTA requires that a Title VI document be submitted in accordance with the Federal Transit Administration (FTA) as part of their Title VI Program.

The General Requirements section of this update contains Title VI Program components required in Chapter III, of FTA Circular 4702.1B. This section includes the following information:

- 1. Title VI Public Notice
- 2. Title VI Complaint Procedures
- 3. Title VI Complaint Form
- 4. List of Title VI Investigations, Complaints and Lawsuits
- 5. Language Assistance Plan
- 6. Public Participation Plan
- 7. Minorities Participation in Public Committees and Councils
- 8. Title VI Compliance for Subrecipients
- 9. Title VI Equity and Fare Analysis
- 10. Board Meeting Minutes and Resolutions

#### **Notice to the Public**

In accordance with Title VI, GCRTA displays a public notice to inform customers of their rights under Title VI. The notice is posted on GCRTA's website, RideGCRTA.com. The notice is also displayed in all GCRTA's transit vehicles (buses and rail cars), and transit facilities such as the main office customer service area, and transit stations.

See Attachment A for the Title VI signage in both English and Spanish.

# **Title VI Complaint Procedures**

This section outlines the Title VI complaint procedures related to providing programs, services, and benefits. However, it does not deny the complainant the right to file formal complaints with the Ohio Civil Rights Commission, Equal Employment Opportunity Commission, and Federal Transit Administration, or seek private counsel for complaints alleging discrimination, intimidation or retaliation of any kind that is prohibited by law.

Title VI of the Civil Rights Act of 1964 prohibits discrimination based on race, color, or national origin in programs receiving federal financial assistance.

#### General

Any person who believes that he or she, individually, or as a member of any specific class of persons, has been subjected to discrimination based on race, color, or national origin as noted below may file a written complaint with the Greater Cleveland Regional Transit Authority's Office of Equal Opportunity, 1240 W. 6th Street, 6th Floor, Cleveland, Ohio 44113. Complainants have the right to complain directly to the appropriate federal agency. Every effort will be made to obtain early resolution of complaints. The option of informal meeting(s) between the affected parties and the Sr. Manager of OEO, ADA & DEI of OEO, ADA & DEI or Specialist may be utilized for resolutions. The Sr. Manager of OEO, ADA & DEI will notify the Chief Civil Rights Officer of all the Title VI complaints and resolutions.

#### Procedure

- 1. The complaint must meet the following requirements:
  - a. Complaint shall be in writing and signed by the complainant(s). In cases where Complainant is unable or incapable of providing a written statement, a verbal complaint may be made. The Sr. Manager of OEO, ADA & DEI or OEO Designee will interview the Complainant and assist the person in converting verbal complaints in writing. All complaints must, however, be signed by the Complainant or his/her representative.
  - b. Include the date of the alleged act of discrimination, the date when the Complainant became aware of the alleged act of discrimination; or the date on which that conduct was discontinued or the latest instance of conduct.
- c. Present a detailed description of the issues, including names and job titles of those individuals perceived as parties in the complaint.
- d. Federal and state law requires complaints be filed within 180 calendar days of the alleged incident.
- 2. Upon receipt of the complaint, the Sr. Manager of OEO, ADA & DEI of OEO will determine its jurisdiction, acceptability and need for additional information, as well investigate the merit of the complaint.
- 3. The Complainant will be provided with a written acknowledgement that GCRTA has either accepted or rejected the complaint.
- 4. A complaint must meet the following criteria for acceptance:

- a. The Complaint must be filed within 180 days of the alleged occurrence.
- b. The allegation must involve a covered basis such as race, color or national origin, age, gender, or disabled.
- c. The allegation must involve a GCRTA service of a Federal-aid recipient, sub-recipient, or contactor.
- 5. A complaint may be dismissed for the following reasons:
- a. The Complainant requests the withdrawal of the complaint.
- b. The Complainant fails to respond to repeated requests for additional information needed to process the complaint.
- c. The Complainant cannot be located after reasonable attempts.
- 6. Once GCRTA's Office of Equal Opportunity decides to accept the complaint for investigation, the Complainant will be notified in writing of such determination. The complaint will receive a case number and will then be logged in a database identifying Complainant's name, basis, alleged harm, race, color, and national origin.
- 7. In cases where GCRTA's Office of Equal Opportunity assumes the investigation of the complaint, within 90 calendar days of the acceptance of the complaint, the Sr. Manager of OEO, ADA & DEI of OEO will prepare an investigative report for the file. The report shall include a narrative description of the incident, identification of persons interviewed, findings and recommendations for disposition.
- 8. The Sr. Manager of OEO, ADA & DEI of OEO will decide on the disposition of the complaint. Dispositions will be stated as follows:
- a. In the event GCRTA is in noncompliance with Title VI regulations or there is enough evidence to substantiate the allegation, a stakeholders' meeting is conducted. A stakeholders meeting includes all the managers and executives that may be involved in a discussion of resolution or disciplinary action.
- 9. Notice of the Sr. Manager of OEO, ADA & DEI of OEO determination will be mailed to the Complainant. Notice shall include information regarding appeal rights of Complainant and instructions for initiating such appeal. Notice of appeals are as follows:
- a. GCRTA will reconsider this determination if new facts come to light.
- b. If Complainant is dissatisfied with the determination and/or resolution set forth by GCRTA, the same complaint may be submitted to the FTA for investigation. Complainant will be advised to contact the Federal Transit Administration, Office of Civil Rights, 1760 Market Street, Suite 500, Philadelphia, PA 19103, Telephone 215-656-7100.
- 10. A copy of the complaint and GCRTA's investigation report/letter of finding and Final Remedial Action Plan, if appropriate, will be issued to FTA within 120 days of the receipt of the complaint.
- 11. A summary of the complaint and its resolution will be included as part of the Title VI updates to the FTA.

# **Recordkeeping Requirement**

The Senior Manager of the Office of Equal Opportunity will ensure that all records relating to GCRTA's Title VI Complaint Process are maintained with department records.

Records will be available for compliance review audits.

# The Complaint Form



# Greater Cleveland Regional Transit Authority Civil Rights Complaint Form

GCRTA is committed to ensuring that no person is excluded from participation in or denied the benefits of its services based on race, color or nation origin, disability, age, religion, gender, and veteran status. All complaints must be filed within 180 days from the date of the alleged discrimination.

The following information is necessary to assist us in processing your complaint. If you require assistance in completing this form, please contact the Office of Equal Opportunity by calling (216) 356-3085. The completed form must be returned to: GCRTA Office of Equal Opportunity, ADA & DEI: Sr. Manager of Office of Equal Opportunity, 1240 West Sixth Street, Cleveland, OH 44113-1331.

Sec	tion I:				
Tod	ay's Date:				
Y	our Name:				
Н	ome Address:				
С	ity, State & Zip Code:				
Te	elephone No.:		Email Address:		
Acc	essible Format Requirer	ments? □ Large Print □	Audio Tape 🔲 Braille 🗀 TDD 🗀 Other		
Sec	tion II:				
	prohibits discrimination by to the discrimination y		shown below. Check those categories, which you feel		
	Age	Age 40 or over			
	Color	Color of skin, including s	shade of skin within group		
	Disability	Physical or mental disab	Physical or mental disability		
	Sex	Male or female, masculine or feminine, gender identity and pregnancy			
	National Origin	National birth site – may also include person's language, accent, or race			
	Race	Belonging to a GCRTA i associated with race	n race or because of GCRTA in characteristics		
	Religion	Religious/Spiritual belief	S		
	Retaliation	Retaliation <b>for filing a d</b> discriminatory practices	iscrimination complaint or for opposing illegal		
	Sexual Harassment.		lcome sexual advances, requests for sexual favors and harassment of a sexual nature		
	Sexual Orientation	Perceived by others to be in or identified with heterosexuality, homosexuality, bisexuality, etc.			
	Veteran Status	Service in the Armed Forces			

# Section III:

Name of the person(s) responsible for the harm you feel you suffered:	Job Title(s) and/or ID Number:
Location(s) of the occurrence(s):	Route No. and/or Bus No.:
Date(s) and time(s) of the occurrence(s):	Direction: Eastbound or Westbound
Brief description of the person(s) (i.e. gender, race, height, etc.):	
Section IV:	
What type of harm or discriminatory action was taken against you?	
☐ Accommodation ☐ Hostile environment ☐ Servi	ce
f "Other," please specify:	
Section VI: Describe the harm you feel you suffered and how the person(s) you	named above are responsible.
Did anyone witness the harm or discrimination you suffered?	No □ Yes
f "Yes," please indicate who and what they witnessed.	

Section VI:		
What remedy would you like GCR	ΓA to consider?	
Section VII:		
Have you filed this complaint with	any other federal, state, or local agency or with any federal or state court?	?
□ No □ Yes		
If yes, please provide the contact	nformation at the agency/court where the complaint was filed.	
Agency:	Contact Name:	
Address:	Telephone Number:	
City, State & Zip Code:		
Have you previously filed a Title V  If yes, please describe the comple		
·	erial or other information that you think is relevant to your complain tained in this document is true and accurate to the best of my knowledge information and belief.	
Complainant's Signature:	Date:	
Please mail this form to:	GCRTA Office of Equal Opportunity . Manager of the Office of Equal Opportunity 1240 West 6 <sup>th</sup> Street Cleveland, Ohio 44113-1331	

# Chapter 3 TRANSIT-RELATED INVESTIGATIONS, COMPLAINTS AND LAWSUITS

GCRTA maintains a list of active investigations conducted internally by the Office of Equal Opportunity or externally by FTA and entitles other than FTA, including lawsuits and complaints that allege discrimination based on race, color, or national origin. This list includes the date that the transit-related Title VI investigation, lawsuit, or complaint was filed; a summary of the allegation(s); the status of the investigation, lawsuit, or complaint; and actions taken by GCRTA in response, or final findings related to the investigation, lawsuit, or complaint.

There are no active Title VI investigations currently. However, there was an inquiry regarding the implementation of the NextGen Bus System Redesign.

#### Language Assistance Plan

This Limited English Proficiency Plan has been prepared to address the Greater Regional Transit Authority (GCRTA) responsibilities as a recipient of federal financial assistance as they relate to the needs of individuals with limited English proficiency language skills. The plan has been prepared in accordance with Title VI of the Civil Rights Act of 1964, 42 U.S.C. 2000d, et seq., and its implementing regulations, which states that no person shall be subjected to discrimination based on race, color or national origin.

Executive Order 13166, titled Improving Access to Services for Persons with Limited English Proficiency, indicates that differing treatment based upon a person's inability to speak, read, write, or understand English is a type of national origin discrimination. It directs each agency to publish guidance for its respective recipients clarifying their obligation to ensure that such discrimination does not take place. This order applies to all state and local agencies which receive federal funds, including all GCRTA departments receiving federal grant funds.

The GCRTA has developed this Limited Assistance Plan to help identify reasonable steps for providing language assistance to persons with Limited English Proficiency (LEP) who wish to access services by providing a snapshot as of January 2020. As defined Executive Order 13166, LEP persons are those who do not speak English as their primary language and have limited ability to read, speak, write, or understand English. This plan outlines how to identify a person who may need language assistance, the ways in which assistance may be provided, staff training that may be required, and how to notify LEP persons that assistance is available. The Implementation Plan follows the four-factor framework outlined in Implementing the Department of Transportation's Policy Guidance Concerning Recipients' Responsibilities to Limited English Proficient Persons; A Handbook for Public Transportation Providers as prepared by the Federal Transit Administration Office of Civil Rights, April 13, 2007.

# 1.0 FACTOR 1 – THE NUMBER OR PROPORTION OF LEP ELIGIBLE TO BE SERVED OR LIKELY TO BE ENCOUNTERED BY A GCRTA PROGRAM, ACTIVITY, OR SERVICE

GCRTA staff interaction with customers of Limited English Proficiency (LEP) varies depending on department and function of the employee. The following have been identified as the most probable locations:

- Customer Call Center
- Paratransit Reservation Center
- Paratransit Customer Registration (Disabled/Senior Transportation)
- Transit Police
- Public Meetings
- Hiring Events

#### 1.1 Census Data

Data from the US Census Bureau identified English language proficiency of people based on the language spoken at home.

Table A compares the percent of various populations who speak English less than very well over 10 years. Cuyahoga County is the GCRTA service area.

Table A: Population that speaks English less than "very well"

Percent of Population 5 years or older					
Speak English Less than Very Well	2000	2010	2017	2020	
United States	8.10%	8.70%	8.50%	8.20%	
Ohio	2.20%	2.30%	2.40%	2.50%	
Cuyahoga County	3.20%	4.10%	4.20%	4.30%	

Source: DP02, 2020: ACS 5-Year Estimate

Within Cuyahoga County, 4.3% of the population was reported less than "very well" English speaking ability. This is the GCRTA service area boundary. This includes 58 municipalities.

People who speak English as a second language come from a variety of lingual backgrounds.

#### 1.1.1 Cuyahoga County Overview

RTA provides service throughout Cuyahoga County. According to 2016-2020 ACS 5-Year Estimates, Cuyahoga County's population 5 years or older is 1,170,634. Of that, 12.2% speak a language other than English, and 4.3% speak English less than "very well". Table B provides a breakdown of the language groups spoken at home in our service area and table C shows the percent change in LEP populations.

**Table B: Cuyahoga County Population Language Demographics** 

Cuyahoga County, Ohio 2016 -2020 AC	S 5-Year Estir	nates
	Total	Percent
Population 5 years and over	1,170,634	
English only	1,028,266	87.8%
Language other than English	142,368	12.2%
Speak English less than "very well"	49,815	4.3%
Spanish	50,772	4.3%
Speak English less than "very well"	17,328	1.5%
Other Indo-European languages	52,318	4.5%
Speak English less than "very well"	17,938	1.5%
Asian and Pacific Islander languages	20,582	1.8%
Speak English less than "very well"	8,499	0.7%
Other languages	18,696	1.6%
Speak English less than "very well"	6,050	0.5%

Table C – Cuyahoga County Change in LEP Individuals

Cuyahoga County, Ohio 2016 -2020 ACS 5-Year Estimates		Cuyahoga County, 2013-2017 ACS		Percent Change	
	Total	Percent	Total	Percent	
Population 5 years and over	1,170,634		1,184,832		-1.2%
English only	1,028,266	87.8%	1,048,766	88.5%	-1.95%
Language other than English	142,368	12.2%	136,066	11.5%	4.63%
Speak English less than "very well"	49,815	4.3%	50,220	4.2%	-0.81%
Spanish	50,772	4.3%	46,773	3.9%	8.55%
Speak English less than "very well"	17,328	1.5%	16,239	1.4%	6.71%
Other Indo-European languages	52,318	4.5%	52,283	4.4%	0.07%
Speak English less than "very well"	17,938	1.5%	19,098	1.6%	-6.07%
Asian and Pacific Islander					
languages	20,582	1.8%	19,169	1.6%	7.37%
Speak English less than "very well"	8,499	0.7%	8,818	0.7%	-3.62%
Other languages	18,696	1.6%	17,841	1.5%	4.79%
Speak English less than "very well"	6,050	0.5%	6,065	0.5%	-0.25%

Source: US Census, 2016-2020 American Community Survey, DP02

English only speakers have lost population within the three-year ACS data comparison. Spanish and other languages have gained population, increasing the overall number of individuals who speak English less than "very well" even if slightly decreasing the percentage. Cuyahoga County total population has decreased by 1.2%.

Table D: Population and Percent of LEP by language

Cuya	ahoga County, Total Populati	on = 1,198,600	
Language	Estimated LEP Population	% of LEP Population	% of Total Population
Spanish	14300	29.3%	1.2%
Chinese	4700	9.6%	0.4%
Other Slavic Languages	3400	7.0%	0.3%
Russian	3400	7.0%	0.3%
Other Indo-European Languages	3400	7.0%	0.3%
Arabic	3300	6.8%	0.3%
Serbo-Croatian	2200	4.5%	0.2%
Italian	1800	3.7%	0.2%
Polish	1400	2.9%	0.1%
German	1300	2.7%	0.1%
Vietnamese	900	1.8%	0.1%
Other Asian Languages	900	1.8%	0.1%
Korean	800	1.6%	0.1%
Hungarian	800	1.6%	0.1%
French	700	1.4%	0.1%
African Languages	600	1.2%	0.1%
Tagalog	600	1.2%	0.1%
Greek	600	1.2%	0.1%

Source: MPI Data Hub, "Ohio: Languages Spoken by Limited English Proficient (LEP) Individuals Statewide and by County: Number and Share of Total State/County Population"

# 1.1.2 Map Analysis

Geographic locations for limited English proficiency individual by language is shown on Figures 1 through 4. This distinguishes locations of where limited proficiency individuals might interact with the transit system. Data used for this analysis includes the American Community Survey 2016 and 2020 5-year estimates. The 5-year ACS data is an ongoing survey that provides vital information on a yearly basis about individuals. 2020 ACS data is the most recent complete dataset that we can obtain. A map has been created for the following language groups:

- 1. All Limited English Proficiency Speakers
- 2. Spanish Language Speakers Less than Very Well
- 3. Indo-European Language Speakers, Less than Very Well
- 4. Asian Language Speakers, Less than Very Well
- 5. Other Language Speakers, Less than Very Well

# Spanish Speakers include:

Spanish or Spanish Creole

#### Indo-European Speakers include:

- French, including Patois, Cajun
- French, Creole
- Italian
- Portuguese or Portuguese Creole
- German
- Yiddish
- Other West Germanic languages
- Scandinavian Languages
- Greek
- Russian
- Polish
- Serbo-Croatian
- Other Slavic Languages
- Armenian
- Persian
- Gujarati
- Hindi
- Urdu
- Other Indo-European

#### Languages

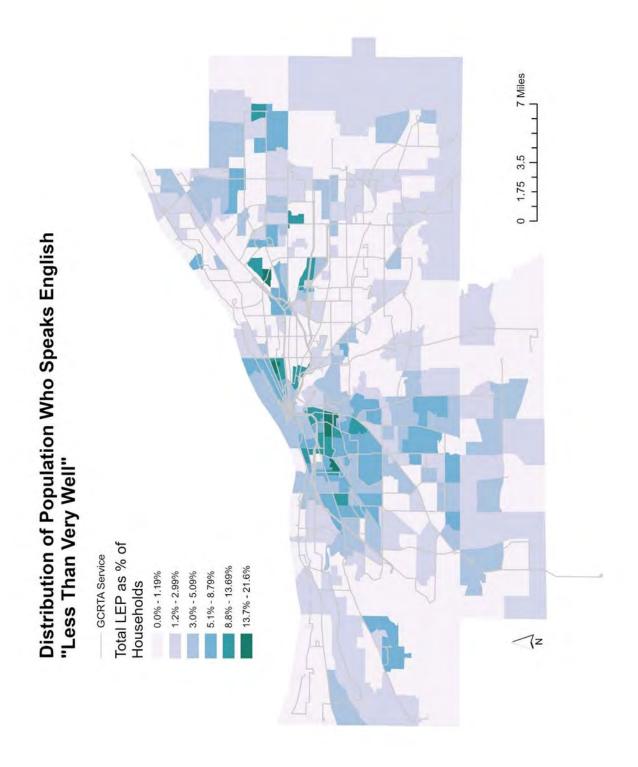
### Asian Speakers include:

- Chinese
- Japanese
- Korean
- Mon-Khmer
- Hmong
- Thai
- Laotian
- Vietnamese
- Other Asian Languages
- Tagalog
- Other Pacific Island Languages

#### Other Language Speakers include:

- Navajo
- Other Native North American Languages
- Hungarian
- Arabic
- Hebrew
- African Languages
- Other Specified Languages

Figure 1



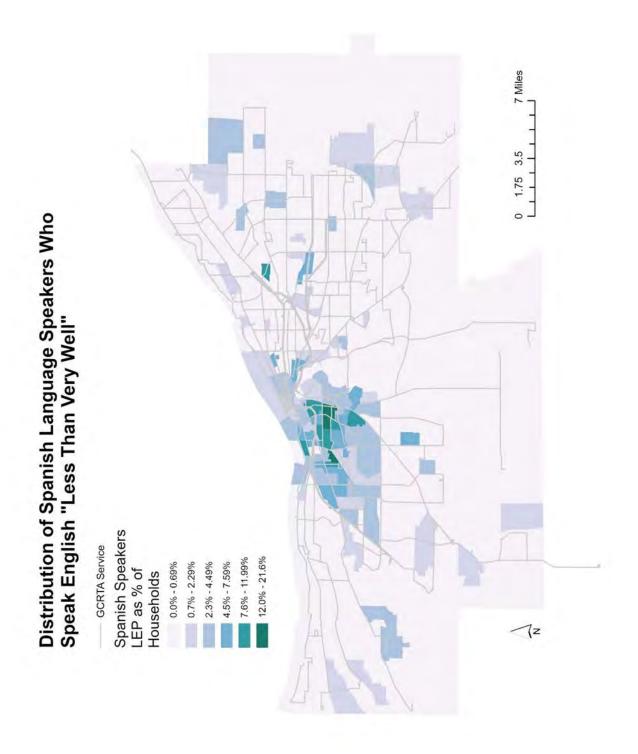


Figure 2

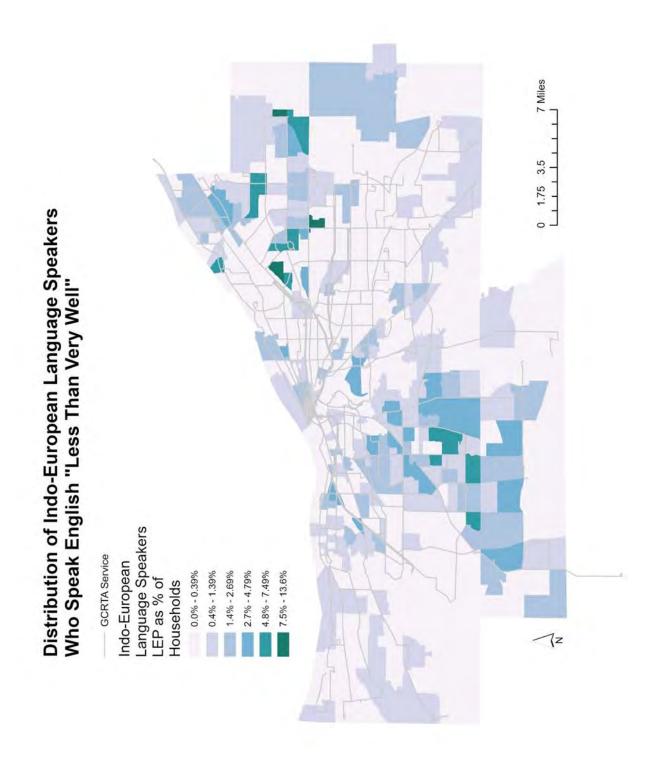


Figure 3

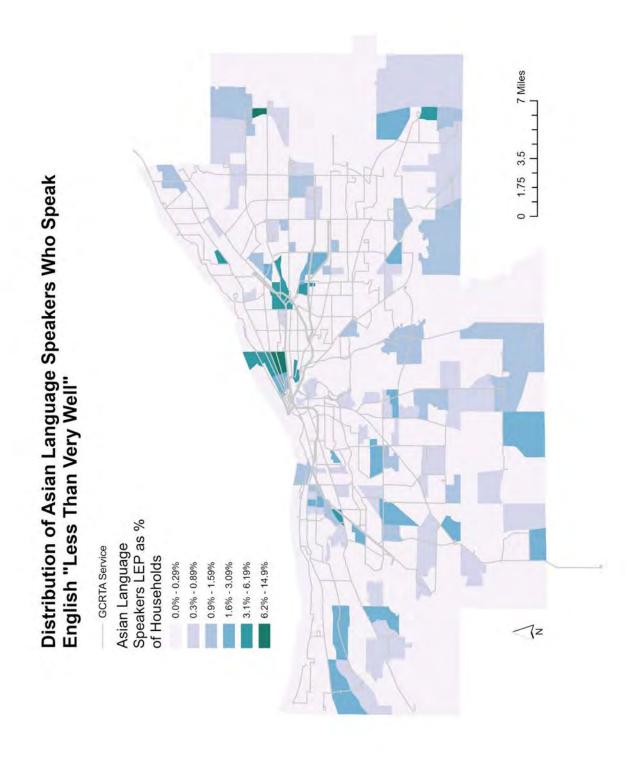


Figure 4

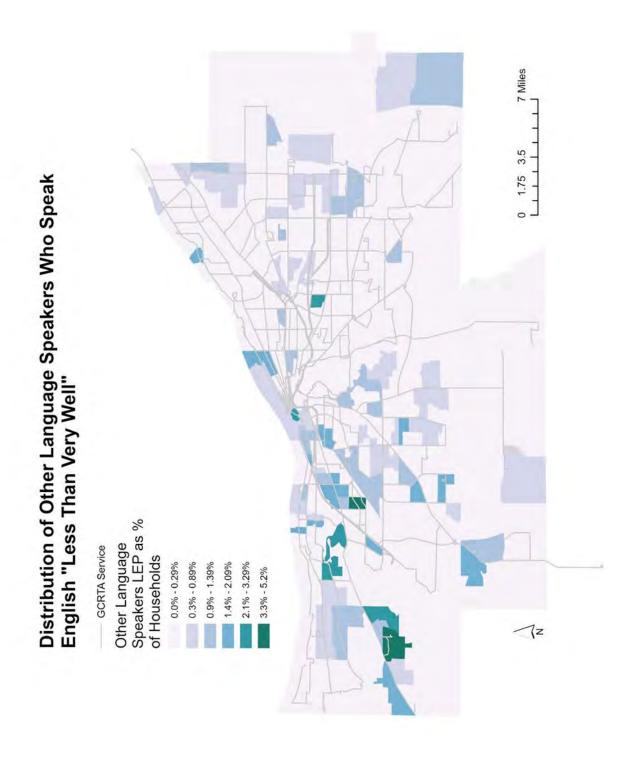


Figure 5

Summarizing the map information:

- Overall, the urban core (City of Cleveland) has a higher percentage of persons who speak another language other than English at home.
- · High concentration of LEP individuals are located on the west side of City of Cleveland
- Indo-European LEP individuals have a high concentration in the southern portion of the County.
- Asian and Pacific, and "other languages" are located throughout the County.

# 2.0 FACTOR 2 – THE FREQUENCY WITH WHICH LEP PERSONS COME IN CONTACT WITH GCRTA PROGRAMS, ACTIVITIES OR SERVICES

GCRTA provides fixed route bus, rail, bus rapid transit, and demand response (Paratransit) services. Various facilities and vehicles provide these services, which requires GCRTA to have community interaction, including operator communication, services dispatch, transit police, and ADA processing.

LEP encounters are not collected. However, RTA has several public outreach groups that may discuss events related to LEP individuals and determine possible solutions. These groups include Citizens Advisory Board and ADA Council.

#### 2.1 LEP Encounters

American Community Survey 2020 data sets for workers aged 16 years and older provided data for travel to work by language proficiency. Table E displays these results. Overall, only 4.3% of the population use public transit as a means of transportation to work and 3.8% of the total working population 16 years or older speak English less than "very well".

Table E: LEP populations means of transportation to work (16 years and older)

	Total	Car, truck, or van drove alone	Car, truck, or van carpooled	Public transportation (excluding taxicab)
Label	Estimate	Estimate	Estimate	Estimate
Workers 16 years and over	582,120	449,872	43,877	24,844
Speak language other than English	12.1%	11.6%	18.7%	9.8%
Speak English less than "very well"	3.8%	3.4%	7.9%	3.6%

Source: US Census, 2020 American Community Survey 5-Year Estimates, S0802

RTA has several key programs and major points of contact with the public that LEP individuals may use. The following describe customer service interactions and opportunities for LEP outreach.

#### 2.1.1 Customer Call Center

The RTA Customer Call Center (RTAnswerline) provides information for general callers on RTA services. It is located within the RTA Main Office Building. The Call Center tracks requests for Spanish-speaking assistance. RTA has bilingual representatives in the Call Center to help anyone who requires Spanish language assistance. Two of the customer service center personnel are bi-lingual in Spanish. The call center records approximately 30 calls per month requiring Spanish translation which is .2 % of the calls received by the Center.

In addition, RTA does have available the Cleveland State University Call Bank for translations to other languages. There is no tracking of usage and is rarely used.

#### 2.1.2 Paratransit Reservation Center

The Paratransit reservation center does not track requests for assistance in arranging trips in other languages. The primary language barrier is Spanish, which is handled by a full-time Spanish speaking reservationist. LEP individuals are not common, averaging four cases a month. Most frequently, the caller will have a family member or friend available on the phone for translation. The Paratransit reservation center is located at the Paratransit District Garage and not within the Main Office Building.

# 2.1.3 Paratransit Customer Registration (Disabled/Senior Transportation), ADA Office

The Paratransit registration is located within the Main Office Building. It screens and registers individuals for reduced fares. Assistance from the Call Center bilingual employee is needed roughly six to eight times a week. It is common for individuals with limited English skills to bring a family member or friend to assist in the translation.

#### 2.1.4 Transit Police

Transit Police rarely encounters non-English speaking individuals. In the event a translator is needed, a Spanish-speaking Transit Police officer, Spanish speaking RTA employee or another first responder has been available to assist. Transit Police have three (3) officers who are fluent in the Spanish Language.

# 2.1.5 Board Meetings and Public Meetings

Translators are provided for Board Meetings when notice is given. This includes American Sign Language interrupters. Public meetings are held in public areas to discuss a service change or development. If notice is given prior to attendance, GCRTA will provide translation assistance.

### 2.1.6.1 Human Resources Hiring Events

In recent years, GCRTA has created a partnership with El Barrio – Workforce Development Center which is part of the Centers for Family and Children. Two or three times a year, GCRTA has an event at their facility to meet with clients and potential job applicants. These events give GCRTA the opportunity to speak to the Hispanic community about general areas of interest and possibly provide employment opportunities. El Barrio provides training to their clients that are interested in becoming a bus Operator at GCRTA, and how to obtain the temporary Commercial Driver's License (CDL) to begin the recruitment process at GCRTA.

GCRTA also has a partnership with the Spanish American Community, where our Human Resources department meet with organization representatives to present GCRTA and open job opportunities.

These processes have been successful at obtaining a diverse workforce and meeting the employment needs for GCRTA.

#### 2.1.6.2 Human Resource -CMSD Outreach

The Department of Education, along with (OCR) determined CMSD needed to provide ESL/Bilingual students with information on how to safely use public transportation. The student's grade levels ranged from K-12 representing over thirty-seven (37) languages. GCRTA Outreach Sessions were held at the following schools.

- · Buhrer Dual Language Academy
- Clark
- Joseph M. Gallagher
- · Luis Munoz Marin
- Scranton
- Thomas Jefferson International Newcomers Academy
- James Ford Rhodes
- · Lincoln West
- Max Hayes

GCRTA literature was translated by CMSD Staff and was provided to students and parents. The literature and presentation focused on the following:

- Bus & Rail Safe Riding Tips (Grade Crossing, Emergency Phone Use)
- Safe Place Program
- Transit Police App (Safe Watch)
- · How to use your fare card/planning your trip
- · Go RTA App
- · What to expect your first time

#### 2.1.7 Office of Small Business

The Office of Small Business participates in the Northeast Ohio Hispanic Chamber of Commerce (NEOHCC)Construction Opportunity Fair. This is an annual event which provides GCRTA an opportunity to highlight contracting opportunities and provide instruction on how to become certified with GCRTA as a minority or woman owned business. Translation services for required forms and documents is also provided.

## 2.2 Other Local Government Agency Experience

RTA will monitor and learn from the City of Cleveland, Cuyahoga County, and Cleveland Municipal School District experiences with LEP individuals. RTA will also reach out to the local planning departments in communities that have a cluster of LEP individuals for assistance on how to best communicate information to specific populations.

RTA participates in regional transit collaboration through the local metropolitan planning organization called NOACA (Northern Ohio Areawide Coordinating Agency). RTA participates in Transit Council where discussions related to transit services and funding. It is an opportunity to share best practices related to customer service and needs.

# 3.0 FACTOR 3 – THE NATURE AND IMPORTANCE OF PROGRAMS, ACTIVITIES, OR SERVICES PROVIDED BY RTA TO THE LEP POPULATION

RTA provides a wide array of transportation service from the regular fixed route system to Paratransit services. Making these services accessible to LEP persons provides transportation choice and is a vital service for individuals without access to personal vehicles.

In addition to transit services, RTA provides service- related information at public meetings and board meetings, and LEP individuals interact and able to access transit police services and hiring events.

# 3.1 Consequences of Language Barriers

The critical services can be divided into three groupings for potential consequences: basic service usage; emergency procedures; and public hearings.

# 3.1.1 Basic Service Usage

LEP individuals could potentially not receive transportation service. It could be an inconvenience to LEP individuals until appropriate translation or assistance is provided. RTA provides Paratransit services, which serves customers that are unable to utilize typical fixed route service. These customers are ADA certified residents, of which some may be LEP customers.

#### 3.1.2 Emergency Procedures

For emergency procedures, it is feasible that there may be an occurrence where an LEP individual would need to evacuate an RTA vehicle or building for life safety purposes or contact the authorities for safety reasons. Recent updates to the safety evacuation signage on busses and trains provide most information pictorially, with limited usage of written instructions. Within RTA facilities, universal exit signage is utilized to direct all patrons out of the facility or to an area of safe refuge.

#### 3.1.3 Public Hearings

LEP individuals could have the inability to understand and provide comment on the proposed service changes or other issues. This may result in an unintentional under-representation of the impact to the greatest number of LEP persons within the limits of RTA's resources. RTA analyzes site locations for public hearings and may provide translation services if needed.

# 4.0 FACTOR 4 -THE RESOURCES AVAILABLE TO RTA AND OVERALL COST TO PROVIDE LEP ASSISTANCE

# 4.1 Inventory of RTA Resources

The RTA reviewed its available resources that could be used for providing LEP assistance, including verbal and written Spanish translation.

#### 4.1.1 Language Assistance

A person who does not speak English as their primary language and who has a limited ability to read, write, speak or understand English may be a Limited English Proficient person and may be entitled to language assistance with respect to RTA services. Language assistance can include interpretation, which means oral or spoken transfer of a message from one language into another language and/or translation, which means the written transfer of a message from one language into another language.

How the RTA staff may identify an LEP person who needs language assistance:

- Post notice of LEP Plan and the availability of interpretation or translation services free of charge in languages LEP persons would understand.
- When the RTA sponsors an informational meeting or event, a staff person may greet participants as
  they arrive. By informally engaging participants in conversation, it is possible to gauge each
  attendee's ability to speak and understand English. Although translation may not be able to be
  provided at the event, it will help identify the need for translation at future events.

# 4.1.2 Current Language Assistance Measures

Although there are a very low percentage of LEP individuals in the RTA service area, that is, persons who speak English less than "very well", the RTA staff will take reasonable steps to provide the opportunity for meaningful access to LEP clients who have difficulty communicating English.

The following resources will be available to accommodate LEP persons:

- Volunteer or staff interpreters for the Spanish language are available and will be provided within a reasonable time period.
- Language interpretation will be accessed for all other languages through a telephone interpretation service.

#### 4.1.3 Printed Materials

GCRTA provides translations of its vital documents in Spanish online. Those Vital Documents include:

- Complaint Form
- Complaint Process
- Notice of Your Rights -Title VI Signage
- Paratransit Application
- Paratransit Booklet

Concurrent with Title VI regulations, Title VI information and documentation is available at www.riderta.com and upon request. Any person who believes he or she has been aggrieved by an unlawful discriminatory

practice under Title VI may file for a complaint with RTA. Each transit vehicle displays signage (in both English and Spanish), informing passengers of their rights protected by Title VI.

# 4.1.4 Monitoring

The plan will be reviewed and updated periodically, or when higher concentrations of LEP individuals are present in the RTA service area. Updates will include the following:

- Current LEP population in the service area
- Need for translation services has changed
- Language assistance programs have been effective and sufficient
- RTA financial resources are sufficient to fund language assistance resources needed
- RTA fully complies with the goals of this LEP Plan
- · Complaints have been received concerning LEP customers

### 4.2 Recent LEP Service Implementations

The following services identified have been implemented to assist the LEP population:

- Fixed Route Bus/Rail Schedules
- With the re-issuance of new schedules for each route, information is now translated in Spanish to direct LEP persons to call the Customer Service Center for additional help.
- Similar information directing Spanish LEP persons to call the Customer Service Center are now placed on the RTA website.
- Emergency Evacuation Procedures
- RTA recently updated all of the emergency evacuation instructions on all busses and trains with universal graphic signage. Text has been augmented or replaced with fully pictorial versions.
- Currently use the universal "EXIT" signs and no further action is required.
- Oral Translations
- RTA has continued to pursue hiring bilingual speakers, with a focus on language group(s) identified through continued outreach as potentially having a significant LEP population using transit.
- Bi-Lingual public meetings on 25Connects project and translation of Executive Summary in Spanish.

#### **Public Participation Plan**

It is the policy of the Greater Cleveland Regional Transit Authority (GCRTA) to encourage public involvement and participation in the decision-making process regarding issues impacting the Authority's customers, including but not limited to service reductions and fare modifications (Resolution No. 1995-25). GCRTA has established

a public involvement process to ensure minority, low-income and LEP populations are engaged through public outreach and involvement activities.

GCRTA Board of Trustees meets monthly. All meetings of the Board, except executive sessions held for purposes required or permitted by law, are open to the public and no person is excluded from any meeting. Time is provided for the public to comment on any issue at each meeting. The GCRTA maintains a list of persons and organizations that wish to receive information from the GCRTA.

#### **Outreach Efforts**

GCRTA solicits comment and customer feedback from interested parties related to major decisions impacting services and fares.

- Public comment and participation are solicited in several ways, including:
- Public Hearings and/or Community Meetings
- Letters written to The Greater Cleveland Regional Transit Authority (GCRTA)
- Comments received via the GCRTA website
- Social media: Facebook and Twitter
- GCRTA's Citizen Advisory Board
- Direct communications with elected officials and community leaders
- Emails to public comment mailbox

### **Public Meetings**

Public meetings are a critical element of the Authority's community involvement program. Meetings are held with the primary objective of sharing information related to specific changes, as well as soliciting feedback from interested parties.

Typically, meetings are held in affected neighborhoods, allowing those audiences that may be impacted by proposed changes, easy access to provide comment. Locations are easily accessible by public transportation and all facilities are ADA compliant.

Notification of meetings are posted at least two weeks in advance in the Cleveland Plain Dealer, as well as the Call and Post (weekly publication targeting Northeast Ohio's African American community). Scheduled meetings are also promoted in the Authority's customer newsletters, website, signage posted on revenue vehicles, audio announcements are aired in passenger facilities, as well as through postings in various media outlets.

The format of the meeting/hearing varies based on the audience and magnitude of the proposed change. In most cases, an "open-house" type meeting is held that spans several hours and is typically conducted in communities that may potentially be impacted by the proposed changes. The meeting would begin with GCRTA staff proving a detailed description of the changes proposed, followed by a period of open comment from meeting attendees. Throughout the meeting, staff would be present to respond directly to customer inquiries and questions.

To encourage the participation of those with a hearing impairment, GCRTA provides sign language interpreters to more effectively Typically, meetings are held in affected neighborhoods, allowing those audiences that may be impacted by proposed changes, easy access to provide comment. Locations are easily accessible by public transportation and all facilities are ADA compliant.

Notification of meetings are posted at least two weeks in advance in the Cleveland Plain Dealer, as well as the Call and Post (weekly publication targeting Northeast Ohio's African American community). Scheduled meetings are also promoted in the Authority's customer newsletters, website, signage posted on revenue vehicles, audio announcements are aired in passenger facilities, as well as through postings in various media outlets.

The format of the meeting/hearing varies based on the audience and magnitude of the proposed change. In most cases, an "open-house" type meeting is held that spans several hours and is typically conducted in communities that may potentially be impacted by the proposed changes. The meeting would begin with GCRTA staff proving a detailed description of the changes proposed, followed by a period of open comment from meeting attendees. Throughout the meeting, staff would be present to respond directly to customer inquiries and questions.

To encourage the participation of those with a hearing impairment, GCRTA provides sign language interpreters to communicate with this audience more effectively. Additionally, a court reporter is present to capture an accurate transcript of comments provided by attendees. These comments are later reviewed and interpreted by the Authority's Service Planning staff and incorporated into the final recommendations prepared for management's consideration.

To better address the needs of those individuals with language barriers, Spanish-speaking staff members are present to provide those translation services.

#### Consideration of Public Comment and Feedback

All comments received regarding proposed changes are reviewed and summarized by Authority staff including Marketing, Service Management, Office of Management & Budget, and Finance. After a general review is completed, staff from affected departments will share information received from the public, along with revised recommendations to the Authority's General Manager, Deputy General Manager of Operations, and other key executive staff for final determination. The final recommendations take info full consideration comments received through the public involvement process and forwarded to the Board of Trustees for consideration. GCRTA staff is committed to faithfully representing all comments received, positive as well as negative, when presenting the results to Management staff and Board of Trustees.

Recommendations endorsed by the Executive Management team are taken to the Authority's Board of Trustees for final action or acceptance.

# Responsibilities

The Service Management Department and the Office of Management & Budget are responsible for the following:

- Develop proposals for consideration related to service modifications and fare increases
- Develop and implement the community involvement plan to solicit customer comments
- Review and summarize the comments
- Based on public comment and input, revise recommendations
- Package final recommendations for approval by the Board of Trustees

The Marketing department is responsible for the following:

- Maintain all documentation related to the public participation process
- Placement of legal notices promoting public hearings at least two weeks prior to scheduled events. Also responsible for the development of other communication strategies to promote the meetings (signs, media releases, flyers)
- Compile and maintain the public comment file for all comments received through all sources (meetings, emails, letters)
- Coordinate use of web-based media for both posting of information and collecting customer comments
- Determine the best format for the meeting

- Make all arrangements for public meetings, including but not limited to, securing the meeting space, retaining hearing interpreters and court reporters, and development and production of all collateral materials for the meeting
- Communicate with elected officials and community leaders in affected areas prior to meetings to review proposals and solicit comment

Summary of Outreach Activities since last Title VI submission

The GCRTA had fare and service changes since the last Title VI submittal. The changes were of the following:

- 1) Fare Reduction based on a fare equity study, the All-Day Passes fare were decreased.
  - a. Updated all time timetables
  - b. During the 2021 Public Image campaign promoted the reduction in fare rates
  - c. Presented at board meeting
  - d. Updated website, signage at Tower City and other areas (not sure where all location are at)
  - e. Leveraged our social channels to advise of the change
  - f. Printed banners hung at various locations
  - g. Paladin
  - h. Fare box price change sticker

Below are links to the two folders in	n SharePoint with	all the creative	we did as well.
All Day Pass Price Change			

All Day Pass Price Change

All Day Pass Price Reduction

2) NEXT GEN Bus System Redesign-engaged with customers to learn that customers prioritized rides for employment, education, and health care with emphasis on providing more frequency, more direct and accessible transportation. Online surveys as well as public engagement sessions were held to facilitate feedback. See attachment B for System Redesign Public Participation Summary and Schedule.

# **Monitoring Sub-Recipient**

At this time, GCRTA has no sub-recipients.

# **Non-Elected Committee Membership**

The Citizens Advisory Committee (CAC) is comprised of representatives selected from public and private agencies, consumer groups, interested individuals, and users of the transit system. The CAC is a transit-related group of volunteers that meet quarterly to discuss relevant issues about the operations of the Authority. The Board of Trustees has appointed (7) members directly, and four (4) members have been selected through the application process. CAC members work to increase citizens' participation in community activities and involve the public in transit decision-making.

CITIZENS ADVISORY BOARD				
MEMBER COMPOSITION	: SEX/ETHNICITY			
African American Male	3			
African American Female	2			
Hispanic Female	1			
White Male	4			
White Female	1			
Total Members	11			

# **Board Meeting Policy Decision Documentation**

In accordance to the FTA C 4702.1n, it is required in the Title VI Update a copy of the board meeting minutes, resolution, and other appropriate documentation showing the board of trustees reviewed and approved the Title XI program. The following information consists of: The following information consist of the:

- The Title VI Board Presentation
- Resolution No. 2023-XXX; Approving the 2023 Title VI Program Update
- Staff Summary & Comments: Approving the 2020 Title VI Program Update
- Board Meeting Minutes

# **Chapter 4 ASSESSMENT AND MONITORING**

# PROGRAM SPECIFIC REQUIREMENTS AND GUIDELINES FOR RECIPIENTS SERVING LARGE URBANIZED AREAS

# **Demographic and Service Profile Maps and Charts**

See the following files (transmitted to FTA digitally):

- 1. Map of Interstate Highways, Arterials, and Major Streets
- 2. Map of Cuyahoga County Census Tracts
- 3. Map of 2021 GCRTA Levels of Service
- 4. Map of Percent Minority Population by Census Tract
- 5. Map of Low-Income Population by Census Tract
- 6. Map of Low-Income & Below Poverty population by Census Tract
- 7. Map of Minority, Below Poverty, and Low-Income Census
- 8. Map of GCRTA Service Availability
- 9. Map of GCRTA Transit Facilities
- 10. Map of Distribution of Transit Amenities (Shelter Locations)
- 11. Map of Location of Fare Media Distribution by Census Tract
- 12. Map of Service Quality Supervisory Work Zones
- 13. Table identifying each tract with its minority/non-minority and low-income/non low-income composition, with tracts highlighted that exceed Cuyahoga County average for both categories. (GCRTA Tracts ACS 2020)
- 14. Greater Cleveland Regional Transit Authority Title VI Analysis 04-12-2020

# Requirement to Set Service Standards and Policies

The Title VI Standards and Policies mentioned above are directly related to Title VI. Specific standard and policies for Vehicle Load, Vehicle Headway (Service Frequency), Vehicle Assignment, On Time Performance, Transit Amenities, can be found in the attached copy of that document.

- a. Establish Procedures: After each decennial census, RTA analyzes census tracts in its service area (Cuyahoga County). RTA designates a tract as "MINLOW" if it meets either or both of the following criteria:
- The minority population percentage of the tract exceeds that of the county.
- The low-income population percentage of the tract exceeds that of the county.

A tract that meets **neither** of the above criteria is designated "NONMINLOW"

b. Establish procedures: Annually, RTA staff classifies routes into two categories according to areas served. RTA classifies a route as MINLOW if at least 1/3 of the route is located in a MINLOW census tract; otherwise the route is classified as NONMINLOW. The RTA staff compares the number of vehicle trips, vehicle miles, and vehicle hours by route category to ensure that minority and/or low-income areas are getting their fair share of service.

Establish internal guidelines: RTA's internal guidelines are presented in section IV of RTA's Title VI Program Update, January 2023.

- c. Evaluate system-wide service changes: Any time RTA plans a significant system-wide service change, RTA will use the procedure in IV.3.7 (4) (a) above to determine whether the plan is discriminatory. If so, RTA will not implement the plan. A significant service change is one that increases or decreases total annual vehicle revenue miles by at least 10 percent.
- d. Conduct compliance assessments: Every three years RTA will assess its service for Title VI compliance in a manner similar to that presented in this document.
- e. Take action on findings: RTA will take action on any findings made by FTA or by RTA's Manager of EEO/ADA Programs.

#### Other Areas of Title VI Considerations.

#### **Changes in Service Features**

RTA's service planning document is the Service Management Plan (SMP), which is prepared annually. The 2022 Service Management Plan Revised February 17, 2022 is attached. Its calls for no significant service changes in 2022. RTA performed one major service change in the reporting period, April 12, 2020; that service change was a result of the COVID-19 pandemic.

Though not required to do so, RTA performed a Title VI analysis on this service change. For more detail see "Greater Cleveland Regional Transit Authority Title VI Analysis\_04-12-2020" file attached to this report. Other service changes in the reporting period did not require a Title VI analysis.

This Title VI Monitoring Report was performed on the RTA service that was in operation in the second half of the year in 2021. All maps and documents reflect the network that was in operation as of December 31, 2021.

#### **Information Dissemination**

Methods used to inform minority, low-income and LEP (Limited English Proficiency) communities of service changes (e.g. public notices, public hearings, other formal and informal public discussions, presentations, meeting, etc.) are as follows:

- Public notices published in local newspapers including those with significant Minority community readership.
- Informational flyers pertaining to hearings or meeting are sent to local community development groups, educational institutions, public officials, senior citizen organizations, churches community groups, and libraries throughout the metropolitan area.
- Flyers or Rider's Alerts are posted on RTA buses and rapid cars, and press releases are sent to all
  print and electronic media.
- Special attention is given to affected service areas.

Service change information is also mailed out to local community service organizations, governmental offices, and in the case of major changes, public hearings are held in the neighborhoods affected. Information community meetings are also scheduled. Please see the LEP Communication Plan for more details.

#### Meaningful Access to LEP Persons

Please reference the Meaningful Access to LEP Persons Communication Plan for more detailed information. Information is provided to the Hispanic population with the assistance of our Hispanic Community Relations Specialist. The Specialist translates as needed to provide two way communication between the Hispanic Community and RTA. RTA also employs staff in the Telephone Information Center (Call Center) who speak Spanish, and RTA translates key documents into Spanish.

#### Chapter 5 MONITORING PROCEDURES FOR TRANSIT PROVIDERS

#### **Requirement for Transit Providers**

The Service Planning Section operates with Title VI considerations as basic criteria of service development. Care is given to ensure Title VI compliance when service changes are made. The Manager of EEO/ADA Programs is informed of service change proposals that require public involvement pursuant to RTA's Service Policy.

#### **Level of Service Methodology**

#### **Vehicle Load**

Overloads are investigated and corrected on a case-by-case basis. Reviewing 2021 complaints, RTA does not have a persistent or chronic overload problem. Vehicle load issues are reported to RTA Management via drivers, supervisors, service monitors, scheduling committee members and customers through website, phone calls, email, written and walk-in reports. The following table summarizes customer complaints related to overcrowding for second half of 2021.

Customer Complaints regarding Overcrowding in second half of 2021

Overc	Overcrowding				
Row		Value			
1	All complaints, 7/1/2021 - 12/31/2021	2,368			
2	Complaints excluding Web Spam / Advertising	2,357			
3	Overcrowded Vehicle complaints	7			
4	Overcrowded Vehicle complaint percentage	0.30%			
5	System total ridership, 7/1/2021 - 12/31/2021	8,714,659			
6	One Overcrowded Vehicle complaint for every rides	1,244,951			
7	Overcrowded Vehicle complaints per 100,000 rides	0.08			
8	MINLOW Max Load - NTD Sample Avg	11.94			
9	MINLOW Max Load Below 20	88%			
10	Non-MINLOW Max Load - NTD Sample Avg	6.83			
11	Non-MINLOW Max Load Below 20	93%			
L					

Items			

One Overcrowding complaint for every rides	1,244,951
Ridership	8,714,659
Overcrowding Complaints as a Percentage of Total Complaints	0.30%
Total Complaints	2,357
Overcrowding	7

On average RTA receives one overcrowding complaint for every 1,244,951 rides.

The RTA staff has verified the absence of an overcrowding problem by reviewing maximum passenger loads on trips sampled for the National Transit Database. For each route, the average of the observed maximum passenger loads was calculated. Each route was classified as either MINLOW or NONMINLOW as described in Section IV.3.7.b. The average maximum load of all routes in the MINLOW category and NONMINLOW category were averaged. Both averages are less than 12 passengers. These low averages are consistent with the absence of an overcrowding problem on MINLOW routes.

#### **Vehicle Assignment**

As stated in RTA's Service Code, newer buses have lower per-mile maintenance costs and shall therefore be assigned to higher mileage blocks. Care shall be taken to maintain compliance with Title VI (nondiscrimination) regulations. Coincidently, high mileage blocks serve minority and low-income areas.

However, to measure whether RTA vehicle assignments comply with Title VI, RTA sampled eight dates in the second half of 2021, as shown in the following table:

#### Randomly Selected Dates

Date	Day	Quarter
July 18, 2021	Sunday	3
August 19, 2021	Thursday	3
September 8, 2021	Wednesday	3
October 3, 2021	Sunday	4
October 13, 2021	Wednesday	4
October 16, 2021	Saturday	4
November 2, 2021	Tuesday	4
December 2, 2021	Thursday	4

All pull-out sheets and vehicle assignments by date and garage were extracted from HASTUS daily bus dispatch database. As described in Section IV.3.7.b, all routes were categorized as either MINLOW or NONMINLOW. As shown in the table, buses serving MINLOW routes are newer, on average, than those serving NONMINLOW routes.

#### Vehicle Assignment

Route Category	Average Age
MINLOW	6.70
NONMINLOW	11.19

For more detail, see Attachment J: GCRTA Vehicle Assignment by Route 2021.

#### **Vehicle Headway**

All routes in the minority and low-income service area comply with RTA's headway policy. All routes are reviewed and investigated further in response to customer complaints, suggestions, and comments.

Each route was classified as either MINLOW or NONMINLOW as described in Section IV.3.7.b. An average headway for each category was calculated. As indicated in the following table, MINLOW routes have shorter (i.e. better) average headways than NONMINLOW routes. This is true during peak and off-peak time periods.

#### Average Vehicle Headways

Route	Headways			
Category	Peak	Midday		
MINLOW	31.82	32.81		
NONMINLOW	37.5	45.00		

Schedules effective second half of 2021 (HASTUS Booking 2106)

For more detail, see Attachment K: GCRTA Vehicle Headway by Route 2021

#### **On-Time Performance**

RTA on-time performance metrics are outlined in the Service Code. As described in Section IV.3.7.b, all routes were categorized as either MINLOW or NONMINLOW. As shown in the table below, on-time performance on MINLOW routes averages better than NONMINLOW routes, and GCRTA as a whole.

2021 Second Half On-time Performance

oute	Percent
Category	On-time
MINLOW	81.15%
NONMINLOW	80.32%
All GCRTA	81.03%

For more detail, see Attachment L: GCRTA On-Time Performance 2021

#### **Distribution of Transit Amenities**

See Transit Amenities map file included with this report. Shelter concentration is higher in MINLOW areas than NONMINLOW areas.

#### **Service Availability**

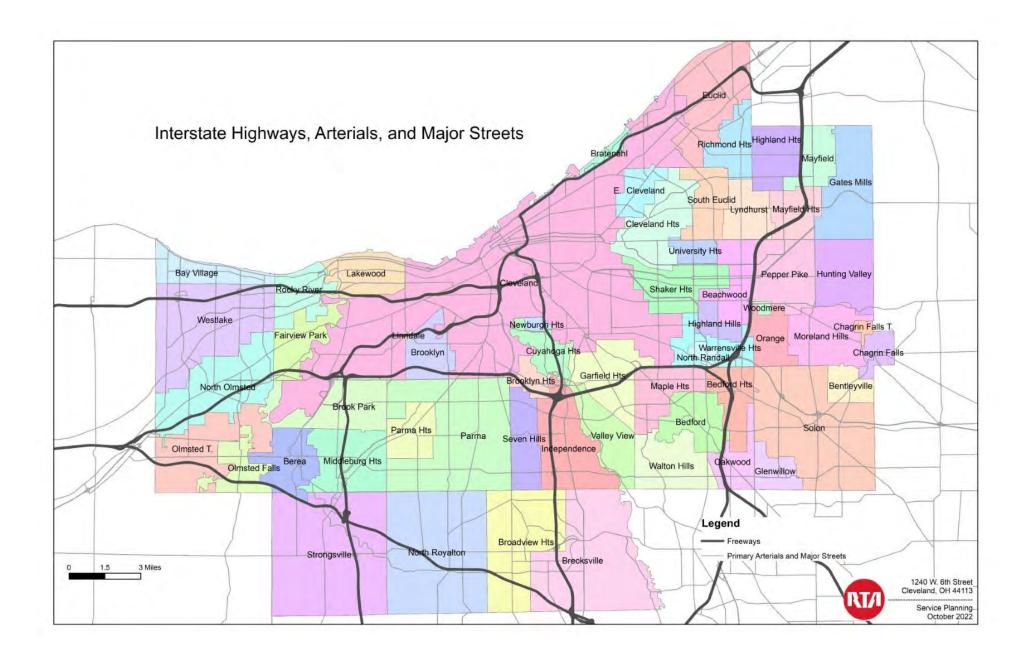
See Service Availability map. It shows a ¾ mile radius around each transit stop. As shown, an insignificant fraction of MINLOW areas are not within ¾ mile of a stop, while a significant fraction of NONMINLOW areas are more than ¾ mile from a stop.

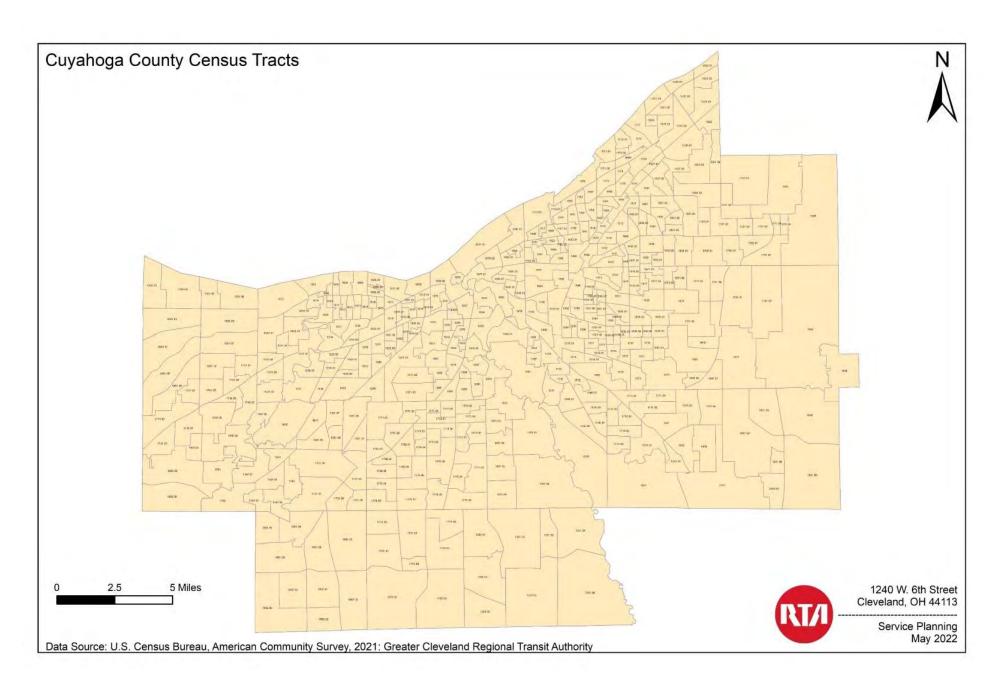
#### **Service Quality Supervisory Work Zones**

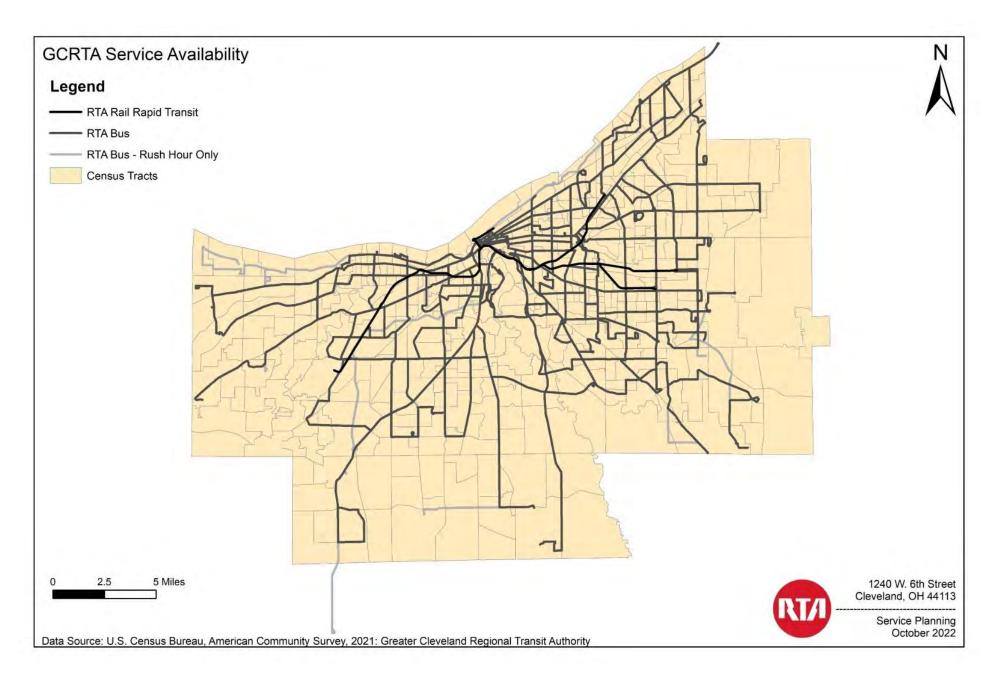
See Map of Service Quality Supervisory Work Zones. The work zones show no inequality in design of the zones.

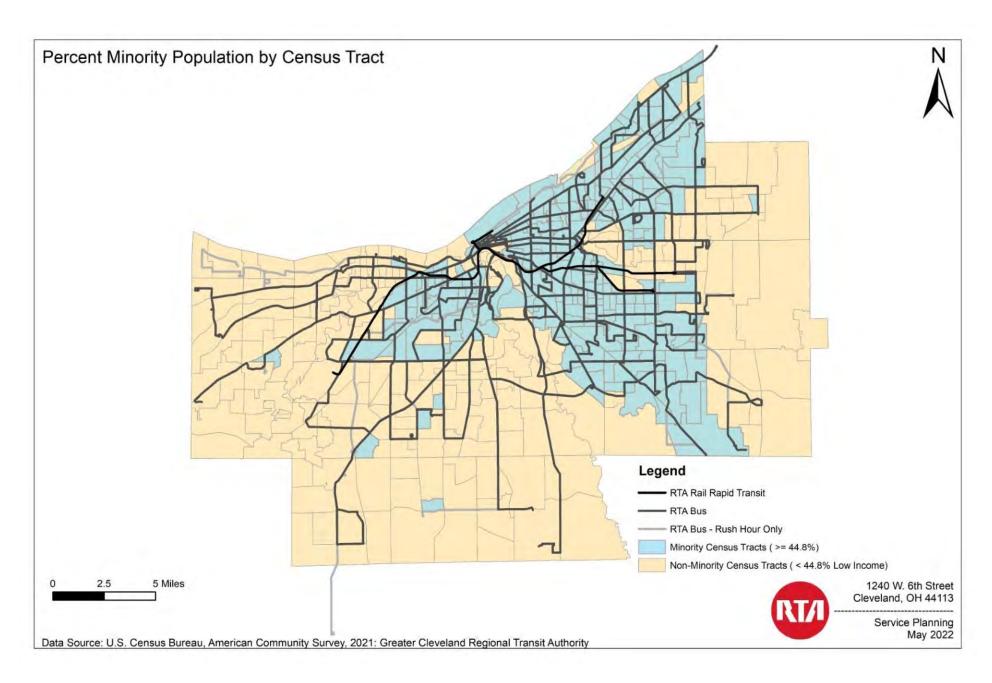
#### **Attached Transit and Service Maps**

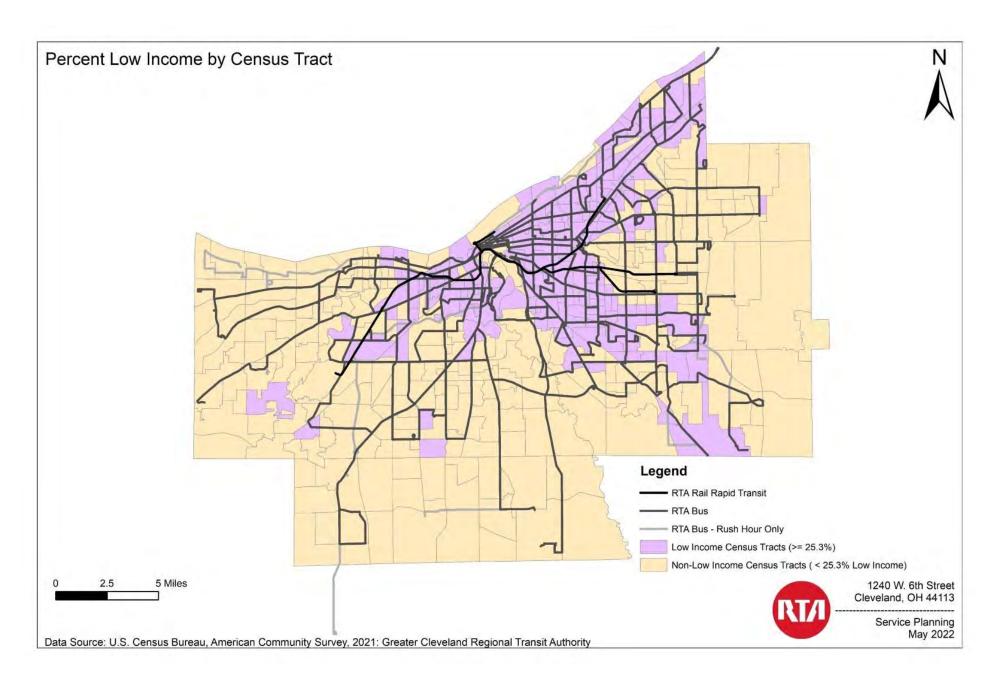
- 1. Map of Interstate Highways, Arterials, and Major Streets
- 2. Map of Cuyahoga County Census Tracts
- 3. GCRTA Levels of Service as of December 30, 2021
- 4. Map of Percent Minority Population by Census Tract
- 5. Map of Low-Income Population by Census Tract
- 6. Map of Low-Income & Below Poverty population by Census Tract
- 7. Map of Minority, Below Poverty, and Low-Income Census
- 8. Map of GCRTA Service Availability
- 9. Map of GCRTA Transit Facilities
- 10. Map of Distribution of Transit Amenities (Shelter Locations)
- 11. Map of Location of Fare Media Distribution by Census Tract
- 12. Map of Service Quality Supervisory Work Zones

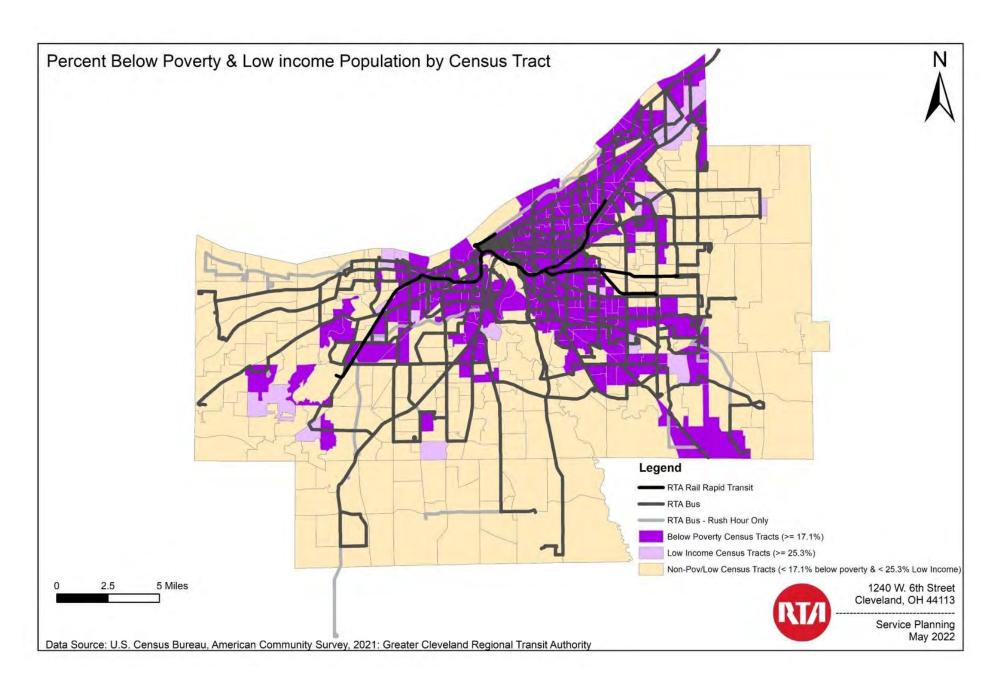


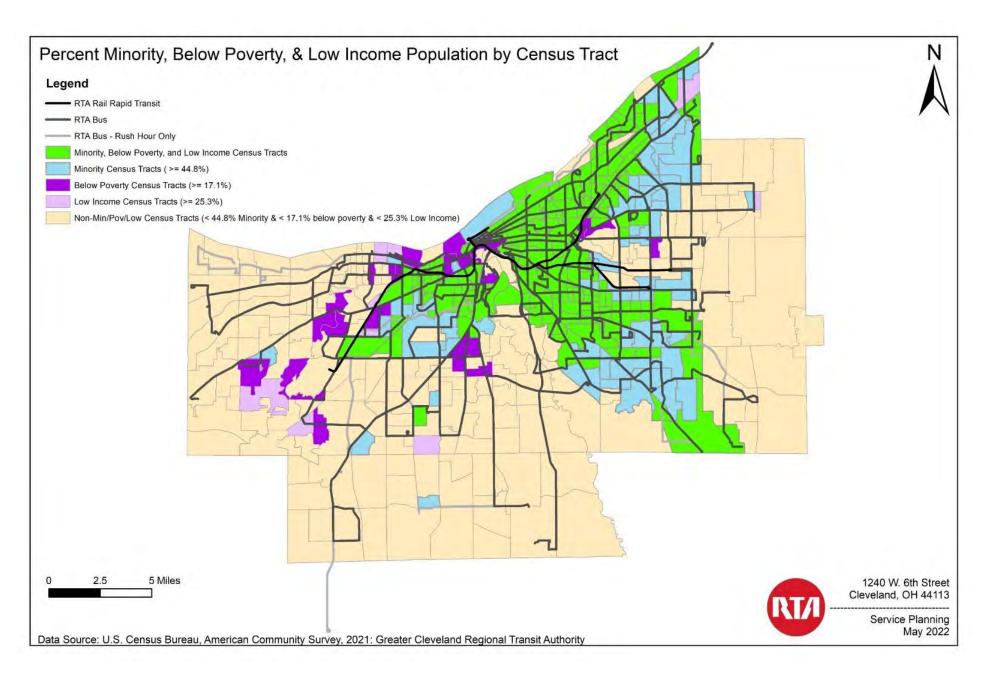


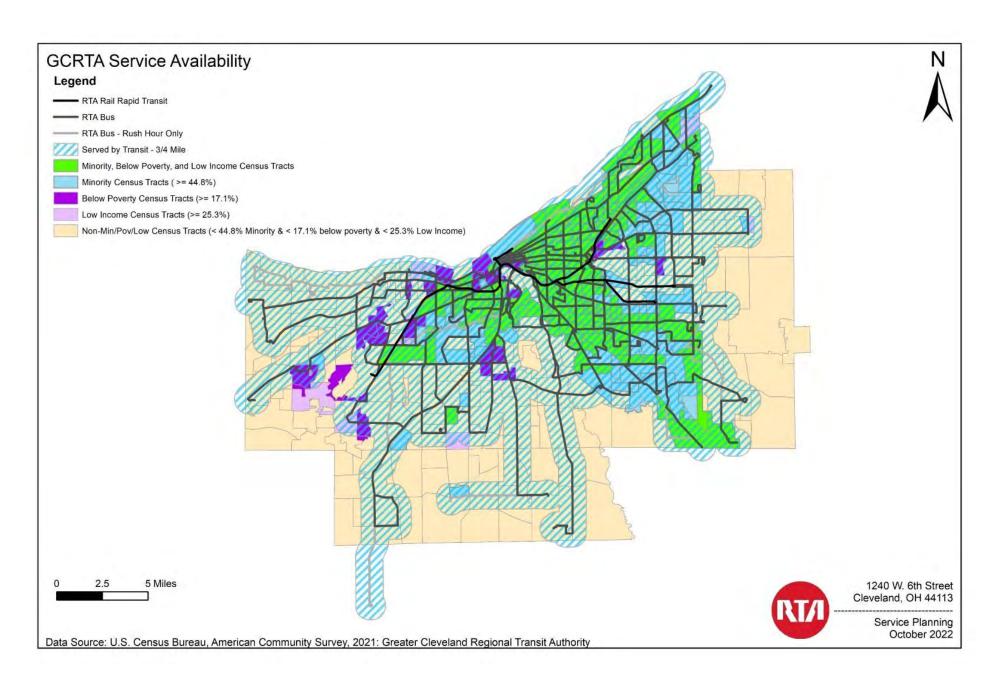


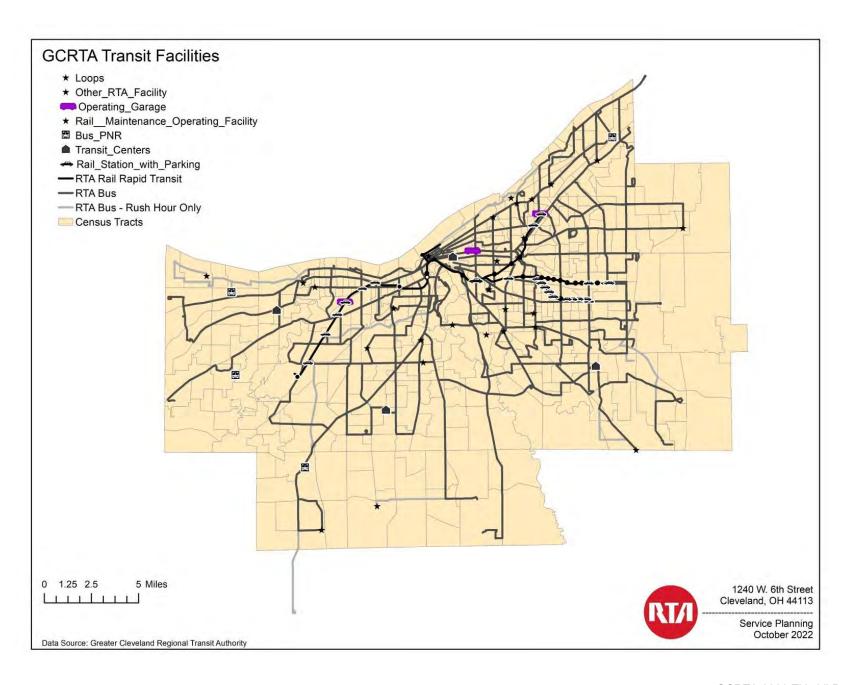


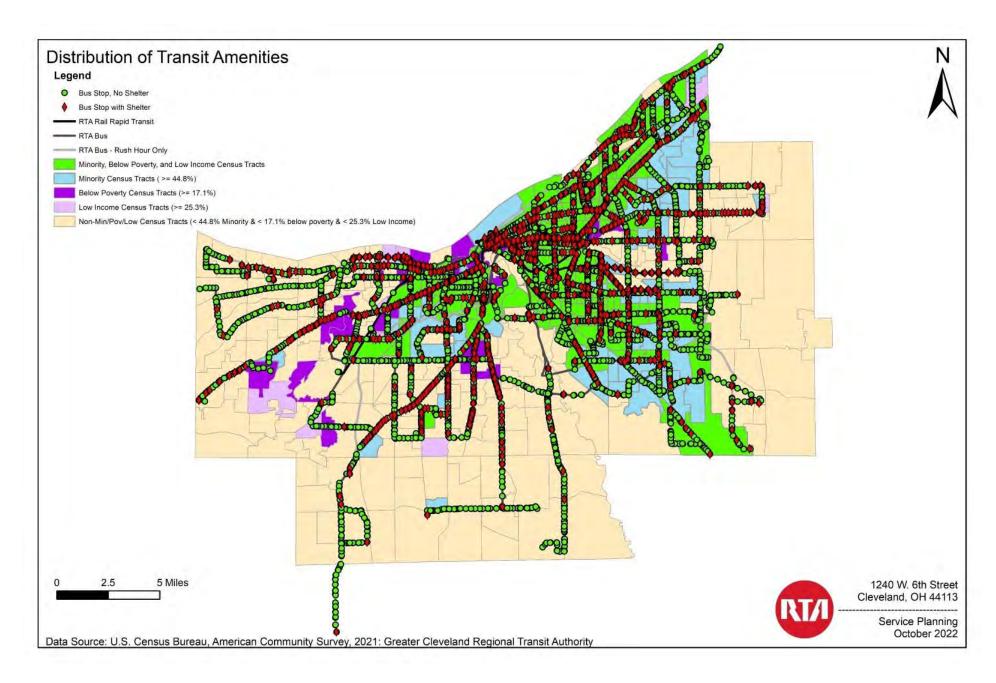


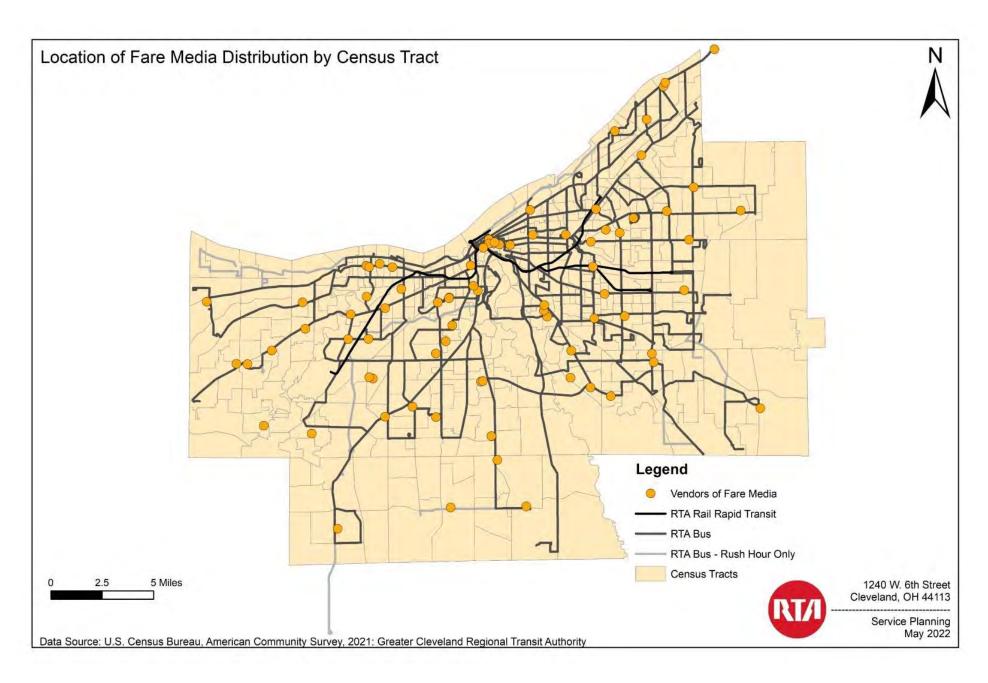


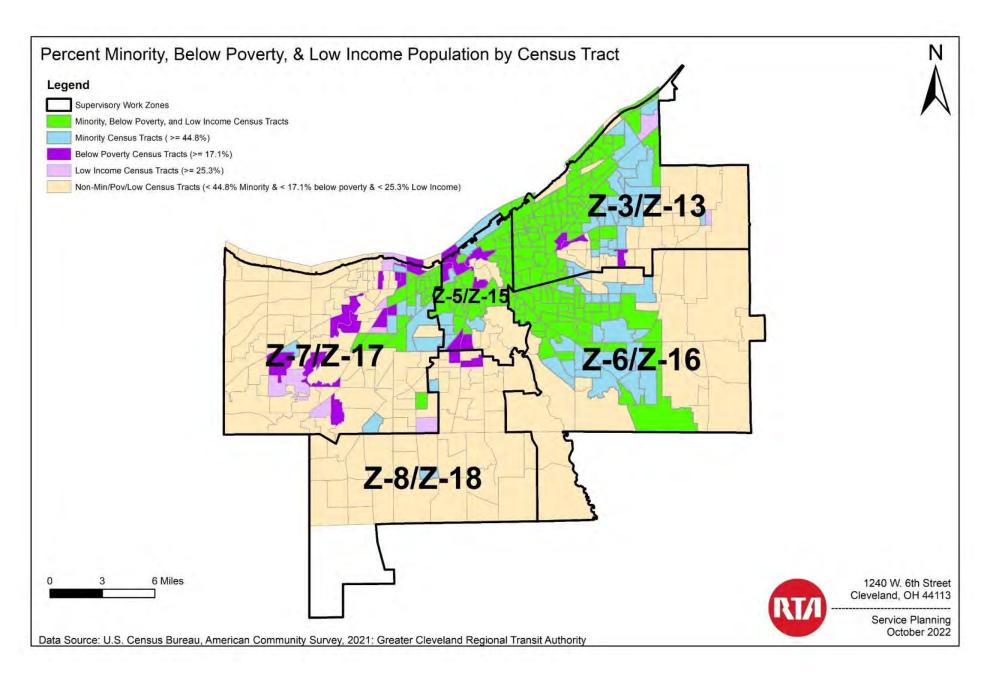












#### Chapter 6 ATTACHMENTS

#### Attachment A: Notice to the Public in English and Spanish - Title VI Signage

#### Rights Under Title VI

Greater Cleveland Regional Transit Authority (GCRTA)

GCRTA operates its programs and services without regards to race, color, and national origin in accordance with Title VI of the Civil Rights Act.

Any person who believes she or he has been aggrieved by any unlawful discriminatory practice under Title VI may file a complaint with GCRTA's Office of Equal Opportunity.

GCRTA is committed to providing equality of opportunity for employees, customers, and vendors and to complying with all appropriate Federal and State laws, rules and regulations pertaining to the treatment of minorities, women, disabled persons, and veterans in all facets of the Authority's activities. Any person who believes she or he has been discriminated against based on any unlawful discriminatory practices may file a complaint with GCRTA.



For more information on GCRTA's civil rights program or to file a complaint :

- Call (216) 356-3085
- Go to RideRTA.com/oeo/ Download the complaint form and mail it to:

GCRTA, 1240 West 6th Street Cleveland, Ohio 44113-1331 Attn: Office of Equal Opportunity

 Come to our administrative office located at

> 1240 West 6th Street, Cleveland, Ohio 44113-1331 and request a complaint form.

 If information is needed in another language call (216) 356-3085

#### Derechos bajo Título VI

Greater Cleveland Regional Transit Authority (GCRTA)

GCRTA opera sus programas y servicios sin distinción de raza, color y origen nacional de acuerdo con el Titulo VI de la Ley de Derechos Civiles.

Cualquier persona que crea que ha sido perjudicada por alguna práctica discriminatoria ilegal bajo el Titulo VI puede presentar una queja ante la Oficina de Igualdad de Oportunidades de GCRTA.

GCRTA se compromete a brindar igualdad de oportunidades a los empleados, clientes y proveedores y cumplir con todas las leyes, normas y reglamentos federales y estatales correspondientes al tratamiento de minorias, mujeres, personas discapacitadas y veteranos en todas las facetas de las actividades de la Autoridad. Cualquier persona que crea que ha sido discriminada en base a prácticas discriminatorias ilegales puede presentar una queja ante GCRTA.



Para obtener más información sobre el programa de derechos civiles de GCRTA o para presentar una queja:

- Llame al (216) 356-3085
- Página de internet a RideRTA.com/oeo y descargue el archivo de queja y envielo por correo a:

GCRTA, 1240 West 6th Street Cleveland, Ohio 44113-1302 A la atención de: Office of Equal Opportunity

 Venga a nuestra oficina administrativa. ubicada en

> 1240 West 6th Street, Cleveland, Ohio 44113-1302 y solicite un formulario de queja.

 Si se necesita información en otro idioma, llame al (216) 356-3085.

## Attachment B: NEXT GEN RTA System Redesign Public Participation Summary and Schedule

### NEXT GEN RTA System Redesign Public Participation Summary and Schedule

GCRTA utilized a multi-prong strategy to inform the community of the NEXT GEN, proposals and to solicit feedback. The multi-prong strategy is consistent with our Public Participation Plan.

GCRTA partnered with Jarrett Walker & Associates to engage with our customers to what they value and prioritize in terms of transit service. From this first engagement, we learned that customers prioritized rides for employment, education, and health care, with emphasis on:

Providing more frequent service all day on weekdays
Providing more frequent service on Saturdays and Sundays
Providing more direct transportation, less transfers on trips between city and suburbs
Keeping all areas accessible by transit (maintain "coverage")

In the next engagement of the public, we presented service proposals for comment.

In response to public comments, before implementing the NEXT GEN RTA System Redesign, the following changes were made specifically to routes 15, 48A and 50:

#### Changes in the Cleveland Ward 1 neighborhood served by Route 15

Original plan: Move the six daily #15 bus trips that miss the Lee-Harvard shopping center (these trips were sometimes informally called #15A or "#15 via Walden") to the main #15 route so that all trips serve the Lee-Harvard shopping center.

Revised plan: Adjust the six daily #15 trips as stated above, but also improve the frequency of #15 service to/from the Cuyahoga Community College Eastern Campus, and improve Saturday and Sunday service frequency on the Lee Road route (#40) that crosses Walden.

#### Changes in the neighborhood formerly served by Route 48A and now served by Route 50

Original plan: Discontinue the 48A branch. Serve stops on that branch with a route (54) that, unlike 48A, does not serve University Circle, a major center for jobs, education, and health care.

Revised plan: Discontinue #48A branch. Serve stops on that branch with a route (50) that, **like** 48A, does serve University Circle, a major center for jobs, education, and health care.

Also, following implementation of NEXT GEN in June 2021, questions were raised for four bus routes in three Wards in the City of Cleveland. See routes and actions below:

<b>Bus Number</b>	Ward	Community Meeting	Action/Outcome
15, 15A 48A, 50	Ward 1	Meeting held on July 1, 2021, at the Harvard Community Center. Meeting was organized by the Ward 1 Councilman. Approximately 12 people attended.	GCRTA considered the comments received. Then GCRTA confirmed the routes as implemented in NEXT GEN provided transit access consistent with what the community wanted: employment, education, and health care with increased frequency. GCRTA staff shared this analysis with our Board. GCRTA staff later returned to present the analysis to area residents (see meeting below).
		Meeting held April 12, 2022, at Canaan Baptist Church, with City Council member and community leaders.	GCRTA presented the analysis (see Attachment 3) to the community.
38	Wards 9 & 10	Met with City Council members, community leaders, and community on August 18, 2021. The meeting was held in the community at Patrick Henry Elementary/Middle School.	After review, GCRTA confirmed access was impacted. As a result, GCRTA created a new route (#35) based on data to support the revision. Feedback on this resolution was positive.

GCRTA conducted 58 meetings/opportunities for public engagement, 12 surveys, and 138 social media posts for the NextGen system redesign/service change (detailed below).

2019 Meetings:

Facility Name	Facility Address	Date	Time	Meeting Purpose
Cleveland Public Library, Main Auditorium	525 Superior Ave., Cleveland, OH 44114	Monday, May 6	11:00 a.m., 5:30 p.m.	System Redesign/ Fare Equity
Cedar Extension Hi-Rise (CMHA)	2320 E. 30th St., Cleveland, OH 44115	Tuesday, May 7	10:00 a.m.	System Redesign/ Fare Equity
Murtis Taylor Multi- Services Center	13422 Kinsman Rd., Cleveland, OH 44120	Tuesday, May 7	3:00 p.m., 5:30 p.m.	System Redesign/ Fare Equity
Gunning Rec Center	16700 Puritas Ave., Cleveland, OH 44135	Weds., May 8	4:00 p.m., 6:00 p.m.	System Redesign/ Fare Equity
Maple Heights Library	5225 Library Ln., Maple Hts., OH 44137	Thursday, May 9	5:30 p.m.	System Redesign/ Fare Equity
Lakeview Towers (CMHA)	2700 Washington Ave., Cleveland, OH 44113	Monday, May 13	10:00 a.m.	System Redesign/ Fare Equity
Collinwood Rec Center	16300 Lakeshore Blvd., Cleveland, OH 44110	Monday, May 13	5:30 p.m.	System Redesign/ Fare Equity
Cleveland Public Library, South Branch	3096 Scranton Rd., Cleveland, OH 44113	Tuesday, May 14	10:00 a.m.	System Redesign/ Fare Equity
Cleveland Heights Community Center	1 Monticello Blvd., Cleveland Hts., OH 44118	Tuesday, May 14	5:30 p.m.	System Redesign/ Fare Equity
La Sagrada Familia	7719 Detroit Ave., Cleveland, OH 44102	Weds., May 15	5:30 p.m.	System Redesign/ Fare Equity
Bellaire Gardens (CMHA)	12555 Bellaire Rd., Cleveland, OH 44135	Monday, May 20	10:00 a.m.	System Redesign/ Fare Equity
Parma Library	6996 Powers Blvd., Parma, OH 44129	Monday, May 20	5:30 p.m.	System Redesign/ Fare Equity

	Public Partici	pation Schedule		
Rocky River Don Umerely Civic Center, Memorial Hall	21012 Hilliard Blvd., Rocky River, OH 44116	Weds., May 22	5:30 p.m.	System Redesign/ Fare Equity
Independence Library	6361 Selig Dr., Independence, OH 44131	Tuesday, May 28	5:30 p.m.	System Redesign/ Fare Equity
Cleveland Public Library, Main, Learning Commons	525 Superior Ave., Cleveland, OH 44114	Tuesday, Sept. 24	11:00 a.m.	System Redesign/ Fare Equity
Cleveland State University, BH134	2121 Euclid Ave., Cleveland, OH 44115	Tuesday, Sept. 24	5:30 p.m.	System Redesign/ Fare Equity
RTA Main Office Board Room	1240 W. 6th St., Cleveland, OH 44113	Weds., Sept. 25	10:00 a.m., 3:00 p.m.	System Redesign/ Fare Equity
Independence Library	6361 Selig Dr., Independence, OH 44131	Thursday, Sept. 26	5:30 p.m.	System Redesign/ Fare Equity
Cedar Extension Hi-Rise (CMHA)	2320 E. 30th St., Cleveland, OH 44115	Monday, Sept. 30	10:00 a.m.	System Redesign/ Fare Equity
Parma Library	6996 Powers Blvd., Parma, OH 44129	Monday, Sept. 30	5:30 p.m.	System Redesign/ Fare Equity
Cuyahoga Community College- Eastern Campus	4250 Richmond Rd., Highland Hills, OH 44122	Tuesday, Oct. 1	11:30 a.m., 2:00 p.m.	System Redesign/ Fare Equity
Beachwood Library	25501 Shaker Blvd., Beachwood, OH 44122	Weds., Oct. 2	5:30 p.m.	System Redesign/ Fare Equity
Windermere Rapid Station	14232 Euclid Ave., East Cleveland, OH 44112	Thursday, Oct. 3	10:00 a.m.	System Redesign/ Fare Equity
Cuyahoga Community College- Western Campus	11000 W. Pleasant Valley Rd., Parma, OH 44130	Thursday, Oct.r 3	3:00 p.m., 5:30 p.m.	System Redesign/ Fare Equity
Tower City Rapid Station	50 Public Square, Cleveland, OH 44113	Monday, Oct. 7	2:00 p.m.	System Redesign/ Fare Equity
Maple Heights Library	5225 Library Ln., Maple Hts., OH 44137	Monday, Oct. 7	6:00 p.m.	System Redesign/ Fare Equity

	Public Partici	pation Schedule		
Collinwood Rec Center	16300 Lakeshore Blvd., Cleveland, OH 44110	Tuesday, Oct. 8	5:00 p.m.	System Redesign/ Fare Equity
Gunning Rec Center	16700 Puritas Ave., Cleveland, OH 44135	Weds., Oct. 9	5:30 p.m.	System Redesign/ Fare Equity
Michael J. Zone Rec Center	6301 Lorain Ave., Cleveland, OH 44102	Saturday, Oct. 12	10:30 a.m.	System Redesign/ Fare Equity
Southgate Transit Center	5491 Warrensville Center Rd., Maple Hts., OH 44137	Weds., Oct. 16	10:00 a.m.	System Redesign/ Fare Equity
Rocky River Don Umerely Civic Center, Memorial Hall	21012 Hilliard Blvd., Rocky River, OH 44116	Weds., Oct. 16	5:30 p.m.	System Redesign/ Fare Equity
Cleveland Heights Community Center	1 Monticello Bivd., Cleveland Hts., OH 44118	Monday, Oct. 21	5:30 p.m.	System Redesign/ Fare Equity
Cleveland Public Library- South Brooklyn Branch	4303 Pearl Rd., Cleveland, OH 44109	Tuesday, Oct. 22	5:00 p.m.	System Redesign/ Fare Equity
Lakewood Library- Madison Branch	13229 Madison Ave., Lakewood, OH 44107	Weds., Oct. 23	5:30 p.m.	System Redesign/ Fare Equity
Alpha Education Center	2820 E. 116th St., Cleveland, OH 44120	Thursday, Oct. 24	5:30 p.m.	System Redesign/ Fare Equity
Paratransit District		Monday, Oct. 28	3:00 p.m.	System Redesign/ Fare Equity
Hayden District		Monday, Oct. 28	5:00 p.m.	System Redesign/ Fare Equity
Rail District		Tuesday, Oct. 29	10:30 a.m.	System Redesign/ Fare Equity
Triskett District		Tuesday, Oct. 29	5:00 p.m.	System Redesign/ Fare Equity
CBM District		Weds., Oct. 30	11:30 a.m.	System Redesign/ Fare Equity

#### 2020 Meetings:

Facility Name	Date	Time	Meeting Purpose
Cuyahoga County Suburban Mayors and Managers Association	9/24/2020		NEXT GEN RTA
Cleveland City Council Transportation Committee	9/30/2020		NEXT GEN RTA
RTA Community Advisory Committee	10/8/2020		NEXT GEN RTA
Cleveland Ward 15 Councilman Matt Zone	10/21/2020		NEXT GEN RTA
Virtual Community Engagement- Facebook Live (Northeast Zone)	10/26/2020	11:30 a.m.	NEXT GEN RTA
Mayor of Brooklyn, K. Gallagher	10/27/2020		NEXT GEN RTA
Cleveland Hts. Transportation Committee	10/28/2020		NEXT GEN RTA
Virtual Community Engagement- Facebook Live (Northwest Zone)	10/29/2020	5:00 p.m.	NEXT GEN RTA
Shaker Heights Mayor & Planning Director	11/3/2020		NEXT GEN RTA
Downtown Cleveland Alliance	11/5/2020		NEXT GEN RTA
Virtual Community Engagement- Facebook Live (Downtown Zone)	11/5/2020	11:30 a.m.	NEXT GEN RTA
Virtual Community Engagement- Facebook Live (Southeast Zone)	11/8/2020	4:00 p.m.	NEXT GEN RTA
Virtual Community Engagement- Facebook Live (Southwest Zone)	11/10/2020	11:30 a.m.	NEXT GEN RTA
Fairview Park City Staff	11/12/2020		NEXT GEN RTA
Cleveland City Planning Staff	11/12/2020		NEXT GEN RTA
Clevelanders for Public Transit	11/16/2020		NEXT GEN RTA
University Heights Mayor and Staff	11/16/2020		NEXT GEN RTA
Cleveland Councilman Hairston and Polensek and staff	11/24/2020		NEXT GEN RTA

#### **Attachment C: The Title VI Board Presentation**













# Title VI Program Update

## Operational Planning & Infrastructure Committee

January 10, 2023

## **Presentation Outline**

- What is Title VI?
- What are the provisions of Title VI?
- What does this mean to GCRTA?
- Who is responsible for Title VI?
- What are the requirements for Title VI?

RTA

# Title VI Civil Rights Act of 1964

"No person in the United States shall, on the grounds of race, color or national origin, be excluded from participation in, be denied the benefits of, or be subjected to discrimination under any program or activity receiving Federal Financial Assistance..."



## Title VI Provisions

- As a federal grant recipient, GCRTA must comply with the FTA Circular 4702.1B and prepare a Title VI Program Update every three years.
- The Title VI Update must be presented and approved by the Board of Trustees.
- Failure to adopt the resolution may result in a finding by FTA which could impact and delay the approval of Federal Grants.



## What does this mean to GCRTA?

- Our Vision is to service all customers regardless of their protected class
- Benefits and services are available and equitably distributed
- Level and quality of transit services are sufficient to provide equal access



# What does this mean to GCRTA?

- Ensure customers have opportunities to participate in transit planning and decisionmaking process
- Decisions on the location of transit services and facilities are made consistent with the requirements of Title VI
- Corrective action is taken, when necessary to prevent discriminatory treatment



# How can GCRTA comply with Title VI Regulations?

Comply with the FTA Circular 4702.1B

- Prepare a Title VI Program Update every three years
- Present Program Update to Board for approval
- Submit to Federal Transit Administration (FTA)



# Who is Responsible?

- Board of Trustees
- General Manager/Chief Executive
   Officer (CEO)/Chief Civil Rights Officer
- Management and all employees



# Who Implements Title VI?

## Title VI Team

- Office of Equal Opportunity, ADA & DEI
- Marketing & Communications
- Programming & Planning
- Service Management



# What are the Requirements?

## Title VI Requirements consist of:

- General requirements
- Transit provider requirements



## Title VI General Requirements

## Title VI Notice to the Public in English and Spanish

#### Rights Under Title VI

Greater Cleveland Regional Transit Authority (GCRTA)

GCRTA operates its programs and services without regards to race, color, and national origin in accordance with Title VI of the Civil Rights Act. Any person who believes she or he has been aggrieved by any unlawful discriminatory practice under Title VI may file a complaint with GCRTA's Office of Equal Opportunity.

GCRTA is committed to providing equality of opportunity for employees, customers, and vendors and to complying with all appropriate Federal and State laws, rules and regulations pertaining to the treatment of minorities, women, disabled persons, and veterans in all facets of the Authority's activities. Any person who believes she or he has been discriminated against based on any unlawful discriminatory practices may file a complaint with GCRTA.

For more information on GCRTA's civil rights program or to file a complaint:

- Call (216) 356-3085
- Go to RideRTA.com/oeo/ Download the complaint form and mail it to:

GCRTA, 1240 West 6th Street Cleveland, Ohio 44113-1331 Attn: Office of Equal Opportunity

 Come to our administrative office located at

> 1240 West 6th Street, Cleveland, Ohio 44113-1331 and request a complaint form.

 If information is needed in another language call (216) 356-3085

#### Derechos bajo Título VI Greater Cleveland Regional Transit Authority (GCRTA)

GCRTA opera sus programas y servicios sin distinción de raza, color y origen nacional de acuerdo con el Titulo VI de la Ley de Derechos Civiles.

Cualquier persona que crea que ha sido perjudicada por alguna práctica discriminatoria ilegal bajo el Titulo VI puede presentar una queja ante la Oficina de Igualdad de Oportunidades de GCRTA. GCRTA se compromete a brindar igualdad de oportunidades a los empleados, cientas y proveedores y cumplir con todas las leyes, normas y reglamentos federales y estatales correspondientes al tratamiento de minorias, mujeres, personas discapacitadas y veteranos en todas las facetas de las actividades de la Autoridad. Cualquier persona que crea que ha sido discriminada en base a prácticas discriminatorias ilegales puede presentar una queja ante GCRTA. Para obtener más información sobre el programa de derechos civiles de GCRTA o para presentar una queja:

- Llame al (216) 356-3085
- Página de internet a RideRTA.com/oeo y descargue el archivo de queja y envielo por correo a:

GCRTA, 1240 West 6th Street Cleveland, Ohio 44113-1302 A la atención de: Office of Equal Opportunity

 Venga a nuestra oficina administrativa ubicada en

> 1240 West 6th Street, Cleveland, Ohio 44113-1302 y solicite un formulario de queja.

 Si se necesita información en otro idioma, llame al (216) 356-3085.



# What happens when a complaint is filed with the OEO?





# Title VI General Requirements

- Community Advisory Committee (CAC)
- Language Assistance Plan
- Public Participation Plan



## Transit Provider Requirements

- Analyze proposals to increase/decrease total service miles by 10 percent or more
- Analyze all proposals to change fares
- Monitor/assess service every three years
- Include the assessment results in the next Title VI Program Update to FTA.

RTA

# Transit Provider Requirements

- GCRTA service monitoring/assessment report complies with and follows the organization of FTA Circular 4702.1B.
- Comparisons are made to ensure that service levels on Minority/Low-Income ("MINLOW") routes are approximately the same as, or better than, on other ("NONMINLOW") routes



# Example: Vehicle Assignment

- An average vehicle age for each category was calculated.
- Eight dates selected randomly from the period analyzed (2<sup>nd</sup> half of 2021).
- As indicated in the following table, vehicles assigned to MINLOW routes are newer, on average, than NONMINLOW routes.



# TITLE VI

## CHAPTER IV:

- E. Monitoring Procedures
- 1) Level of Sevice Methodology:
- B. Vehicle Assignment

ROUTE CATEGORY	AVERAGE AGE
MINLOW	6.70
NONMINLOW	11.19



# Example: Vehicle Headway

- An average headway for each category was calculated.
- As indicated in the following table, MINLOW routes have shorter (i.e. better) average headways than NONMINLOW routes.



## TITLE VI

## CHAPTER IV:

- E. Monitoring Procedures
- 1) Level of Service Methodology
- C. Vehicle Headway

### AVERAGE HEADWAY COMPARISONS

Route	Headways		
Category	Peak	Midday	
MINLOW	31.82	32.81	
NONMINLOW	37.50	45.00	



## Recommendation

The Title VI Program Update will be forwarded to the Board of Trustees for approval at the next January 31, 2023 meeting.

RTA

## Questions



#### Attachment D: GCRTA Board Resolution 2023-XXXX

#### **Attachment E: Staff Summary & Comments**

#### **Attachment F: Board Meeting Minutes**

# Attachment G: GCRTA Services Code (December 2018)

#### CODIFIED RULES AND REGULATIONS

#### OF THE

#### GREATER CLEVELAND REGIONAL TRANSIT AUTHORITY

#### PART TEN - SERVICES CODE

TITLE TWO - Service Policy

Chap. 1010. General Provisions and Definitions.

Chap. 1011. Route Network Design.

Chap. 1012. Service Management.

Chap. 1013. Service Standards.

Chap. 1014. Service Policies.

Chap. 1024. Service Development/Approval/Implementation Process. (Repealed)

## CHAPTER 1010 General Provisions and Definitions

1010.01 Purpose.

1010.02 Definitions.

#### PURPOSE.

The purposes of this service policy are:

- (a) To establish guidance for public transit service operation including network design, implementation, and monitoring; and
- (b) To ensure resources are utilized efficiently and produce the greatest value for the service area.

(Res. 2017-58. Passed 7-18-17.)

#### DEFINITIONS.

As used in this service policy:

- (a) "Adverse effect." A major geographical or time-based change in service which may include, but is not limited to, span of service changes, frequency changes, route segment extension or elimination, route alignment changes, increase or decrease in headways, or route creation or elimination.
- (b) "Block." Daily operation assignment of a bus.
- (c) "Community meeting." A publicized meeting, accessible via public transit, open to the public, and held within an Americans with Disabilities Act accessible meeting room for the purpose of gathering comments on a transit-related proposal. The requirements of Chapter 214, Public Hearing Process, do not apply.
- (d) "Facility." Any Authority-owned building.
- (e) "Fare change." Increase or decrease in the price of service.
- (f) "Fixed route." A transit route that is scheduled to operate over a specific alignment.
- (g) "Headway." Time interval between vehicles moving along the same road or track in the same direction.
- (h) "Major service change." Service change that increases or decreases total vehicle-miles of service by ten percent or more.
- (i) "Maximum load point." The location along a transit line where the greatest vehicle loads occur.
- (j) "Rush hours." The weekday hours from 6:00 to 9:00 a.m. and 3:00 to 6:00 p.m.

2018 Replacement

(a) "Public hearing." A community meeting that meets all requirements of Chapter 214, Public Hearing Process.

- (b) "Route deviation." A scheduled exception to the normal fixed route of a bus line in order to serve a specific activity center.
- (c) "Span of service." Number of hours and days when service operates. (Res. 2017-58. Passed 7-18-17.)

#### CHAPTER 1011 Route Network Design

1011.01 Objectives.

1011.02 Bus Stop Policy.

#### OBJECTIVES.

The objectives of the Authority's route network design are:

- (a) To maximize bus/rail interface opportunities;
- (b) To minimize route duplication;
- (c) Two-way service on a street is desirable;
- (d) Service should utilize the most direct routing possible:
  - (1) Deviations should not be considered unless there is a compelling reason such as a major activity generator.
    - A. Benefits of such deviations must outweigh disadvantages to passengers.
    - B. Factors to be considered include percentage of passengers benefitting from the deviation, the amount of time to make the deviation, and the additional costs.
  - (2) It is not appropriate to deviate into private development sites, except at a route terminus;
- (e) Route length should be limited by the ability to keep service operating on schedule; and
- (f) To the extent possible, schedules will be coordinated to facilitate transfers. (Res. 2017-58. Passed 7-18-17.)

#### BUS STOP POLICY.

- (a) Safety of customers and vehicles is the highest priority for bus stop placement, including relocating an existing bus stop or establishing a new bus stop.
- (b) Topography, vehicular traffic, land use, pedestrian activity, and street conditions will be considered in the placement of bus stops.
- (c) Bus stop spacing will seek a balance between customer preferences for a reasonably fast trip on the bus and a reasonably short walk to/from a bus stop.
- (d) Bus stop establishment, relocation, and removal will be at the discretion of the Authority for the betterment of its customers.

(a)	Bus stops are to be located close to signalized intersections and crosswalks when possible.				
	(b) The CEO, General Manager/Secretary-Treasurer shall implement and publicize specific standards and guidelines for bus stops to implement this policy. (Res. 2017-58. Passed 7-18-17.)				
	2018 Replacement				

#### CHAPTER 1012 Service Management

1012.01 Monitoring of service utilization and productivity.1012.02 Service Management Plan.

1012.03 Public involvement requirements for service changes.

#### MONITORING OF SERVICE UTILIZATION AND PRODUCTIVITY.

- (a) The CEO, General Manager/Secretary-Treasurer will monitor the utilization (ridership), productivity (boardings per bus/train hour), and overall network performance of bus and rail services at least annually.
- (b) To provide fair comparisons of bus route performance, bus routes are compared with other routes in the same category of service:
  - (1) Radial routes that travel to and from downtown (excluding Park-N-Ride);
  - (2) Crosstown routes that run entirely outside of downtown;
  - (3) Park-N-Ride routes that operate on freeways between downtown and Park-N-Ride lots;
  - (4) Trolley routes that operate a local service traveling entirely within a small, dense area.
    (Res. 2017-58. Passed 7-18-17.)

#### SERVICE MANAGEMENT PLAN.

- (a) An annual Service Management Plan ("Plan") will be submitted to the Board.
  - (1) The Plan will describe changes to fixed-route transit service that the Authority plans to implement within the next fiscal year.
  - (2) The Plan will contain, at minimum, the following sections:
    - A. Current Plans for service;
    - B. Bus Route Performance Summary by Route Category;
    - C. Bus Routes in the Bottom Quartile of Their Route Category.
- (b) Routes that perform in the bottom quartile of their route category will be analyzed for the following potential actions:
  - (1) Schedule adjustments;
  - (2) Service span adjustments:

- (3) Alignment changes;
- (4) Route discontinuance or consolidation with another route;
- (5) Seeking outside funding opportunities. (Res. 2017-58. Passed 7-18-17.)

#### PUBLIC INVOLVEMENT REQUIREMENTS FOR SERVICE CHANGES.

- (a) A public hearing shall be conducted when the Authority is considering a service frequency reduction if the frequency being considered is less than the policy standard in Section 1013.02, Vehicle Headway for Each Mode.
- (b) When considering a permanent removal of all rail service during any time period from a rail station, the following requirements apply:
  - (1) A public hearing shall be conducted if the time period is longer than two hours.
  - (2) Either a public hearing or a community meeting shall be conducted if the time period is longer than one hour.
- (c) When considering a permanent removal of all fixed-route transit service during any time period from a road segment, the following requirements apply:
  - (1) A public hearing shall be conducted if the time period is longer than two hours and the road segment is longer than one mile.
  - (2) Either a public hearing or a community meeting shall be conducted if the time period is longer than one hour and the road segment is longer than one-half mile.
- (d) Public involvement is not required for construction-related service changes, or for changes to special event or seasonal services, non-fixed route services, and subsidized services.
- (e) Any service can be discontinued or changed within thirteen months of implementation without public involvement.
- (f) The Authority recognizes that a series of small service reductions, each not requiring a public hearing, can have the effect of a single large service reduction that requires a public hearing. Therefore, to determine whether a public hearing is required, the contemplated change on a street segment or at a rail station shall be combined with all other changes made on that street segment or at that rail station since the more recent of two dates:

- (1) The date one year before the effective date of the contemplated change; or
- (2) The date of the last public-hearing-supported change.
- (g) A public hearing will be conducted in accordance with Chapter 214 for changes to service standards and/or policies not addressed above. (Res. 2017-58. Passed 7-18-17.)

#### CHAPTER 1013 Service Standards

1013.01 Vehicle load for each mode. 1013.03 On-time performance.

1013.02 Vehicle headway for each 1013.04 Service availability for each

mode. mode.

#### VEHICLE LOAD FOR EACH MODE.

(a) Adherence to the maximum load standards in the table below shall be monitored as follows:

- (1) Passengers are counted at the point on the route where most trips carry the highest load.
- (2) Passenger loads are averaged for thirty-minute intervals during rush hours and sixty-minute intervals during other time periods.
- (3) If one trip has an unusually high load, it shall be excluded from the average.

MAXIMUM LOAD STANDARDS Number of Passengers			
SERVICE TYPE	RUSH HOURS	NON-RUSH HOURS	
Park-N-Ride	54-63	49-57	
Regular Bus (approx. 40-ft.)	54	44	
Trolley (approx 30-35 ft.)	36	36	
Heavy Rail (per car)	142	117	
Light Rail (per car)	132	108	
Articulated bus (approx 60 ft.)	80	65	

(Res. 2017-58. Passed 7-18-17.)

#### VEHICLE HEADWAY FOR EACH MODE.

Service frequency is based on ridership, but, during each time period that a route operates, the minimum number of trips per hour per direction will be as follows:

<u>5 a.m 10 p.m.</u>	$\underline{\text{Other}}$
<u>Times</u> Rail * 2	1
Bus * 1	1

\* = Does not apply to minor branches and special services

To maintain service coverage with limited resources, the Authority may make an exception to the minimums shown above. The Authority will conduct a public hearing before initiating such an exception.

(Res. 2017-58. Passed 7-18-17.)

#### ON-TIME PERFORMANCE.

- (a) The following standard applies to all modes:
  - (1) A trip is deemed "late" if it arrives or departs more than five minutes after the scheduled time.
  - (2) A trip is deemed "early" if it departs before the scheduled time.
  - (3) A trip is deemed "on-time" if it is neither "late" nor "early" as defined above.
- (b) The long-term goal is 100 percent "on time"; the near-term goal is eighty percent on-time. (Res. 2017-58. Passed 7-18-17.)

#### SERVICE AVAILABILITY FOR EACH MODE.

- (a) Transit service availability is critical for providing access to jobs, education, medical care and other activities and opportunities necessary for quality of life.
- (b) ADA-certified residents who live within 3/4 mile of bus or rapid transit service can use complementary Paratransit service to access all other areas served by regular transit routes.
- (c) Ideally, 365-day bus or rapid transit service should be located near every Cuyahoga County resident. Rapid transit service includes rail and bus rapid transit service.
- (d) Resource limitations and low-density settlement patterns currently preclude realization of the ideal.
- (e) The Authority will provide 365-day public transit service within 3/4 miles of at least 60 percent of Cuyahoga County residents. Public transit service is any transit service open to the general public, including bus, rail, and bus rapid transit service. (Res. 2017-58. Passed 7-18-17; Res. 2018-31. Passed 3-27-18; Res. 2018-72. Passed 7-24-18.)

#### CHAPTER 1014 Service Policies

Transit amenities. Vehicle assignment. Disparate impact. Disproportionate burden. Facilities.

#### TRANSIT AMENITIES.

- (a) The Authority seeks to provide seating and shelter at bus stops and rail stations if sufficient space is available and fifty or more daily riders are expected to use the shelter. The Authority considers a canopy to be one form of passenger shelter. The Authority installs and services waste receptacles only on Authority property. Each municipality decides whether to install and service waste receptacles in the public right-of-way.
- (b) On Rail/BRT, printed and/or digital service information is attached to walls and shelters if they exist; digital displays are provided at busier stations. On bus routes, printed and/or digital service information is provided at transit centers and Park-N-Ride lots.
- (c) Elevators will be installed and maintained to the extent required by the Americans with Disabilities Act. Existing escalators will remain in service unless they become cost-prohibitive to maintain. (Res. 2017-58. Passed 7-18-17.)

#### VEHICLE ASSIGNMENT.

- (a) Euclid Corridor vehicles are specially designed for use on the HealthLine with its combination of left-side and right-side stations. These buses may not be utilized on any other route.
- (b) Standard articulated buses must be assigned to routes whose schedules have been built for high-capacity buses.
- (c) Over-the-road buses have narrow aisles, lack rear doors and are not well suited to regular transit routes where passengers board and alight at the same stop. These vehicles shall be assigned exclusively to Park-N-Ride routes.

- (d) Trolleys may be assigned only to the designated trolley services. These vehicles carry the "Trolley" brand and will create passenger confusion if utilized on other services.
- (e) Standard transit buses shall be assigned to all other routes based on block mileage. Newer buses have lower per-mile maintenance costs and shall therefore be assigned to higher mileage blocks. Care shall be taken to maintain compliance with Title VI (nondiscrimination) regulations.

(Res. 2017-58. Passed 7-18-17.)

#### DISPARATE IMPACT.

- (a) When considering a fare change and/or major service change, the Authority will conduct a fare and/or service equity analysis. If the fare and/or service equity analysis demonstrates a disparate impact on minority populations, the Authority will revise its plan and reanalyze impacts until analysis shows that the alternative(s) would not have a disparate impact.
- (b) Should the impact of any fare change cause the percent change in average fare for minority populations to exceed the percent change in average fare for non-minority populations by more than five percentage points, that impact will be considered a disparate impact.
- (c) Should the impact of any major service change require the minority population to bear adverse effects more than ten percentage points greater than those adverse effects borne by the non-minority population, that impact will be considered a disparate impact.
- (d) If no alternative can be found that would not have a disparate impact on minority populations, then the Authority may implement the least discriminatory alternative only if:
  - (1) The Authority has a substantial legitimate justification for the proposed fare and/or service change, and
  - (2) The Authority can show that there are no alternatives that would have a less disparate impact on minority riders but would still accomplish the Authority's legitimate program goal. (Res. 2017-58. Passed 7-18-17.)

#### DISPROPORTIONATE BURDEN.

(a) When considering a fare change and/or major service change, the Authority will conduct a fare and/or service equity analysis.

- (1) For the purpose of this policy, the Authority will include in the "low-income" category any person whose median household income is at or below the U.S. Department of Health and Human Services ("HHS") poverty guidelines and everyone whose total household income is less than twenty-five thousand dollars (\$25,000).
- (2) The Authority will periodically reconsider the twenty-five thousand dollar (\$25,000) threshold because of the effects of inflation.
- (b) Should the impact of any fare change cause the percent change in the average fare for low-income populations to exceed the percent change in the average fare for non-low-income populations by more than five percentage points, that burden will be considered a disproportionate burden.
- (c) Should the impact of any major service change require a low-income population to bear adverse effects more than ten percentage points greater than those adverse effects borne by the non-low-income population, that burden will be considered a disproportionate burden.
- (d) If the fare and/or service equity analysis demonstrates a disproportionate burden borne by low-income riders, the Authority will describe alternatives and will avoid, minimize, or mitigate impacts where practicable. (Res. 2017-58. Passed 7-18-17.)

#### FACILITIES.

- (a) When making decisions about facilities, the Authority will:
  - (1) Comply with Title VI of the Civil Rights Act of 1964 and all other applicable laws and regulations.
  - (2) Comply with the National Environmental Policy Act, 42 U.S.C. § 4321 et seq. and implementing regulations at 23 CFR Part 771 and with 23 CFR Part 774, Section 4(f).
  - (3) Comply with Section 106 of the National Historic Preservation Act, 54 U.S.C. 300101 et seq. and implementing regulations at 36 CFR Part 800.
  - (4) Evaluate the impact of facilities per Environmental Justice Executive Order 12898 (1994), DOT Order 5610.2(a) (May 2012) and FTA Circular 4703.1.
  - (5) Seek to avoid negative impacts on areas and neighborhoods near the facility.
- (b) Where negative impacts cannot be avoided, the Authority will seek to mitigate such impacts.

(Res. 2017-58. Passed 7-18-17.)

#### CHAPTER 1024

Service Development, Approval, Implementation Process (Repealed)

EDITOR'S NOTE: Chapter 1024 was repealed by Resolution 2003-068, passed May 20, 2003.

## Greater Cleveland Regional Transit Authority

## Fiscal Year 2022 Service Management Plan

Originally Distributed: November 16, 2021 REVISED: February 17, 2022

Operations Division
Service Management Department

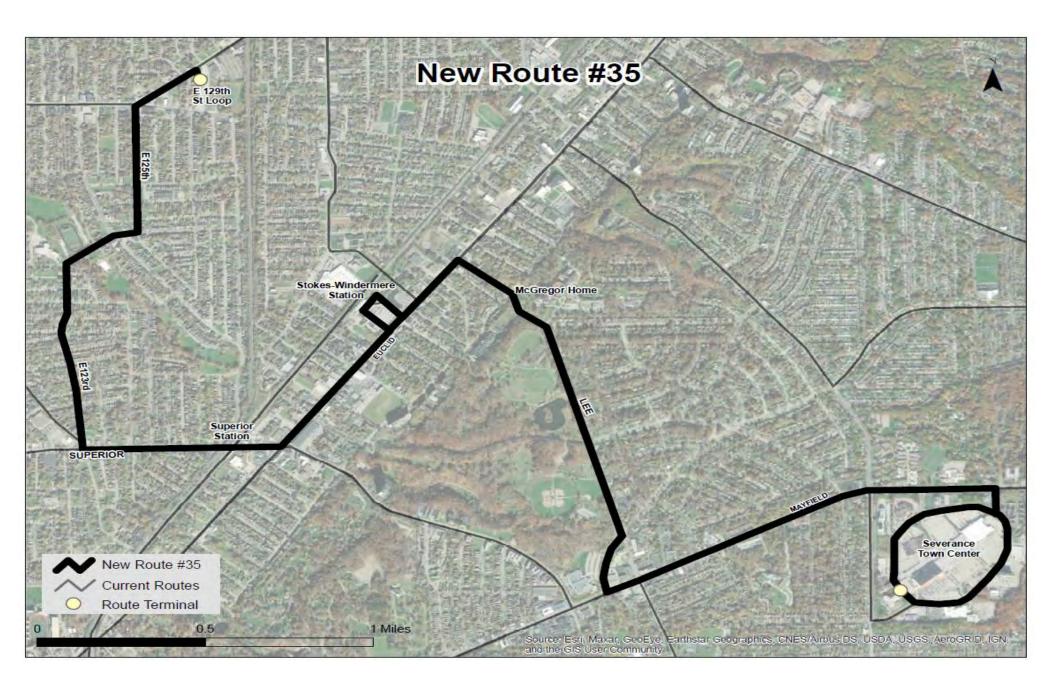


#### Section 2: Plans for 2022

RTA implemented the NEXT GEN RTA bus system redesign on June 13<sup>th</sup>, 2021. In December 2021, a new weekday daytime route (#35) was established, restoring the link between the MetroHealth Hospital at Severance Town Center and the Windermere Rapid Station and bus hub. The addition of Route #35 re-activated bus stops on E 123, Arlington, and E 125. (See route map "New Route #35" on next page)

Throughout 2022, staff will continue to monitor the NEXT GEN RTA system performance. In addition, staff will continue to make routine service adjustments as needed. For example:

- 1. Service resources will be reallocated to offset detours and delays due to road and bridge construction projects.
- 2. Adjustments will be made to accommodate major building construction projects including the new Sherwin-Williams headquarters.
- 3. Temporary service will be operated to support rail construction projects and major special events.
- 4. Staff will continue to adjust bus stops to improve safety and informational signs.
- 5. Staff will continue working to improve transit waiting environments, especially along priority corridors designated in the Strategic Plan.
- Efforts to improve systemwide service reliability will continue.



#### Section 4: Bus Routes in the Bottom Quartile of Their Route Category

By policy, RTA staff must identify every route whose utilization, measured in boardings per scheduled revenue vehicle hour (B/VH), is low in relation to other routes in its route category. Routes in the bottom quartile of each route category are listed below. The number in parentheses next to each route is the number of boardings per "scheduled revenue vehicle hour" (i.e., scheduled in-service vehicle hour) for the route. Detailed route performance statistics are included in the Appendix.

Radial	(Category	Average	= 13)
Naulai	Cateuor	Average	- 101

#53/53A MetroHealth - Broadview (9)

#25 Madison - Clark (8)

#90 Broadway - Libby (7)

#71 Pearl - Tiedeman (7)

#77 Brecksville (5)

#### Crosstown/Feeder (Category Avg. = 11)

#86 Rocky River Dr - Bagley (6)

#83 Warren - W. 130 (6)

#54 Brookpark - Rockside (5)

#7/7A Monticello (5)

#34 E. 200 - Green (5)

### **Appendix - Route Performance Tables**

#### 2nd Half 2021 Route Performance: Sorted By Boarding Per Revenue Vehicle Hour in Descending Order

1. Radial	Riders	hip by Route		Vehi	cle Statistics			Ro	ute Per	formand	ce Indic	ators
DOUTE	December of	0/ 0		Revenue		Т	otal		Revenu	1e	T	otal
ROUTE	Boardings	% Contribution	Trips	Hours	Miles	Hours	Miles	B/VT	B/VH	B/VM	B/VH	B/VM
HealthLine	758,158	16%	30,912	23,963	211,670	24,249	213,351	25	32	3.58	31	3.55
3 Superior	286,025	6%	22,656	16,586	155,038	16,752	156,001	13	17	1.84	17	1.83
1 St. Clair	271,550	6%	22,047	16,077	170,702	16,520	176,698	12	17	1.59	16	1.54
22 Lorain	387,483	8%	22,275	23,515	266,614	24,548	284,547	17	16	1.45	16	1.36
51/51A MetroHealth Line	382,942	8%	23,682	24,564	314,214	26,012	341,797	16	16	1.22	15	1.12
14/14A Kinsman	383,207	8%	23,488	27,931	355,165	29,581	393,321	16	14	1.08	13	0.97
26/26A Detroit	341,174	7%	22,174	27,096	330,613	27,981	346,960	15	13	1.03	12	0.98
11 Quincy - Cedar	198,240	4%	13,843	16,365	181,724	17,162	196,222	14	12	1.09	12	1.01
19/19A/19B Broadway	326,110	7%	23,203	27,276	352,961	29,250	407,300	14	12	0.92	11	0.80
9 Mayfield - Hough	228,355	5%	14,162	19,752	231,843	20,663	255,392	16	12	0.98	11	0.89
55/55B/55C Cleveland State Line	193,804	4%	12,694	17,907	267,121	20,064	320,040	15	11	0.73	10	0.61
15 Union - Harvard	273,114	6%	20,702	25,356	298,843	26,921	347,663	13	11	0.91	10	0.79
45 Ridge - Fulton	135,616	3%	12,779	14,133	158,645	14,776	171,916	11	10	0.85	9	0.79
39 Lakeshore	35,475	1%	3,302	3,756	56,961	4,863	81,195	11	9	0.62	7	0.44
8 Cedar - Buckeye	51,756	1%	5,774	5,623	46,328	5,907	51,677	9	9	1.12	9	1.00
53/53A MetroHealth - Broadview	70,161	1%	8,249	8,092	130,933	9,112	158,513	9	9	0.54	8	0.44
25 Madison - Clark	145,578	3%	13,699	18,411	210,899	18,959	220,136	11	8	0.69	8	0.66
90 Broadway - Libby	91,244	2%	10,815	13,134	229,946	13,988	252,803	8	7	0.40	7	0.36
71 Pearl - Tiedeman	95,007	2%	9,363	13,694	188,371	14,729	210,862	10	7	0.50	6	0.45
77 Brecksville	36,609	1%	8,174	8,077	158,985	8,732	175,866	4	5	0.23	4	0.21
	4,691,608	100%	323,993	351,306	4,317,576	370,771	4,762,260	14	13	1.09	13	0.99

B/VT Boardings per vehicle trip
B/VH Boardings per vehicle hour
B/VM Boardings per vehicle mile

 Revenue
 Includes in-service and layover stats only.

 Total
 Includes dead-head and other pull out/in stats.

 % Contribution
 Category specific contribution – not system-wide.

#### Appendix - Route Performance Tables

2nd Half 2021 Route Performance: Sorted By Boarding Per Revenue Vehicle Hour in Descending Order

2. Crosstown/Feeder	Riders	hip by Route		Vehi	cle Statistics			Ro	ute Per	formand	nce Indicators		
ROUTE	Desardinas	0/ Cantribution		Revenue		Т	otal		Revenu	16	Т	otal	
ROUTE	Boardings	% Contribution	Trips	Hours	Miles	Hours	Miles	B/VT	B/VH	B/VM	B/VH	B/VM	
41/41F Warrensville	405,844	19%	17,518	24,510	338,850	25,808	376,060	23	17	1.20	16	1.08	
28/28A Euclid	263,823	13%	24,180	16,988	172,733	17,222	175,833	11	16	1.53	15	1.50	
16 E.55	57,910	3%	4,341	4,195	46,965	4,563	57,629	13	14	1.23	13	1.00	
10 E.105 - Lakeshore	413,801	20%	23,755	32,082	389,502	33,614	415,320	17	13	1.06	12	1.00	
31 St. Clair - Babbitt	132,157	6%	14,516	10,829	122,913	10,887	123,241	9	12	1.08	12	1.07	
40 Lakeview - Lee	137,499	7%	11,678	13,537	162,949	14,017	177,295	12	10	0.84	10	0.78	
48 E.131	142,394	7%	14,518	14,175	132,113	15,007	143,568	10	10	1.08	9	0.99	
78 W.117 - Puritas	109,425	5%	12,906	12,734	147,451	13,221	153,464	8	9	0.74	8	0.71	
37 Hayden - E.185	68,403	3%	10,828	8,047	89,104	8,094	89,383	6	9	0.77	8	0.77	
2 E.79	30,969	1%	3,810	3,757	46,173	3,943	51,660	8	8	0.67	8	0.60	
94 E.260 - Richmond	48,427	2%	5,827	6,993	95,796	7,365	103,109	8	7	0.51	7	0.47	
50 E.116	35,902	2%	5,406	5,341	53,558	5,533	55,653	7	7	0.67	6	0.65	
18 W.98 - Garfield	66,664	3%	7,176	10,306	121,044	10,609	127,620	9	6	0.55	6	0.52	
86 Rocky River Dr - Bagley	32,159	2%	5,520	5,471	85,924	5,732	91,228	6	6	0.37	6	0.35	
83 Warren - W.130	71,730	3%	11,872	12,215	164,021	12,860	174,374	6	6	0.44	6	0.41	
54 Brookpark - Rockside	30,305	1%	5,888	5,798	78,108	6,172	85,806	5	5	0.39	5	0.35	
7/7A Monticello	36,604	2%	10,447	7,561	90,651	7,755	93,584	4	5	0.40	5	0.39	
34 E.200 - Green	20,817	1%	3,937	4,329	55,243	4,509	58,692	5	5	0.38	5	0.35	
	2,104,833	100%	194,123	198,867	2,393,098	206,913	2,553,519	11	11	0.88	10	0.82	

B/VT Boardings per vehicle trip
B/VH Boardings per vehicle hour
B/VM Boardings per vehicle mile

Revenue Includes in-service and layover stats only.

Total Includes dead-head and other pull out/in stats.

% Contribution Category specific contribution – not system-wide.

### **Appendix - Route Performance Tables**

#### 2nd Half 2021 Route Performance

Bus System												
	Do andin na	0/ Contribution	F	Revenue		Т	otal		Revenu	16	Total	
	Boardings	% Contribution	Trips	Hours	Miles	Hours	Miles	B/VT	B/VH	B/VM	B/VH	B/VM
All Radial	4,691,608	67.12%	323,993	351,306	4,317,576	370,771	4,762,260	14	13	1.09	13	0.99
All Crosstown/Feeder	2,104,833	30.11%	194,123	198,867	2,393,098	206,913	2,553,519	11	11	0.88	10	0.82
251 Strongsville Park-n-Ride	20,702	0.30%	1,524	1,495	35,038	2,754	71,531	14	14	0.59	8	0.29
B-Line Trolley	52,703	0.75%	12,827	3,167	17,642	3,355	21,306	4	17	2.99	16	2.47
Uncategorized and Misc.	119,526	1.71%	10,406	6,876	77,234	7,358	86,929	N/A	N/A	N/A	N/A	N/A
	6,989,372	100%	542,873	561,711	6,840,588	591,151	7,495,545	13	12	1.02	12	0.93

B/VT Boardings per vehicle trip B/VH Boardings per vehicle hour B/VM Boardings per vehicle mile

 Revenue
 Includes in-service and layover stats only.

 Total
 Includes dead-head and other pull out/in stats.

 % Contribution
 Category specific contribution – not system-wide.

**Attachment I: GCRTA Tracts ACS 2020** 

Company   Comp	SortID Id2 Geographio	Traot	TotalPop	Minority	NonMinority	%Minority MIN_NONMIN	Total	Lowincome	NonLow	%LowIncome LOW_NONLOW			PerBeiPov POV_NONPOV
2	1 Cuyahoga County, Ohio 2 39035109301 Census Tract 1093.01, Cuyahoga County, Oh	ilo 1093.01	1241475 1487	556021 1424	685454 63	0.447871282 0.957632818 MIN	547887 1006	138714	409173 236	0.253179944 0.765407555 LOW	441878 2154		
\$1,000   1													
\$25000000 Come The State Company County of the 18000000 County	4 39035196200 Census Tract 1962, Cuyahoga County, Ohio												
Processor Company State Company State Company State													
SECREPHIC Command Tell 15 Company County C													
\$2,000.000.000.000.000.000.000.000.000.00													
1   2001   1700   170					_								
Company	10 39035138106 Census Tract 1381.06, Cuyahoga County, Of	ilo 1381.06		489	2498	0.163709407 NONMIN	1258			0.22972973 NONLOW		1200	0.440366972 POV
13   12   13   13   13   13   13   13													
Margin   M													
1													
Company   Comp													
19.00016012 Comma Trail 10, Counting County, Chin 101-20, 201-201-201-201-201-201-201-201-201-201-										0.050295858 NONLOW			
13.000301012 Sema Per 180.00 (Access Comp.) (2011)   120   121													
2015/03/100 Commo Tree 115. Common Tre													
2 3 2001 1 2 1 2 1 2 2 2 2 2 2 2 2 2 2 2 2													
2015/03/10/10/10/10/10/10/10/10/10/10/10/10/10/													
2 3 2001-1812 Colony Tear 1812 Colony		ilo 1812.01	6033	756	5277	0.125310791 NONMIN	2694	507	2187		1463		
23   2011   23   23   23   23   23   23   23													
23 ESCHALLES Command 121 G. Couylong Control, One 1812 G. 2019 132 C. 2019 132			1										I
27 3 3 25 12 13 12 13 12 13 12 13 12 13 12 13 13 12 13 14 13 12 13 13 13 13 13 13 12 13 13 12 13 13 13 13 13 13 13 13 13 13 13 13 13													
32   DECEMBER 1982 Community   1892 County of the County													
2 3 2 0 0 1 1 1 1 1 1 1 1 1 1 1 1 1 1 1 1 1													
3 3 303111630 Certam Trail 115.0 Counting County, One 115.0 226 115.3 115.0 11													
32 2003111620 Cemba Throst 115, Copyrings County, City 115	30 39035183402 Census Tract 1834.02, Cuyahoga County, Of	ilo 1834.02				0.878902045 MIN				0.149051491 NONLOW		583	0.270659239 POV
33 3000911700 Cerean Text 1157, Cupshage County, Ches 1158 542 2512 1158 1159 1259 1259 1259 1259 1259 1259 1259													
3 350011190 Centum Treat 1181, Cognange County, Chem 158													
3 ROBELLINGO CHIAN TRAIL TIRE, Cuphange County, Chem. 188													
3 9 300511930 Century Test 1161, Cuylangia Control, Cheb 1163 127 1216 31 027511937 MORPOV 1270 1270 1270 1270 1270 1270 1270 1270													
3 9 30051 1500 Centrol Tract 1151 Coupring County, Onto 1165 1779 1770 9 9 39-84-0279 MN 461 275 35 00 0-3207472 LOW 3161 377 C 1058473 MN 461 275 35 00 0-3207472 LOW 3161 377 C 1058473 MN 461 275 35 00 0-3207472 LOW 3161 377 C 1058473 MN 461 275 35 00 0-3207472 LOW 3161 377 C 1058473 MN 461 275 36 0-3207472 LOW 3161 377 C 1058473 MN 461 275 36 0-3207472 LOW 3161 377 C 1058473 MN 461 275 36 0-3207472 LOW 3161 377 C 1058473 MN 461 275 36 0-3207472 LOW 3161 377 C 1058473 MN 461 275 36 0-3207472 LOW 3161 377 C 1058473 MN 461 275 36 0-3207472 LOW 3161 377 C 1058473 MN 461 275 36 0-3207472 LOW 3161 377 C 1058473 MN 461 275 36 0-320747 LOW 3161 377 C 1058473 MN 461 275 36 0-320747 LOW 3161 377 C 1058473 MN 461 275 36 0-320747 LOW 3161 377 C 1058473 MN 461 275 36 0-320747 LOW 3161 377 C 1058473 MN 461 275 36 0-320747 LOW 3161 377 C 1058473 MN 461 275 275 LOW 3161 377 C 1058473 MN 461 275 LOW 3161 377 LOW 3161 37													
3 930551 1770 Common Tract 1917 Common County, Onto 1957 1779 9 0399542797 MNN 641 276 385 0477457868 MN 643 261 382 04507781 COUNTY OF 1959 1318 1322 385 0477457868 MNN 643 261 382 047547868 MNN 643 261 382 04754786 MNN 643 261 382 0475478					23								
4 3 300311400 Centur That 1185, Cuyyango County, Che 1150 1318 1222 35 0.837528888 MN 125 456 73 0.83757232 LOW 1257 45 0.8375232 LOW 1257 45 0.8375723 LO													
4 3 303511781 C ment Trait 117.8.1 C mydraga County, Che 117.6.1 2291 2058 376 28357832 MM					_								
4.3 3263817281 Geneta Treat 19728.0 (Journal Treat 19728) Genetal													
4 3 39031164100 Centrus Tract 1641 0.6. Cuyango contry, Ohio 1441 0.6. 4 3 39031164100 Centrus Tract 1641 0.6. Cuyango contry, Ohio 1441 0.6. 4 3 39031164100 Centrus Tract 1641 0.6. Cuyango contry, Ohio 1441 0.6. 4 3 39031164100 Centrus Tract 1641 0.6. Cuyango contry, Ohio 1641 0.8. 4 3 39031164100 Centrus Tract 1641 0.6. Cuyango contry, Ohio 1641 0.8. 4 3 39031164100 Centrus Tract 1641 0.6. Cuyango contry, Ohio 1641 0.8. 4 3 39031164100 Centrus Tract 1641 0.6. Cuyango contry, Ohio 1641 0.8. 4 3 39031164100 Centrus Tract 1641 0.6. Cuyango contry, Ohio 1641 0.8. 4 3 39031164100 Centrus Tract 1641 0.6. Cuyango contry, Ohio 1641 0.8. 4 3 39031164100 Centrus Tract 1641 0.6. Cuyango contry, Ohio 1641 0.8. 4 3 39031164100 Centrus Tract 1641 0.6. Cuyango contry, Ohio 1641 0.8. 4 3 39031164100 Centrus Tract 1641 0.6. Cuyango contry, Ohio 1641 0.8. 4 3 39031164100 Centrus Tract 1641 0.6. Cuyango contry, Ohio 1641 0.8. 4 3 39031164100 Centrus Tract 1641 0.6. Cuyango contry, Ohio 1641 0.8. 4 3 39031164100 Centrus Tract 1641 0.6. Cuyango contry, Ohio 1641 0.8. 4 3 39031164100 Centrus Tract 1641 0.6. Cuyango contry, Ohio 1641 0.8. 4 3 39031164100 Centrus Tract 1642 0.6. Cuyango contry, Ohio 1642 0.8. 4 3 39031164100 Centrus Tract 1642 0.6. Cuyango contry, Ohio 1642 0.8. 4 3 39031164100 Centrus Tract 1642 0.6. Cuyango contry, Ohio 1642 0.8. 4 3 39031164100 Centrus Tract 1642 0.6. Cuyango contry, Ohio 1642 0.8. 4 3 3903116400 Centrus Tract 1642 0.6. Cuyango contry, Ohio 1642 0.8. 4 3 3903116400 Centrus Tract 1742 0.6. Cuyango contry, Ohio 1642 0.8. 4 3 3903116400 Centrus Tract 1742 0.6. Cuyango contry, Ohio 1642 0.8. 4 3 3903116400 Centrus Tract 1742 0.6. Cuyango contry, Ohio 1742 0.8. 4 3 3903116400 Centrus Tract 1742 0.6. Cuyango contry, Ohio 1742 0.8. 4 3 3903116400 Centrus Tract 1742 0.6. Cuyango contry, Ohio 1742 0.8. 4 3 3903116400 Centrus Tract 1742 0.6. Cuyango contry, Ohio 1742 0.8. 4 3 3903116400 Centrus Tract 1742 0.6. Cuyango contry, Ohio 1742 0.8. 4 3 3903116400 Centrus Tract 1642 0.6. Cuyango contry, Ohio 1742 0													
46 3903184-106 Centra Tract 1841.05, Cuybrogo County, Chop 46 3903184-106 Centra Tract 1841.05, Cuybrogo County, Chop 47 3903184-106 Centra Tract 1841.05, Cuybrogo County, Chop 48 3903185102 Centra Tract 1851.05, Cuybrogo County, Chop 48 3903185102 Centra Tract 1751.05, Cuybrogo County, Chop 49 3903185102 Centra Tract 1751.05, Cuybrogo County, Chop 49 3903185102 Centra Tract 1751.05, Cuybrogo County, Chop 49 3903185102 Centra Tract 1851.05, Cuybrogo County, Chop 49 3903185102 Centra Tract 1851.05, Cuybrogo County, Chop 49 3903185102 Centra Tract 1851.05, Cuybrogo County, Chop 49 3903185102													
43 3905184198 Census Tract 1841.08, Coyahoga County, Ohio 1841.08 7244 2320 4324 032058591 Non. 1109 159 950 0.32077928 NON.COW 485 22 247 932 0.20277928 NON.COW 485 22 247 932 932 0.20277928 NON.COW 485 23 248 932 932 932 932 932 932 932 932 932 932	44 39035184105 Census Tract 1841.05, Cuyahoga County, Of	ilo 1841.05	4041	1481	2560	0.366493442 NONMIN	1542	58	1484		1596	542	0.339598997 POV
4 33025185101 Census Taxx1 1851.01, (opyledge County, Onto 1851.01 20 2441 1226 120 240 1205 1205 1205 1205 1205 1205 1205 120													
4 3 3055185101 Centum Tract 1851 DL, Cuylahoga County, Otho 1851 D2 227 1049 1079 0.250543857 MN 9.52 219 706 0.250543857 MN 9.53 2 129 706 0.250543857 Centum Tract 1851 DL, Cuylahoga County, Otho 1851 D2 341 1871 1780 D.484207178 MN 9.53 219 706 0.25054357 KNR, COW 3244 1851 D2 2476 0.2505457 KNR, COW 3244 1851 D2 2476 0.250547 KNR, COW 3244 1851 D2 2476 0.250547 KNR, COW 3245 1850 D2 3476 D2 3													
43 3905185100 Centus Tract 1851.03, Cuyahogo County, Oho 1851.04 53 3905185201 Centus Tract 1851.04, Cuyahogo County, Oho 1852.01 13905185201 Centus Tract 1852.02, Cuyahogo County, Oho 1852.01 13905185201 Centus Tract 1852.02, Cuyahogo County, Oho 1852.01 13905185201 Centus Tract 1852.02, Cuyahogo County, Oho 1852.02 13905185201 Centus Tract 1852.02, Cuyahogo County, Oho 1852.02 13905185201 Centus Tract 1175.02 13905185201 Ce													
\$ 3 300518510C Census Tract 1852.0 (L. Oyanbega County, Onb 1852.0 ) 1993 1956 428 0.75524399 MN 771 194 607 0.12710758 NN 102 330 0.25814580 Census Tract 1852.0 (L. Oyanbega County, Onb 1852.0 ) 4716 2675 2041 0.5871739 MN 654 39 345 340 3456 0.23884458 NONLOW 1032 300 0.25814606 POV 85 35005181740 Census Tract 1717, Colyanbega County, Onb 1852.0 2 1975 205 10 0.5871739 MN 654 39 345 340 0.23884458 NONLOW 1032 300 0.25814606 POV 85 3500518770 Census Tract 1717, Colyanbega County, Onb 1877 382 322 227 170 0.2781606 MN 1032 300 0.25814607 POV 85 3500518770 Census Tract 177, Colyanbega County, Onb 1877 382 322 227 170 0.2781606 MN 1032 300 0.25814607 POV 85 3500518770 Census Tract 177, Colyanbega County, Onb 1877 382 322 327 170 0.2781606 MN 1032 300 0.25814607 POV 85 3500518700 Census Tract 177, Colyanbega County, Onb 182 2015 2015 0.00 0.25814607 POV 85 3500518700 Census Tract 177, Colyanbega County, Onb 182 2015 0.00 0.00 0.00 0.00 0.00 0.00 0.00 0													
\$3.390319502 Census Tract 195.02, Cuyango County, Othe 195.02 4716 2675 2041 0.587217895 MN 69-4 38-9 38-5 0.520389400 County, Othe 1174 1-70 1244 22.6 84526800 MN 69-4 38-9 38-5 0.52038947 LOW 1327 48-0 2371291099 POV 85.39058117800 Census Tract 1175, Cuyango County, Othe 1176 2520 2275 146 0.58426810 MN 1310 657 683 0.48028807 LOW 1210 48-0 2371291099 POV 85.39058117800 Census Tract 1175, Cuyango County, Othe 1176 34-22 22.7 0.8784004 MN 1227 48-9 128-0 23814971 LOW 1210 68-0 2381497 LOW 1210 68-0 2			1		1780	0.484207476 MIN		188	1297			2152	0.876935615 POV
\$3.3505117800 Census Tract 1197. Cuyahoga County, Onle 1175 \$3.3505117800 Census Tract 1197. Cuyahoga County, Onle 1176 \$3.3505117800 Census Tract 1197. Cuyahoga County, Onle 1176 \$3.452 2622 2770 0.778-0004 1177 \$4.9505117800 Census Tract 1197. Cuyahoga County, Onle 1177 \$5.3505117800 Census Tract 1197. Cuyahoga County, Onle 1178 \$5.3505117800 Census Tract 1197. Cuyahoga County, Onle 1181 02 \$5.3505118000 Census Tract 1197. Cuyahoga County, Onle 1181 02 \$5.3505118000 Census Tract 1197. Cuyahoga County, Onle 1197. Cuyahoga Count													
\$ 39035117800 Census Tract 1178, Cuyahoga Country, Ohlo 1176 3452 2652 2775 148 0.34240017 MN 1340 657 683 0.440208007 LOW 1210 543 0.271291098 POV 55 3903511700 Census Tract 1177, Cuyahoga Country, Ohlo 1177 5864 3612 2252 0.5159101 MN 2003 1247 1556 0.444804085 LOW 1204 527 0.437070841 POV 57 3903511700 Census Tract 1177, Cuyahoga Country, Ohlo 1178 5864 3612 2252 0.5159101 MN 2003 1247 1556 0.444804085 LOW 1204 527 0.437070841 POV 57 3903511700 Census Tract 1177, Cuyahoga Country, Ohlo 1178 2253 1052 2015 0.5159101 MN 703 300 403 0.43741035 LOW 1465 320 0.527965408 POV 58 3903511800 Census Tract 1186, D.Cuyahoga Country, Ohlo 1182 2015 2015 0.515910 MN 703 300 403 0.43741035 LOW 652 233 0.38005100 POV 65 3903518610 Census Tract 1186, D.Cuyahoga Country, Ohlo 1182 2015 2015 0.515910 MN 703 300 403 0.43574233 LOW 652 233 0.38005100 POV 65 3903518610 Census Tract 1186, D.Cuyahoga Country, Ohlo 186, 104 5002 181 5002													
\$5 3905117700 Centus Tract 1175, Cuyahoga Courty, Ohb 1177 5864 3612 252 5.5159510 MN 1004 316 689 0.33464971 LOW 1204 557 0.43707541 POV 57 3905117700 Centus Tract 1175, Cuyahoga Courty, Ohb 1177 5864 3612 252 5.5159510 MN 1004 316 689 0.31474035 LOW 1465 230 0.627956348 POV 58 3905117800 Centus Tract 1175, Cuyahoga Courty, Ohb 1182 251 150 1 100 100 100 100 100 100 100 100													
65 38058117800 Census Tract 1177, Culyahoga County, Ohlo 1177 5864 38612 2252 0.615951801 MIN 1004 316 688 0.434474090 Census Tract 1182, Culyahoga County, Ohlo 1182 2015 0.01 1 MIN 703 300 403 0.455742532 LOW 652 250 0.627585438 POV 659 38058118600 Census Tract 1182, Culyahoga County, Ohlo 186, 02 182, 82 18													
\$7 3803811800 Census Tract 1178, Cuyahoga County, Ohlo 1182 2353 1982 401 0.2597351 MM 1004 316 688 0.314741036.UOW 1465 920 0.627969348 POV 59 3803811800 Census Tract 1186.D2, Cuyahoga County, Ohlo 1185.D2 2015 2015 0 1 MM 703 300 403 0.43741036.UOW 1110 359 0.23243243 POV 61 3803816103 Census Tract 1186.D2, Cuyahoga County, Ohlo 1186.D2 4588 558 4000 0.12242115 NOMININ 1924 129 1755 0.65974071 NOMININ 1925 129 1755 0.659740								1247					
## 59 390251516102 Centus Tract #156.02, Guyshago Country, Ohto #156.02		1178	2353	1952	401	0.829579261 MIN	1004	316	688	0.314741036 LOW	1465	920	0.627986348 POV
60 39035198102 Centus Tract 1851.02, Cuyahoga County, Ohio 6181.03 4558 558 4000 0.12342115 NONMINN 1158 104 1059 105951017 NONLOW 2196 83 0.43954843 POV 61 39035198105 Centus Tract 1851.05, Cuyahoga County, Ohio 1861.05 3641 288 3353 0.079039149 NONMINN 1158 104 1498 0.059512534 NONLOW 2145 313 0.215120275 POV 61 39035198105 Centus Tract 1851.05, Cuyahoga County, Ohio 1861.05 4708 1221 3467 0.259345794 NONMINN 2473 372 2101 0.159424588 NONLOW 2445 313 0.215120275 POV 64 39035198107 Centus Tract 1851.07, Cuyahoga County, Ohio 1861.05 4708 1221 3467 0.259345794 NONMINN 2579 129 2400 0.05100304 NONLOW 2455 313 0.215120275 POV 65 390351980107 Centus Tract 1851.07, Cuyahoga County, Ohio 1861.05 4708 1221 3467 0.259345794 NONMINN 2529 2400 0.05100304 NONLOW 2452 745 0.251519344 POV 65 39035198020 Centus Tract 1852.07, Cuyahoga County, Ohio 1862.01 5378 527 4851 0.07959181918 NONMINN 2184 299 1885 0.159045745 NONLOW 2147 474 0.01328789034 POV 67 39035198020 Centus Tract 1852.02, Cuyahoga County, Ohio 1862.03 3599 621 2938 0.174457216 NONLOW 2178 674 0.0345789 POV 67 39035198020 Centus Tract 1852.02, Cuyahoga County, Ohio 1862.03 3599 621 2938 0.174457216 NONLOW 2178 674 0.00457878 POV 69 39035198020 Centus Tract 1852.02, Cuyahoga County, Ohio 1862.03 3599 621 2938 0.174457216 NONLOW 2178 674 0.0345789 POV 69 39035198020 Centus Tract 1852.05, Cuyahoga County, Ohio 1862.05 5193 727 4466 0.13999149 NONMINN 2051 169 1882 0.05239839 NONLOW 2179 487 0.2472081522 POV 69 39035198020 Centus Tract 1852.05, Cuyahoga County, Ohio 1862.05 5193 727 4466 0.1399314 NONLOW 2179 487 0.05237918 NONLOW 2179 487 0.247208152 POV 70 3903519710 Centus Tract 1852.05, Cuyahoga County, Ohio 1862.05 5193 727 4466 0.1399314 NONLOW 2179 487 0.05237918 NONLOW 2179 487 0.247208152 POV 71 3903519710 Centus Tract 1871.04, Cuyahoga County, Ohio 1871.04 4159 0.237 1850 0.247208152 NONLOW 2179 1850319710 Centus Tract 1871.04, Cuyahoga County, Ohio 1871.04 4159 0.2372 18503 NONLOW 2130 3130 0.245511599 POV 71 3303517140 Centus Tract 1771.04, Cuyahoga Cou					_								
61 39035186105 Census Traxt 11861.04, Cuyahapa County, Ohio 1861.04 2602 181 2421 0.089581875 NONMINN 1188 104 1054 0.0895810317 NONLOW 1255 313 0.215102075 POV 63 39035186105 Census Traxt 11861.05, Cuyahapa County, Ohio 1861.05 4708 1221 3487 0.259345794 NONMINN 2473 372 2101 0.150424580 NONLOW 2945 1307 0.443800365 POV 64 39035186107 Census Traxt 11861.07, Cuyahapa County, Ohio 1861.07 6500 646 5854 0.09938469186107 Census Traxt 11861.07, Cuyahapa County, Ohio 1861.07 6500 646 5854 0.09938469186107 Census Traxt 11862.01, Cuyahapa County, Ohio 1862.02 1578 527 4851 0.0997991819 NONMINN 2184 299 1885 0.138504752 NONLOW 2147 674 0.0328789084 POV 65 39035186203 Census Traxt 11862.02, Cuyahapa County, Ohio 1862.02 4102 372 373 0.09058747 NONMINN 1685 111 1574 0.05857571 NONLOW 2147 674 0.03486219 POV 67 39035186203 Census Traxt 11862.05, Cuyahapa County, Ohio 1862.05 5193 777 4486 0.174487216 NONMINN 2184 299 1885 0.138504752 NONLOW 2422 1010 10.413284789 POV 67 39035186203 Census Traxt 11862.05, Cuyahapa County, Ohio 1862.05 5193 777 4486 0.139996149 NONMINN 2194 299 1895 0.02428571 NONLOW 2422 1010 10.413284789 POV 67 39035187103 Census Traxt 11862.05, Cuyahapa County, Ohio 1862.05 5193 777 4486 0.139996149 NONMINN 2051 169 1882 0.0823983 NONLOW 2422 1010 10.413284789 POV 70 390351871010 Census Traxt 11862.05, Cuyahapa County, Ohio 1871.03 2996 1221 1075 0.45418551 MN 1192 100 1092 0.08230718 NONLOW 2226 850 2038476534 POV 71 390351871010 Census Traxt 11871.05, Cuyahapa County, Ohio 1871.05 2996 1221 1075 0.45418551 MN 1192 100 1092 0.08230718 NONLOW 2216 852 3535 0.148831851 MN 1192 100 1092 0.08230718 NONLOW 2216 852 3535 0.148831851 NONLOW 2216 852 3535 0.14883185 NONLOW 2216 852 35351 NONLOW 2216 852 35351 NONLOW 2216 852 35351 NONLOW 2216 852 35351 NON													
\$2.39035188105 Census Tract 1861.05, Cuyahaga County, Ohio 1861.05 3641 288 3353 0.79999149 NOMININ 1662 164 1498 0.0998752458 NONLOW 1455 310 2.15120275 POV 63.39035188107 Census Tract 1861.07, Cuyahaga County, Ohio 1861.06 6565 6564 0.099384518 NOMININ 2529 129 2400 0.051003914 NONLOW 2952 745 0.25181924 POV 65.39035188210 Census Tract 1862.01, Cuyahaga County, Ohio 1862.01 5378 5377 4851 0.099938 COUNTY, Ohio 1862.01 5378 5379 5370 4851 0.099938 COUNTY, Ohio 1862.01 5378 5379 5370 4851 0.099938 COUNTY, Ohio 1862.02 4102 372 3730 0.0908734 NOMININ 1685 111 1574 0.06587537 NONLOW 2178 57 0.00585219 POV 67.39035186203 Census Tract 1862.02, Cuyahaga County, Ohio 1862.02 4102 372 3730 0.0908734 NOMININ 1685 111 1574 0.06587537 NONLOW 2178 57 0.00585219 POV 67.39035186203 Census Tract 1862.05, Cuyahaga County, Ohio 1862.05 5193 727 4456 0.139985149 NOMININ 1400 30 1370 0.02438571 NONLOW 2422 101 0.413294739 POV 67.39035186205 Census Tract 1862.05, Cuyahaga County, Ohio 1862.05 5193 727 4456 0.139985149 NOMININ 1400 30 1370 0.02438571 NONLOW 1970 447 0.047394739 POV 67.39035186710 Census Tract 1862.05, Cuyahaga County, Ohio 1862.05 5193 727 4456 0.139985149 NOMININ 1405 118 1307 0.082868318 NONLOW 1970 447 0.047394739 POV 77.3903189710 Census Tract 1862.05, Cuyahaga County, Ohio 1862.05 5193 727 4456 0.139985149 NOMININ 1425 118 1307 0.082868318 NONLOW 1779 480 0.269814603 POV 77.3903189710 Census Tract 1867.05, Cuyahaga County, Ohio 1862.05 4434 601 3833 0.135543271 NOMININ 1425 118 1307 0.082862818 NONLOW 1779 480 0.269814603 POV 77.390318710 Census Tract 1871.04, Cuyahaga County, Ohio 1871.04 12773 823 1590 0.28578048 NOMININ 1259 118 1141 0.093735179 NONLOW 2216 885 0.384476534 POV 77.390318710 Census Tract 1871.04, Cuyahaga County, Ohio 1731.04 12773 823 1590 0.28578048 NOMININ 1259 118 1141 0.093735179 NONLOW 2224 1605 0.08585287 NONLOW 2224 1605 0.08585287 NONLOW 2224 178 0.08585288 POV 77.390318710 Census Tract 1871.04, Cuyahaga County, Ohio 1731.04 12773 823 1590 0.08585287 NONLOW 2224 1605 0.08585287 NONL													
63 39035186106 Census Tract 1851.05, Cuyahoga County, Ohio 1861.07 6500 646 5854 0.093934515 NONLIMIN 2473 372 2101 0.150426586 NONLOW 2945 1307 0.443803056 POV 65 39035186202 Census Tract 1852.01, Cuyahoga County, Ohio 1852.01 5378 527 4851 0.097991819 NONLIMIN 2529 1895 0.156934752 NONLOW 1247 410 0.338789094 POV 65 39035186202 Census Tract 1852.02, Cuyahoga County, Ohio 1862.02 4102 372 3730 0.0963747 NONLIMIN 1685 111 1574 0.06537457 NONLOW 2178 67 0.33878994 POV 67 39035186203 Census Tract 1852.03, Cuyahoga County, Ohio 1862.03 3559 621 2938 0.174487216 NONLIMIN 1685 111 1574 0.052345731 NONLOW 2422 1001 0.413234738 POV 65 39035186205 Census Tract 1852.03, Cuyahoga County, Ohio 1862.05 5193 727 4465 0.139996149 NONLIMIN 2051 165 1852 0.05233883 NONLOW 1370 447 0.05234738 NONLOW 1370 447 0.0523473 N													
64 99035186107 Census Tratt 1861.07, Cuyshogs County, Ohio 1861.07 6500 646 5854 0.099384515 NONMIN 2529 129 2400 0.0500304 NONLOW 2952 745 0.251519244 POV 65 99035186202 Census Tratt 1862.02, Cuyshogs County, Ohio 1862.02 4102 372 3730 0.09568747 NONMIN 1685 111 1574 0.055875371 NONLOW 2178 674 0.309488219 POV 67 99035186202 Census Tratt 1862.03, Cuyshogs County, Ohio 1862.03 3559 621 2398 0.174487216 NONMIN 1400 30 1370 0.021428751 NONLOW 2422 1001 0.412284799 POV 69 99035186205 Census Tratt 1862.05, Cuyshogs County, Ohio 1862.05 5193 727 4466 0.139995149 NONMIN 2051 189 1882 0.08239831 NONLOW 1970 487 0.25891420 POV 69 99035186205 Census Tratt 1862.05, Cuyshogs County, Ohio 1862.05 5193 727 4466 0.139995149 NONMIN 2051 189 1882 0.08239838 NONLOW 1970 487 0.25891420 POV 69 99035186205 Census Tratt 1870.05 Cuyshogs County, Ohio 1862.05 5193 727 4466 0.139995149 NONMIN 2051 189 1882 0.08239838 NONLOW 1970 487 0.25891420 POV 70 99035187103 Census Tratt 1871.03, Cuyshogs County, Ohio 1871.04 2013 2396 1971 1871 0.00000000000000000000000000000000000	63 39035186106 Census Tract 1861.06, Cuyahoga County, Oh	ilo 1861.06											
65 39035185202 Census Tract 1652.03, Cuyahoga County, Ohlo 1852.03 3595 621 2938 0.174457215 NONMIN 1685 111 1574 0.055575371 NONLOW 2178 574 0.305458219 POV 67 39035186205 Census Tract 1652.03, Cuyahoga County, Ohlo 1852.03 3595 621 2938 0.174457215 NONMIN 1400 30 1370 0.021428571 NONLOW 1970 487 0.247208122 POV 69 39035186205 Census Tract 1652.05, Cuyahoga County, Ohlo 1852.05 5193 727 4466 0.139996149 NONMIN 2051 169 1882 0.08239883 NONLOW 1970 487 0.247208122 POV 69 39035186205 Census Tract 1652.05, Cuyahoga County, Ohlo 1871.03 2996 1921 1075 0.541188251 MIN 1192 100 1092 0.083892617 NONLOW 2216 852 0.8444563 POV 71 39035187103 Census Tract 1871.04, Cuyahoga County, Ohlo 1871.03 2996 1921 1075 0.541188251 MIN 1192 100 1092 0.083892617 NONLOW 218 852 0.84445634 POV 72 39035187104 Census Tract 1731.04, Cuyahoga County, Ohlo 1731.04 4198 623 3535 0.14893185 NONMIN 1259 118 1141 0.093725179 NONLOW 2194 1053 0.456311559 POV 73 39035173105 Census Tract 1731.05, Cuyahoga County, Ohlo 1731.05 1	64 39035186107 Census Tract 1861.07, Cuyahoga County, Of	ilo 1861.07											
67 38035186203 Census Tract 1862.03, Cuyahoga County, Ohlo 1862.03 3559 621 2938 0.174487216 NONMIN 1400 30 1370 0.021428571 NONLOW 2422 1001 0.413294798 POV 69 39035186205 Census Tract 1862.05, Cuyahoga County, Ohlo 1862.05 4434 601 3833 0.135543527 NONMIN 1425 118 1307 0.062307018 NONLOW 1779 487 0.247208122 POV 70 39035187103 Census Tract 1871.03, Cuyahoga County, Ohlo 1871.03 2996 1921 1075 0.641188251 MIN 1192 100 1092 0.083892517 NONLOW 2216 852 0.384376534 POV 71 39035173104 Census Tract 1871.04, Cuyahoga County, Ohlo 1731.04 2773 823 1990 0.29579048 NONMIN 1259 118 1141 0.093723759 NONLOW 200 1092 0.083892517 NONLOW 200 1093 0.083892517 NONLOW 200 1093 0.083892517 NONLOW 200 1093 0.083													
68 39035186205 Census Tract 1962.05, Cuyshopa County, Ohio 1862.05 493 727 4466 0.139996149 NONMIN 2051 199 1882 0.08239883 NONLOW 179 480 0.247208122 POV 0.593903518703 Census Tract 1971.05, Cuyshopa County, Ohio 1871.03 2996 1921 1075 0.641188251 MIN 1192 100 1092 0.083892817 NONLOW 2216 852 0.384476534 POV 0.7139035187103 Census Tract 1731.04, Cuyshopa County, Ohio 1871.04 2773 823 1950 0.25979048 NONMIN 1259 118 1141 0.0933247217 NONLOW 2196 852 0.384476534 POV 0.25979048 NONLOW 2294 1055 0.25979048 NONLOW 2294 1055 0.46931659 NONLOW 2295 2295 2295 0.46931659 NONLOW 2295 2295 2295 0.46931659 NONLOW 2295 2295 2295 2295 0.46931659 NONLOW 2295 2295 2295 2295 2295 2295 2295 229													
69 39035196206 Census Tract 1862.05, Cuyshoga County, Ohio 1862.05 4434 601 3833 0.135543527 NONMIN 1425 118 1307 0.082807018 NONLOW 1779 480 0.258914503 POV 70 39035187103 Census Tract 1871.03, Cuyshoga County, Ohio 1871.03 2996 1921 1075 0.641188251 MIN 1192 100 1092 0.083892517 NONLOW 216 852 0.384476534 POV 71 39035187104 Census Tract 1871.04, Cuyshoga County, Ohio 1731.04 4158 623 3535 0.14983165 NONMIN 1958 321 1637 0.163942799 NONLOW 284 1053 0.826023086 POV 73 39035173105 Census Tract 1731.05, Cuyshoga County, Ohio 1731.05 4158 623 3535 0.14983165 NONMIN 1958 321 1637 0.163942799 NONLOW 284 1053 0.3589165 NONMIN 1958 321 1637 0.163942799 NONLOW 284 1053 0.3589165 NONMIN 1958 321 1637 0.163942799 NONLOW 284 1053 0.3589165 NONMIN 1743 216 1527 0.123924259 NONLOW 284 1053 0.3589165 NONMIN 1743 216 1527 0.123924259 NONLOW 2786 0.358910567 POV 175 39035174107 Census Tract 1741.07, Cuyshoga County, Ohio 1741.03 2573 129 2444 0.050136028 NONMIN 1137 221 916 0.194371152 NONLOW 2786 1496 0.536970567 POV 175 39035174107 Census Tract 1741.07, Cuyshoga County, Ohio 1741.07 2376 166 2210 0.0596532 NONMIN 823 113 710 0.137302552 NONLOW 1645 428 0.260182371 POV 175 39035174107 Census Tract 1741.07, Cuyshoga County, Ohio 1741.07 3863 297 3566 0.075683251 NONMIN 1634 176 1458 0.107711138 NONLOW 2786 0.075683251 NONMIN 1634 176 1458 0.107711138 NONLOW 1448 0.0501333333333 POV 178 39035174205 Census Tract 1742.05, Cuyshoga County, Ohio 1742.05 4951 1150 3801 0.233275308 NONMIN 1374 117 1257 0.085152838 NONLOW 1470 490 0.333333333 POV 178 39035174205 Census Tract 1742.05, Cuyshoga County, Ohio 1742.05 4951 1150 3801 0.233275308 NONMIN 1221 204 918 0.181818182 NONLOW 3452 892 0.28840927 POV 183 39035174206 Census Tract 1742.05, Cuyshoga County, Ohio 1742.07 3045 560 2485 0.183908046 NONMIN 1221 251 980 0.203599258 NONLOW 5641 1518 0.25901223 POV 183 39035105600 Census Tract 1742.05, Cuyshoga County, Ohio 1742.07 3045 560 2485 0.183908046 NONMIN 1221 251 980 0.203599258 NONLOW 5641 1518 0.25901223 POV 183 39035105600 Census	67 39035186203 Census Tract 1862.03, Cuyanoga County, Or 68 39035186205 Census Tract 1862.05 Cuyahoga County, Or	10 1862.03 10 1862.05											
70 39035187103 Census Tract 1871.04, Cuyahoga County, Ohio 1871.03 2996 1921 1075 0.641188251 MIN 1192 100 1092 0.083892617 NONLOW 2216 852 0.384476534 POV 17 39035187104 Census Tract 1871.04, Cuyahoga County, Ohio 1871.04 2773 823 1950 0.29679048 NONMIN 1299 118 1141 0.093725179 NONLOW 1209 343 0.26032086 POV 17 39035173104 Census Tract 1731.04, Cuyahoga County, Ohio 1731.05 3812 1917 1895 0.502895624 MIN 1743 216 1527 0.123924299 NONLOW 922 278 0.301518438 POV 17 39035174103 Census Tract 1731.04, Cuyahoga County, Ohio 1741.03 2573 129 2444 0.050318628 NONMIN 1137 221 916 0.194371152 NONLOW 2786 0.586970567 POV 17 39035174104 Census Tract 1741.04, Cuyahoga County, Ohio 1741.04 2376 166 2210 0.05986532 NONMIN 823 113 710 0.137302552 NONLOW 1645 428 0.2569182371 POV 17 39035174107 Census Tract 1741.04, Cuyahoga County, Ohio 1741.07 3863 297 3566 0.75883251 NONMIN 1634 176 1458 0.107711138 NONLOW 2438 1095 0.449138538 POV 17 39035174205 Census Tract 1742.04, Cuyahoga County, Ohio 1742.04 3681 418 3263 0.113556099 NONMIN 1374 117 1257 0.085152838 NONLOW 1470 490 0.333333333 POV 17 39035174205 Census Tract 1742.04, Cuyahoga County, Ohio 1742.05 4951 1150 3801 0.232275308 NONMIN 1374 117 1257 0.085152838 NONLOW 1470 490 0.333333333 POV 17 39035174205 Census Tract 1742.05, Cuyahoga County, Ohio 1742.05 2864 1353 1511 0.472416201 MIN 122 204 918 0.181818182 NONLOW 2520 969 0.38452381 POV 18 39035174207 Census Tract 1742.05, Cuyahoga County, Ohio 1742.05 2864 1353 1511 0.472416201 MIN 122 204 918 0.181818182 NONLOW 2540 859 0.258400927 POV 83 39035174207 Census Tract 1742.05, Cuyahoga County, Ohio 1742.05 2864 1353 1511 0.472416201 MIN 122 204 918 0.181818182 NONLOW 2540 859 0.258400927 POV 83 39035174207 Census Tract 1742.05, Cuyahoga County, Ohio 1742.05 2864 1353 1511 0.472416201 MIN 122 204 918 0.181818182 NONLOW 2540 856 0.258400927 POV 83 39035105400 Census Tract 1054, Cuyahoga County, Ohio 1742.05 83 0.258400927 POV 83 39035105400 Census Tract 1054, Cuyahoga County, Ohio 1054 83 900 86 0.570722433 MIN 1121 571 5													
73 39035173104 Census Tract 1731.04, Cuyahoga County, Ohio 1731.04 4158 623 3535 0.14983165 NONMIN 1958 321 1537 0.163942799 NONLOW 2284 1053 0.465411559 POV 74 39035174103 Census Tract 1741.05, Cuyahoga County, Ohio 1741.03 2573 129 244 0.050136028 NONMIN 1137 221 916 0.194371152 NONLOW 2786 1456 0.558670567 POV 75 39035174104 Census Tract 1741.04, Cuyahoga County, Ohio 1741.04 2376 166 2210 0.05986532 NONMIN 823 113 710 0.137302552 NONLOW 1645 428 0.260182371 POV 77 39035174107 Census Tract 1741.07, Cuyahoga County, Ohio 1741.07 3863 297 3566 0.075883251 NONMIN 1634 176 1458 0.107171138 NONLOW 1645 428 0.260182371 POV 77 39035174205 Census Tract 1742.04, Cuyahoga County, Ohio 1742.04 3881 418 3263 0.113556099 NONMIN 1374 117 1257 0.085152838 NONLOW 1470 490 0.33333333 POV 78 39035174205 Census Tract 1742.05, Cuyahoga County, Ohio 1742.05 4951 1150 3801 0.232276308 NONMIN 2223 390 11531818182 NONLOW 2500 969 0.38452381 POV 78 39035174205 Census Tract 1742.05, Cuyahoga County, Ohio 1742.05 4951 1150 3801 0.232276308 NONMIN 2223 390 11531818182 NONLOW 2500 969 0.38452381 POV 80 39035174205 Census Tract 1742.05, Cuyahoga County, Ohio 1742.05 4951 1150 3801 0.232276308 NONMIN 1221 204 918 0.181818182 NONLOW 2500 969 0.38452381 POV 80 39035174205 Census Tract 1742.05, Cuyahoga County, Ohio 1742.05 4951 0.1594 0.24456201 MIN 122 121 251 980 0.203899259 NONLOW 5441 1518 0.259101223 POV 81 39035105600 Census Tract 1742.07, Cuyahoga County, Ohio 1742.07 3045 560 2485 0.183908046 NONMIN 1231 251 980 0.203899259 NONLOW 5441 1518 0.259101223 POV 82 39035105600 Census Tract 1054, Cuyahoga County, Ohio 1054 2253 4940 0.564139 MIN 1221 571 550 0.50936697 LOW 2595 678 0.262282399 POV 82 39035105700 Census Tract 1055, Cuyahoga County, Ohio 1059 3084 757 2327 0.344540441 NONMIN 1446 352 1094 0.2443430152 NONLOW 585 0.484317618 POV 91 4443430152 NONLOW 585 0.484317618 POV 91 544317618 POV 91 544			2996		1075			100					
73 39035174105 Census Tract 1731.05, Cuyahoga County, Ohio 1731.05 3812 1917 1895 0.502895624 MIN 1743 216 1527 0.123924259 NONLOW 522 278 0.301518438 POV 174 39035174103 Census Tract 1741.04, Cuyahoga County, Ohio 1741.03 2573 129 2444 0.050136028 NONMIN 1137 221 916 0.194371152 NONLOW 2786 1496 0.556970567 POV 174 39035174104 Census Tract 1741.04, Cuyahoga County, Ohio 1741.07 2376 166 2210 0.059896532 NONMIN 823 113 710 0.137302552 NONLOW 1645 496 0.556970567 POV 174 39035174107 Census Tract 1741.07, Cuyahoga County, Ohio 1741.07 3863 297 3566 0.075683251 NONMIN 1634 176 1458 0.107711138 NONLOW 2438 1095 0.449136538 POV 177 39035174205 Census Tract 1742.04, Cuyahoga County, Ohio 1742.04 3681 418 3263 0.113556099 NONMIN 1374 117 1257 0.085152838 NONLOW 1470 490 0.333333333 POV 178 39035174205 Census Tract 1742.05, Cuyahoga County, Ohio 1742.05 4951 1150 3801 0.232275308 NONMIN 2223 390 1833 0.175438596 NONLOW 2520 969 0.338452381 POV 178 39035174206 Census Tract 1742.05, Cuyahoga County, Ohio 1742.05 2864 1853 1511 0.472416201 MIN 1122 204 918 0.181818182 NONLOW 3452 892 0.258400927 POV 18 39035174207 Census Tract 1742.07, Cuyahoga County, Ohio 1742.07 3045 560 2485 0.183908046 NONMIN 1231 251 980 0.203899598 NONLOW 5621 0.569101223 POV 18 39035105400 Census Tract 1054, Cuyahoga County, Ohio 1054 295 0.4859081 MIN 121 571 550 0.50339503 LOW 2585 578 0.25282398 POV 18 39035105600 Census Tract 1057, Cuyahoga County, Ohio 1057 4004 2166 1838 0.54959041 MIN 1216 571 550 0.50339503 LOW 2585 578 0.25282398 POV 18 39035105700 Census Tract 1057, Cuyahoga County, Ohio 1059 3084 757 2327 0.245460441 NONMIN 1446 352 1094 0.245430152 NONLOW 505 585 0.2454317618 POV 1059 585 0.2454317618 POV 1059 585 0.2454517618 POV 1059 585 0.2454317618 POV 1059 585 0.2454517618 POV 1059 585 0.2454517618 POV 1059 585 0.24545041 NONMIN 1446 352 1094 0.2454310152 NONLOW 505 585 0.2454317618 POV 1059 585 0.24545041 NONMIN 1446 352 1094 0.245450152 NONLOW 505 585 0.2454517618 POV 1059 585 0.24545041 NONMIN 1446 352 1094 0.245450152 NONLOW 5	71 39035187104 Census Tract 1871.04, Cuyahoga County, Of	ilo 1871.04											
74 3903517403 Census Tract 1741.03, Cuyahoga County, Ohio 1741.03 2573 129 2444 0.050136028 NONMIN 1137 221 916 0.194371152 NONLOW 2786 1496 0.518870567 POV 75 39035174104 Census Tract 1741.04, Cuyahoga County, Ohio 1741.07 3863 297 3566 0.075883251 NONMIN 1634 176 1458 0.107711138 NONLOW 2438 1095 0.449136638 POV 77 39035174204 Census Tract 1741.07, Cuyahoga County, Ohio 1742.04 3681 418 3263 0.113556099 NONMIN 1374 117 1257 0.085152838 NONLOW 1470 490 0.333333333 POV 78 39035174205 Census Tract 1742.05, Cuyahoga County, Ohio 1742.05 4951 1150 3801 0.232275308 NONMIN 2223 390 1833 0.175438596 NONLOW 2438 1742.05 Cuyahoga County, Ohio 1742.06 2864 1353 1511 0.472416201 MIN 122 204 918 0.181818182 NONLOW 3452 892 0.258400927 POV 80 39035174207 Census Tract 1742.07, Cuyahoga County, Ohio 1742.07 3045 560 2485 0.183908046 NONMIN 1231 251 980 0.203892569 NONLOW 5641 1518 0.25901223 POV 81 39035105602 Census Tract 1742.07, Cuyahoga County, Ohio 1742.07 3045 560 2485 0.183908046 NONMIN 1231 251 980 0.203892569 NONLOW 5641 1518 0.25901223 POV 81 39035105602 Census Tract 1742.07, Cuyahoga County, Ohio 1742.07 3045 560 2485 0.183908046 NONMIN 1231 251 980 0.203892569 NONLOW 5641 1518 0.25901223 POV 82 39035105602 Census Tract 1055, Cuyahoga County, Ohio 1054 2550 4705 4004 2166 1838 0.54095041 MIN 1121 571 550 0.503356537 LOW 2585 678 0.25232398 POV 83 39035105700 Census Tract 1055, Cuyahoga County, Ohio 1057 4004 2166 1838 0.54095041 MIN 1204 1524 1054 0.243430152 NONLOW 1809 338 0.18684356 POV 84 39035105700 Census Tract 1059, Cuyahoga County, Ohio 1059 500 4404171618 POV 1440 1440 1440 1440 1440 1440 1440 144													
75 39035174104 Census Tract 1741.04, Cuyahoga County, Ohio 1741.04 2376 166 2210 0.05986532 NONMIN 823 113 710 0.137302552 NONLOW 1645 428 0.260182371 POV 76 39035174107 Census Tract 1742.04, Cuyahoga County, Ohio 1742.07 3863 297 3566 0.075883251 NONMIN 1634 176 1458 0.167711138 NONLOW 2438 1095 0.449138333 POV 77 39035174204 Census Tract 1742.04, Cuyahoga County, Ohio 1742.05 4961 1150 3801 0.232276308 NONMIN 2223 390 1833 0.175438596 NONLOW 2520 969 0.38452381 POV 78 39035174205 Census Tract 1742.05, Cuyahoga County, Ohio 1742.05 4951 1150 3801 0.232276308 NONMIN 2223 390 1833 0.175438596 NONLOW 2520 969 0.38452381 POV 80 39035174207 Census Tract 1742.05, Cuyahoga County, Ohio 1742.07 4951 1150 3801 0.232276308 NONMIN 1122 204 918 0.181818182 NONLOW 3452 892 0.258400227 POV 80 39035174207 Census Tract 1742.07, Cuyahoga County, Ohio 1742.07 3045 560 2485 0.1839080940 NONMIN 1221 251 980 0.2033893259 NONLOW 5451 1510 0.25840027 POV 81 39035105400 Census Tract 1054, Cuyahoga County, Ohio 1054 3195 2253 942 0.705164319 MIN 1278 717 661 0.520319303 LOW 2340 562 0.24017094 POV 81 39035105602 Census Tract 1054, Cuyahoga County, Ohio 1057 4004 2166 1838 0.54095004 MIN 1211 571 550 0.50336537 LOW 2585 678 0.262282398 POV 81 39035105700 Census Tract 1057, Cuyahoga County, Ohio 1057 4004 2166 1838 0.54095004 MIN 2204 1180 0.4645098 LOW 1809 338 0.18684356 POV 184 39035105700 Census Tract 1059, Cuyahoga County, Ohio 1059 3084 757 2327 0.245460441 NONMIN 1446 352 1094 0.245430152 NONLOW 505 505 505 505 505 505 505 505 505 50													
75 39035174107 Census Tract 174.107, Cuyahoga County, Ohio 1741.07 3853 297 3565 0.075683251 NOMMIN 1634 176 1458 0.107711138 NONLOW 2438 105 0.449136538 POV 77 39035174205 Census Tract 1742.05, Cuyahoga County, Ohio 1742.05 4951 1150 3801 0.232275308 NOMMIN 2223 390 1833 0.175438596 NONLOW 250 959 0.333333333 POV 78 39035174205 Census Tract 1742.05, Cuyahoga County, Ohio 1742.05 2854 1353 1511 0.472415201 MIN 1122 204 918 0.181818182 NONLOW 3452 892 0.258400927 POV 80 39035174207 Census Tract 1742.07, Cuyahoga County, Ohio 1742.07 3045 560 2485 0.183908046 NONMIN 1231 251 980 0.203899269 NONLOW 5641 1518 0.258400927 POV 81 39035105400 Census Tract 1054, Cuyahoga County, Ohio 1054 3195 2253 942 0.705154319 MIN 1378 717 661 0.520319303 LOW 2340 562 0.24017054 POV 82 39035105602 Census Tract 1055, Cuyahoga County, Ohio 1057 4004 2166 1838 0.540959041 MIN 1221 571 550 0.509365637 LOW 2585 678 0.25223298 POV 84 39035105700 Census Tract 1057, Cuyahoga County, Ohio 1057 4004 2166 1838 0.540959041 MIN 1220 1034 1034 1034 1034 1035 0.04456098 LOW 1809 338 0.18684356 POV 84 39035105500 Census Tract 1059, Cuyahoga County, Ohio 1059 3084 757 2327 0.244546041 NONMIN 1446 355 1094 0.244340152 NONLOW 2015 855 0.449171618 POV 1059 1059 1059 1059 1059 1059 1059 1059													
77 39035174204 Census Tract 1742.04, Cuyshoga County, Ohio 1742.04 3681 418 3263 0.113556099 NONMIN 1374 117 1257 0.085152838 NONLOW 1470 490 0.333333333 POV 78 39035174205 Census Tract 1742.05, Cuyshoga County, Ohio 1742.05 4951 1150 3801 0.232276308 NONMIN 2223 390 1833 0.175438596 NONLOW 250 969 0.38452381 POV 79 39035174205 Census Tract 1742.05, Cuyshoga County, Ohio 1742.07 2664 1253 1511 0.472416201 MIN 122 204 918 0.181818182 NONLOW 3452 892 0.285400927 POV 80 39035174207 Census Tract 1742.07, Cuyshoga County, Ohio 1742.07 3045 560 2485 0.183908046 NONMIN 1221 251 980 0.203899269 NONLOW 5641 1518 0.289101223 POV 81 3903510500 Census Tract 1054, Cuyshoga County, Ohio 1054 2253 942 0.7051646319 MIN 1378 717 561 0.5039365937 LOW 2590 0.20389303 LOW 259													
78 39035174205 Census Tract 1742.05, Cuyahoga County, Ohio 1742.05 4951 1150 3801 0.232276308 NONMIN 2223 390 1833 0.175438596 NONLOW 2520 969 0.38452381 POV 79 39035174206 Census Tract 1742.07, Cuyahoga County, Ohio 1742.05 2864 1353 1511 0.472416201 MIN 1122 204 918 0.181818182 NONLOW 3452 892 0.288400227 POV 80 39035174207 Census Tract 1742.07, Cuyahoga County, Ohio 1742.07 3045 560 2485 0.183903064 NONMIN 1231 251 980 0.203899259 NONLOW 5541 819 0.288400227 POV 81 39035105400 Census Tract 1054, Cuyahoga County, Ohio 1054 3195 2253 942 0.705164319 MIN 1378 717 661 0.520319303 LOW 2340 562 0.24017094 POV 82 39035105602 Census Tract 1055, Cuyahoga County, Ohio 1056.02 2630 1764 866 0.570722433 MIN 1121 571 550 0.50336637 LOW 2585 678 0.26223399 POV 83 39035105700 Census Tract 1057, Cuyahoga County, Ohio 1057 4004 2166 1838 0.54095901 MIN 2204 1190 0.4454098 LOW 1809 338 0.18684355 POV 84 39035105900 Census Tract 1059, Cuyahoga County, Ohio 1059 3084 757 2327 0.245460441 NONMIN 1446 352 1094 0.243431052 NONLOW 2015 855 0.443417618 POV													
80 39035174207 Census Tract 1742.07, Cuyahoga County, Ohlo 1742.07 3045 560 2485 0.183908046 NONMIN 1231 251 980 0.203899269 NONLOW 5641 1518 0.269101223 POV 81 39035105400 Census Tract 1054, Cuyahoga County, Ohlo 1054 3195 2253 942 0.705164319 MIN 1378 717 661 0.520319303 LOW 2340 562 0.4017094 POV 82 39035105602 Census Tract 1056, C.Cuyahoga County, Ohlo 1056.02 2630 1764 866 0.570722433 MIN 1121 571 550 0.50936637 LOW 2585 678 0.62282398 POV 83 39035105700 Census Tract 1057, Cuyahoga County, Ohlo 1057 4004 2166 1838 0.540959041 MIN 2204 1024 1180 0.4545098 LOW 1809 338 0.18684355 POV 84 39035105900 Census Tract 1059, Cuyahoga County, Ohlo 1059 3084 757 2327 0.245460441 NONMIN 1446 352 1094 0.243430152 NONLOW 2015 855 0.424317618 POV	78 39035174205 Census Tract 1742.05, Cuyahoga County, Of	ilo 1742.05				0.232276308 NONMIN				0.175438596 NONLOW		969	0.38452381 POV
81 39035105400 Census Tract 1054, Cuyahoga County, Ohio 1054 3195 2253 942 0.705164319 MIN 1378 717 661 0.520319303 LOW 2340 562 0.24017094 POV 82 39035105602 Census Tract 1056, Cuyahoga County, Ohio 1056.02 2630 1764 866 0.570722433 MIN 1121 571 550 0.509365637 LOW 2585 678 0.52232398 POV 83 39035105700 Census Tract 1057, Cuyahoga County, Ohio 1057 4004 2166 1838 0.54095904 MIN 2204 1180 0.4545098 LOW 1809 338 0.18684355 POV 84 39035105900 Census Tract 1059, Cuyahoga County, Ohio 1059 3084 757 2327 0.245460441 NONMIN 1446 352 1094 0.2494310152 NONLOW 2015 855 0.424317618 POV													
8.2 39035105602 Census Tract 1055, Cuyahoga County, Ohio 1056.02 2530 1754 856 0.570722433 MIN 1121 571 550 0.509356537 LOW 2585 578 0.25232398 POV 83 39035105700 Census Tract 1057, Cuyahoga County, Ohio 1057 4004 2166 1838 0.54095041 MIN 2204 1024 1180 0.4545098 LOW 1809 338 0.18684356 POV 84 39035105900 Census Tract 1059, Cuyahoga County, Ohio 1059 3084 757 2327 0.245450441 NONMIN 1446 352 1094 0.249430152 NONLOW 2015 855 0.4294717618 POV													
83 39035105700 Census Tract 1057, Cuyahoga County, Ohio 1057 4004 2166 1838 0.54055041 MIN 2204 1024 1180 0.4645098 LOW 1809 338 0.18684356 POV 84 39035105900 Census Tract 1059, Cuyahoga County, Ohio 1059 3084 757 2327 0.245460441 NONMIN 1446 352 1094 0.243430152 NONLOW 2015 855 0.424317618 POV													
84 39035105900 Census Tract 1059, Cuyahoga County, Ohlo 1059 3084 757 2327 0.245460441 NONMIN 1446 352 1094 0.243430152 NONLOW 2015 855 0.424317618 POV													
			3701	1806	1895		1700		1318		2589		

			4040	0.00			474			4000	
86 39035106200 Census Tract 1062, Cuyahoga County, Ohio	1062	4063	1843	2220	0.46380671 MIN	1579	372	1207	0.235592147 NONLOW	1828	913 0.499452954 POV
87 39035106600 Coreus Tract 1056, Cuyahoga County, Ohio	1066	3218	1298	1920 2324	0.403356122 NONMIN	1304	360	944	0.27607362 LOW	2235	988 0.441183311 POV
88 39035106900 Consus Tract 1069, Cuyahoga County, Ohio	1069	3561 6339	1237 1065	2324 5274	0.347374333 NONMIN	1852	353 259	1499 2465	0.190804752 NONLOW	1231 2796	301 0.244516853 POV
89 39035175201 Consus Tract 1752.01, Cuyahoga County, Ohio 90 39035175202 Consus Tract 1752.02, Cuyahoga County, Ohio	1752.01	3309	379	2930	0.168007572 NONMIN 0.114536114 NONMIN	2724 1438	156	1283	0.095080764 NONLOW 0.107788595 NONLOW	1393	825 0.295064378 POV 465 0.333811917 POV
91 39035176100 Consus Tract 1761, Cuyahoga County, Orio	1781	2367	188	2179	0.079425433 NONMIN	894	54	840	0.060402685 NONLOW	2269	293 0.129131778 NONPOV
92 39035176200 Consus Tract 1762, Cuyahoga County, Ohio	1762	5689	710	4979	0.12480225 NONMIN	2615	248	2367	0.094837476 NONLOW	1797	686 0.381747357 POV
93 39035177101 Consus Tract 1771.01, Cuyahoga County, Ohio	1771.01	4811	1999	2812	0.415508132 NONMIN	2152	353	1799	0.164033457 NONLOW	1785	408 0.228571429 POV
						1					
94 39035177103 Consus Tract 1771.03, Cuyahoga County, Ohio	1771.03	4429	1268	3161	0.288294875 NONMIN	1941	454	1487	0.233900052 NONLOW	2411	839 0.347988387 POV
95 39035177104 Consus Tract 1771.04, Cuyahoga County, Ohio	1771.04	3120	541	2579	0.173397436 NONMIN	1333	291	1042	0.218304578 NONLOW	1307	424 0.324407039 POV
98 39035138107 Consus Tract 1381.07, Cuyahoga County, Ohio		1953	423	1530	0.216589862 NONMIN	847	137	710	0.161747344 NONLOW	3209	545 0.18983484 NONPOV
97 39035161000 Consus Tract 1610, Cuyahoga County, Ohio	1610	1639	205	1434	0.125076266 NONMIN	727	50	677	0.068775791 NONLOW	1558	606 0.388960205 POV
98 39035177304 Consus Tract 1773.04, Cuyahoga County, Ohio		3711	1179	2532	0.317704123 NONMIN	1568	308	1260	0.196428571 NONLOW	1386	451 0.325396825 POV
99 39035178201 Consus Tract 1782.01, Cuyahoga County, Ohio		3109	440	2689	0.141524606 NONMIN	1498	341	1157	0.227636849 NONLOW	1979	880 0.434562911 POV
100 39035178204 Consus Tract 1782.04, Cuyahoga County, Ohio		5284	2679	2605	0.507002271 MIN	2281	611	1670	0.267884972 LOW	1787	558 0.312255178 POV
101 39035177302 Consus Tract 1773.02, Cuyahoga County, Ohio		2388	395	1993	0.165410385 NONMIN	1043	151	892	0.144774688 NONLOW	2169	454 0.209313047 POV
102 39035177303 Consus Tract 1773.03, Cuyahoga County, Ohio		4470	750	3720	0.167785235 NONMIN	2203	437	1766	0.198365865 NONLOW	1316	574 0.438170213 POV
103 39035177403 Consus Tract 1774.03, Cuyahoga County, Ohio		2803	391	2412	0.1394934 NONMIN	1155	194	961	0.167965368 NONLOW	1579	436 0.276124129 POV
184 39035177404 Consus Tract 1774.84, Cuyahoga County, Ohio	1774.04	3060	1836	1224	0.6 MIN	1097	206	892	0.188873291 NONLOW	2178	678 0.311294766 POV
105 39035177405 Consus Tract 1774.05, Cuyahoga County, Ohio	1774.05	4636	926	3710	0.199741156 NONMIN	1930	174	1756	0.09015544 NONLOW	2130	1044 0.490140845 POV
108 39035177406 Consus Tract 1774.08, Cuyahoga County, Ohio	1774.06	3686	419	3267	0.113673359 NONMIN	1426	75	1351	0.05259467 NONLOW	1934	389 0.201137539 POV
107 39035177501 Consus Tract 1775.01, Cuyahoga County, Ohio	1775.01	4070	341	3729	0.083783784 NONMIN	1884	373	1511	0.197983015 NONLOW	1066	356 0.333958724 POV
108 39035177503 Consus Tract 1775.03, Cuyahoga County, Ohio	1775.03	3252	378	2874	0.116236162 NONMIN	1409	169	1240	0.119943222 NONLOW	2013	890 0.44212618 POV
109 39035177504 Consus Tract 1775.04, Cuyahoga County, Ohio	1775.04	3892	279	3613	0.071685509 NONMIN	1660	227	1433	0.136746988 NONLOW	1804	611 0.338691796 POV
110 39035177505 Consus Tract 1775.05, Cuyahoga County, Ohio	1775.05	4076	364	3712	0.089303238 NONMIN	1779	234	1545	0.13153457 NONLOW	2462	529 0.214865963 POV
111 39035177604 Consus Tract 1776.04, Cuyahoga County, Ohio	1776.04	1971	210	1761	0.106544901 NONMIN	843	29	744	0.117437722 NONLOW	2297	631 0.274706138 POV
112 39035177605 Consus Tract 1776.05, Cuyahoga County, Ohio	1776.05	2736	413	2323	0.150950292 NONMIN	1026	103	923	0.100389884 NONLOW	4610	960 0.20824295 POV
113 39035180104 Consus Tract 1801.04, Cuyahoga County, Ohio		2985	2430	555	0.814070352 MIN	1602	632	970	0.394506868 LOW	1502	341 0.227030626 POV
114 39035140301 Consus Tract 1403.01, Cuyahoga County, Ohio		2344	2274	70	0.970136519 MIN	833	235	598	0.282112845 LOW	1195	435 0.364016736 POV
115 39035120702 Consus Tract 1207.02, Cuyehoga County, Ohio		1579	1578	1	0.999366688 MIN	606	221	385	0.364686469 LOW	3076	884 0.280884265 POV
116 39035183906 Consus Tract 1836.06, Cuyahoga County, Ohio		1803	1073	730	0.595119246 MIN	706	88	620	0.121813031 NONLOW	1809	548 0.302929795 POV
117 39035174203 Consus Tract 1742.03, Cuyahoga County, Ohio		2612	220	2392	0.084226646 NONMIN	1110	61	1049	0.054954955 NONLOW	1771	268 0.151326934 NONPOV
118 39035140900 Consus Tract 1409, Cuyahaga County, Ohio	1409	1982	1303	679	0.857416751 MIN	817	126	691	0.154222768 NONLOW	2443	183 0.0749079 NONPOV
119 39035188107 Consus Tract 1881.07, Cuyahoga County, Ohio		2668	2594	74	0.072283888 MIN	1227	374	853	0.304808476 LOW	2748	411 0.149563319 NONPOV
120 39035141802 Consus Tract 1418.02, Cuyehoga County, Ohio		1433	956	477	0.867131891 MIN	580	119	461	0.205172414 NONLOW	3641	473 0.129909368 NONPOV
121 39035173105 Consus Tract 1731.05, Cuyáhoga County, Ohio		2188	320	1868	0.146252285 NONMIN	893	104	789	0.116461366 NONLOW	3548	1052 0.296505073 POV
122 39035116800 Coreus Traci 1168, Cuyahoga County, Ohio	1168	2216	2226	-10 1304	1.004512635 MIN	1077	592	485	0.549875023 LOW	2730	481 0.168884469 NONPOV
123 39035106800 Census Tract 1068, Cuyahoga County, Ohio	1068	3153	1849		0.586425626 MIN	1362	561	801	0.411894273 LOW	3356	487 0.139153754 NONPOV
124 39035181203 Consus Tract 1812.03, Cuyahoga County, Ohio		2706	62	2644	0.022912047 NONMIN	1199	114	1085	0.095079233 NONLOW	2724	851 0.312408223 POV
125 39035124100 Coreus Tract 1241, Cuyahoga County, Ohio	1241	8513	4221	2292	0.848088439 MIN	2627	510	2117	0.1941378 NONLOW	2661	375 0.140924464 NONPOV
126 39035183804 Consus Tract 1838.04, Cuyahoga County, Ohio	1836.04	2198	1715	483	0.780254777 MIN	930	144	786	0.15483871 NONLOW	2478	112 0.04519774 NONPOV
127 39035194500 Census Tract 1945, Cuyahoga County, Ohio	1945	2142	239	1903	0.111577965 NONMIN	766	94	672	0.122715405 NONLOW	2422	1752 0.723369116 POV
128 39035119702 Consus Traci 1197.02, Cuyahoga County, Ohio		1307	1216	91	0.930374904 MIN	697	315	382	0.451936872 LOW	3236	879 0.271631644 POV
129 39035189109 Consus Traci 1891.09, Cuyahoga County, Ohio		3669	560	3109	0.152630144 NONMIN	1541	200	1341	0.129785853 NONLOW	6513	1761 0.270382312 POV
130 39035160300 Consus Tract 1603, Cuyahoga County, Ohio	1603	1696	200	1496	0.117924528 NONMIN	869	128	741	0.147295742 NONLOW	2260	394 0.174336283 POV
131 39035140302 Consus Tract 1403.02, Cuyahoga County, Ohio	1403.02	2284	1717	587	0.751751313 MIN	1028	287	741	0.279182879 LOW	1470	225 0.153061224 NONPOV
132 39035178206 Consus Tract 1782.05, Cuyahoga County, Ohio	1782.06	2630	533	2097	0.202681597 NONMIN	1161	209	952	0.180017227 NONLOW	4385	719 0.163968073 NONPOV
133 39035106500 Consus Tract 1065, Cuyahoga County, Ohio	1065	2615	1181	1434	0.451625239 MIN	1152	283	889	0.245659722 NONLOW	3964	1082 0.272956809 POV
134 39035177201 Consus Tract 1772.01, Cuyahoga County, Ohio	1772.01	3765	554	3211	0.147144754 NONMIN	1496	245	1251	0.163770063 NONLOW	3911	1193 0.305037075 POV
135 39035118800 Coreus Tract 1188, Cuyahoga County, Ohio	1188	2657	1179	1478	0.443733534 NONMIN	1571	927	644	0.590070019 LOW	2609	739 0.283250287 POV
136 39035120800 Census Tract 1206, Cuyahoga County, Ohio	1206	2169	2205	-36	1.01659751 MIN	1031	419	612	0.406401552 LOW	2945	603 0.20475382 POV
137 39035171206 Census Tract 1712.06, Cuyahoga County, Ohio	1712.06	2076	792	1284	0.38150289 NONMIN	1023	214	809	0.209188861 NONLOW	4295	141 0.032828871 NONPOV
138 39035140100 Coreus Tract 1401, Cuyahoga County, Ohio	1401	1400	1095	305	0.782142857 MIN	573	110	463	0.191972077 NONLOW	4172	100 0.023969319 NONPOV
139 39035141700 Census Tract 1417, Cuyahoga County, Ohio	1417	1439	372	1067	0.258512856 NONMIN	613	26	587	0.042414358 NONLOW	3593	121 0.033676593 NONPOV
140 39035178205 Consus Tract 1782.05, Cuyahoga County, Ohio	1782.05	1885	330	1535	0.1769437 NONMIN	691	72	619	0.104196816 NONLOW	3025	71 0.023471074 NONPOV
141 39035160802 Consus Tract 1806.02, Cuyahoga County, Ohio	1606.02	3074	1395	1679	0.453806116 MIN	1519	336	1183	0.221198157 NONLOW	4267	155 0.036325287 NONPOV
142 39035171104 Consus Tract 1711.04, Cuyahoga County, Ohio	1711.04	5119	4677	442	0.913655011 MIN	1987	541	1446	0.272269753 LOW	3889	206 0.052969915 NONPOV
143 39035185203 Consus Tract 1852.03, Cuyahoga County, Ohio	1852.03	3653	1321	2332	0.361620586 NONMIN	1344	218	1126	0.162202381 NONLOW	2701	189 0.062589419 NONPOV
144 39035105500 Census Tract 1055, Cuyahoga County, Ohio	1055	2154	1898	256	0.881151346 MIN	878	501	377	0.570615034 LOW	4243	596 0.140466651 NONPOV
145 39035119402 Consus Tract 1194.02, Cuyahoga County, Ohio		1393	1381	12	0.991385499 MIN	742	387	355	0.521583342 LOW	3377	434 0.128516435 NONPOV
146 39035140702 Consus Tract 1407.02, Cuyahoga County, Ohio		2052	1541	511	0.750974659 MIN	793	317	476	0.399747793 LOW	3120	180 0.051282051 NONPOV
147 59035152703 Consus Tract 1527.03, Cuyahoga County, Ohio		1635	989	646	0.804892988 MIN	719	112	607	0.155771905 NONLOW	1804	346 0.191796009 POV
148 39035101300 Coreus Tract 1013, Cuyahoga County, Ohio	1013	1798	1018	780	0.56618465 MIN	972	383	589	0.394032922 LOW	3183	488 0.153314483 NONPOV
									0.105857445 NONLOW		606 0.252184769 POV
149 39035182105 Consus Tract 1821.05, Cuyahoga County, Ohio	1821.05	3512	103	3409	0.029328018 NONMIN	1417	150	1267	U.1USGS1445 NUNLUN	2403	000 0.202 104100 1-01
149 39035182105 Consus Tract 1821.05, Cuyehoga County, Ohio		3512 1835		3409	0.029328018 NONMIN 0.98746594 MIN		150 268	1267	0.411042945 LOW		145 0.099451303 NONPOV
149 39035182105 Consus Tract 1821.05, Cuyahoga County, Ohio 150 39035121401 Consus Tract 1214.01, Cuyahoga County, Ohio			1812		0.98746594 MIN	652		384	0.411042945 LOW	1458 3068	145 0.099451303 NONPOV
149 39035182105 Consus Tract 1821.05, Cuyehoga County, Ohio	1214.01 1239	1835 3334	1812 1418	23	0.98746594 MIN 0.425314937 NONMIN	652 1316	268 368	384 948		1458 3068	145 0.099451303 NONPOV 42 0.0135897 NONPOV
149 39035182105 Correst Tract 1821.05, Cayahoga County, Ohio 150 39035121401 Correst Tract 1214.01, Cayahoga County, Ohio 151 39035123900 Correst Tract 1239, Cayahoga County, Ohio 152 3903512100 Correst Tract 1211, Cayahoga County, Ohio	1214.01	1835 3334 1392	1812 1418 1377	23 1916 15	0.98746594 MIN	652 1316 832	268 368 656	384 948 176	0.411042945 LOW 0.279635258 LOW	1458 3068 3606	145 0.099451303 NONPOV 42 0.0138897 NONPOV 548 0.151988941 NONPOV
149 59035182105 Coreas Tract 1821.05, Cayahoga Courty, Ohio 150 39035121401 Coreas Tract 1214.01, Cayahoga Courty, Ohio 151 39035123900 Coreas Tract 1239, Cayahoga Courty, Ohio 152 39035112100 Coreas Tract 1121, Cayahoga Courty, Ohio 153 39035123502 Coreas Tract 1235.02, Cayahoga Courty, Ohio	1214.01 1239 1121 1235.02	1835 3334 1392 2730	1812 1418 1377 1162	23 1916	0.98746594 MIN 0.425314937 NONMIN 0.989224138 MIN 0.425641028 NONMIN	652 1316 832 1403	268 368	384 948 176 891	0.411042945 LOW 0.279835258 LOW 0.788481538 LOW	1458 3068 3606 2196	145 0.099451303 NONPOV 42 0.0135897 NONPOV
149 30035182105 Cerrisis Traici 1821.05, Cuywhoga County, Ohio 150 30035121401 Cerrisis Traici 1214.01, Cuywhoga County, Ohio 151 30035123900 Cerrisis Traici 1229, Cuywhoga County, Ohio 152 300351212100 Cerrisis Traici 1221, Cuywhoga County, Ohio 153 30035123502 Cerrisis Traici 1235.02, Cuywhoga County, Ohio 154 3003500402 Cerrisis Traici 1024.02, Cuywhoga County, Ohio 154 3003500402 Cerrisis Traici 1024.02, Cuywhoga County, Ohio	1214.01 1239 1121 1235.02 1024.02	1835 3334 1392 2730 3442	1812 1418 1377	23 1916 15 1568 604	0.98748694 MIN 0.425314937 NONMIN 0.989224138 MIN 0.425641026 NONMIN 0.824520628 MIN	652 1316 832 1403 1196	268 368 656 512 450	384 948 176	0.411042945 LDW 0.279635258 LDW 0.768461538 LDW 0.364932288 LDW 0.376254181 LDW	1458 3068 3606 2196 3396	145 0.039451303 NONPOV 42 0.0138897 NONPOV 548 0.151988941 NONPOV 121 0.055100182 NONPOV 472 0.139027982 NONPOV
149 39035182105 Cerreas Tract 1821.05, Cayahoga County, Ohio 150 3903512401 Cerreas Tract 1214.01, Cayahoga County, Ohio 151 39035123900 Cerreas Tract 1214.01, Cayahoga County, Ohio 152 3903512100 Cerreas Tract 1121, Cayahoga County, Ohio 153 39035123502 Cerreas Tract 1250.02, Cayahoga County, Ohio 154 3903512502 Cerreas Tract 1250.02, Cayahoga County, Ohio 155 39035185102 Cerreas Tract 1551.02, Cayahoga County, Ohio 155 39035185102 Cerreas Tract 1551.02, Cayahoga County, Ohio	1214.01 1239 1121 1235.02 1024.02 1551.02	1835 3334 1392 2730 3442 2992	1812 1418 1377 1162 2838 110	23 1916 15 1568 604 2882	0.98746594 MIN 0.426314937 NONMIN 0.989224138 MIN 0.425641026 NONMIN 0.824520628 MIN 0.036764706 NONMIN	652 1316 832 1403 1198 1224	268 368 656 512 450 78	384 948 176 891 746 1146	0.411042945 LDW 0.279935258 LDW 0.788461538 LDW 0.36493288 LDW 0.379254181 LDW 0.08372549 NONLOW	1458 3068 3606 2196 3396 2548	145 0.098451303 NONPOV 42 0.0138897 NONPOV 548 0.15198941 NONPOV 121 0.055100182 NONPOV 472 0.139027982 NONPOV 489 0.184065934 POV
149 20035182105 Ceress Tract 1821.05, Cayahoga County, Chio 150 20035121401 Ceress Tract 1214.01, Cayahoga County, Chio 151 30035123900 Ceress Tract 1219, Cayahoga County, Chio 152 2003512100 Ceress Tract 1121, Cayahoga County, Chio 153 20035125102 Ceress Tract 1258.02, Cayahoga County, Chio 154 20035102402 Ceress Tract 1024.02, Cayahoga County, Chio 155 20035105102 Ceress Tract 1551.02, Cayahoga County, Chio 156 2003517606 Ceress Tract 1778.05, Cayahoga County, Chio	1214.01 1239 1121 1235.02 1024.02 1551.02 1776.06	1835 3334 1392 2730 3442 2992 3513	1812 1418 1377 1162 2838 110 942	23 1916 15 1568 604 2882 2571	0.98746894 MIN 0.425314937 NONMIN 0.892241938 MIN 0.425641028 NONMIN 0.226420628 MIN 0.38784706 NONMIN 0.288146883 NONMIN	652 1316 832 1403 1198 1224 1502	268 368 656 512 450 78 264	384 948 176 891 746 1146 1238	0.411042945 LDW 0.279635298 LDW 0.384951538 LDW 0.384932288 LDW 0.379254181 LDW 0.175765646 NONLOW 0.175765646 NONLOW	1458 3058 3606 2196 3395 2548 2316	145 0.099451903 NONPOV 42 0.0198897 NONPOV 548 0.15198941 NONPOV 121 0.055100182 NONPOV 472 0.139027982 NONPOV 489 0.134065934 POV 203 0.087851123 NONPOV
149 30035182105 Cerrais Tract 1821.05, Cayahoga County, Ohio 150 30035121401 Cerrais Tract 1214.01, Cayahoga County, Ohio 151 30035123900 Cerrais Tract 1214.01, Cayahoga County, Ohio 152 300351212100 Cerrais Tract 1211, Cayahoga County, Ohio 153 3003512500 Cerrais Tract 1235.02, Cayahoga County, Ohio 154 30035102002 Cerrais Tract 1256.02, Cayahoga County, Ohio 155 30035156102 Cerrais Tract 1551.02, Cayahoga County, Ohio 156 30035177607 Cerrais Tract 1776.05, Cayahoga County, Ohio 157 3003577607 Cerrais Tract 1776.05, Cayahoga County, Ohio 157 3003577607 Cerrais Tract 1776.05, Cayahoga County, Ohio	1214.01 1239 1121 1235.02 1024.02 1551.02 1776.06 1776.07	1835 3334 1392 2730 3442 2992 3513 3821	1812 1418 1377 1162 2838 110 942 593	23 1916 15 1568 604 2882 2571 3228	0.88748594 MIN 0.425314937 NONMIN 0.88524158 MIN 0.425541028 NONMIN 0.82452028 MIN 0.036784708 NONMIN 0.1851848853 NONMIN 0.185184975 NOMIN	652 1316 832 1403 1198 1224 1502 1643	268 368 656 512 450 78 264 443	384 948 176 891 746 1146 1238 1200	0.411042945 LDW 0.279635298 LDW 0.788481538 LDW 0.384932298 LDW 0.376254181 LDW 0.05372549 NONLOW 0.175765948 NONLOW 0.299628728 LDW	1458 3058 3606 2196 3395 2548 2316 4215	145 0.099451303 NONPOV 42 0.0138897 NONPOV 548 0.15188941 NONPOV 121 0.055100142 NONPOV 472 0.139027982 NONPOV 489 0.144085934 POV 20 0.034199288 NONPOV 102 0.024199288 NONPOV
149 39035182105 Cerrisis Tract 1821.05, Cuyshoga County, Ohio 150 3903512401 Cerrisis Tract 1214.01, Cuyshoga County, Ohio 151 39035123900 Cerrisis Tract 1214.01, Cuyshoga County, Ohio 152 3903512100 Cerrisis Tract 1211, Cuyshoga County, Ohio 153 39035123502 Cerrisis Tract 1235.02, Cuyshoga County, Ohio 154 390351502400 Cerrisis Tract 1024.02, Cuyshoga County, Ohio 155 39035156102 Cerrisis Tract 1024.02, Cuyshoga County, Ohio 155 3903517606 Cerrisis Tract 1776.02, Cuyshoga County, Ohio 157 39035177606 Cerrisis Tract 1776.07, Cuyshoga County, Ohio 157 3903517607 Cerrisis Tract 1776.07, Cuyshoga County, Ohio 158 39035183502 Cerrisis Tract 1835.02, Cuyshoga County, Ohio 158 39035183502 Cerrisis Tract 1835.02, Cuyshoga County, Ohio	1214.01 1239 1121 1235.02 1024.02 1551.02 1776.06 1776.07 1835.02	1835 3334 1392 2730 3442 2992 3513 3821 3494	1812 1418 1377 1162 2858 1110 242 593 1320	23 1916 15 1588 604 2882 2571 3228 2174	0.98746594 MIN 0.425514937 NOMMIN 0.89529138 MIN 0.425641028 NOMMIN 0.824520628 MIN 0.38764706 NOMMIN 0.26146853 NOMMIN 0.76519479 NOMMIN 0.377790498 NOMMIN	652 1316 832 1403 1198 1224 1502 1643 1515	268 368 656 512 450 78 264 443	384 948 176 891 746 1146 1238 1200 1285	0.411042945 LOW 0.279635298 LOW 0.788451938 LOW 0.364932295 LOW 0.376254181 LOW 0.16572549 NONLOW 0.175765846 NONLOW 0.165815162 NONLOW	1458 3068 3808 2198 3395 2548 2316 4215 5153	145 0.099451303 NONPOV 42 0.0196837 NONPOV 548 0.15196941 NONPOV 121 0.055100142 NONPOV 472 0.139027982 NONPOV 469 0.134065034 POV 203 0.037651123 NONPOV 102 0.02419228 NONPOV 365 0.070832625 NONPOV
149 30035182105 Cerrisis Tract 1821.05, Cayahoga County, Chio 150 30035121401 Cerrisis Tract 1214.01, Cayahoga County, Chio 151 30035123900 Cerrisis Tract 1219, Cayahoga County, Chio 152 3003512300 Cerrisis Tract 1229, Cayahoga County, Chio 153 3003512300 Cerrisis Tract 1225.02, Cayahoga County, Chio 154 30035102402 Cerrisis Tract 1024.02, Cayahoga County, Chio 155 3003515102 Cerrisis Tract 1551.02, Cayahoga County, Chio 156 3003517607 Cerrisis Tract 1776.05, Cayahoga County, Chio 157 30035177607 Cerrisis Tract 1776.05, Cayahoga County, Chio 159 3003512502 Cerrisis Tract 1776.07, Cayahoga County, Chio 159 30035120502 Cerrisis Tract 1836.02, Cayahoga County, Chio 159 3003512502 Cerrisis Tract 1836.02, Cayahoga County, Chio 159 3003512502 Cerrisis Tract 1836.03, Cayahoga County, Chio	1214.01 1239 1121 1235.02 1024.02 1551.02 1776.06 1776.07 1835.02	1835 3334 1392 2730 3442 2992 3513 3521 3494 1349	1812 1418 1377 1162 2838 110 942 593 1320 1290	23 1916 15 1563 604 2882 2571 3228 2174 59	0.98746894 MIN 0.425514937 NONMIN 0.425641028 MIN 0.425641028 NONMIN 0.256450628 MIN 0.36764766 NONMIN 0.268146863 NONMIN 0.365194925 NONMIN 0.357194948 NONMIN 0.956263699 MIN	652 1316 832 1403 1198 1224 1502 1643 1515 632	268 368 656 512 450 78 264 443 230 88	384 948 176 891 748 1146 1238 1200 1285 444	0.411042945 LDW 0.279635298 LDW 0.38495158 LDW 0.384932288 LDW 0.379294181 LDW 0.175785849 NONLOW 0.175785846 NONLOW 0.289628728 LDW 0.15181512 NONLOW 0.165413514 NONLOW	1458 3068 3606 2196 3395 2548 2316 4215 5153 1692	145 0.099451903 NONPOV 42 0.0136897 NONPOV 546 0.15196941 NONPOV 121 0.055100182 NONPOV 472 0.139027982 NONPOV 469 0.134065934 POV 203 0.087651123 NONPOV 102 0.024198288 NONPOV 12 0.007082759 NONPOV 12 0.007082759 NONPOV
149 30035182106 Ceress Tract 1821.05, Cayshoga County, Ohio 150 30035121401 Ceress Tract 1214.01, Cayshoga County, Ohio 151 30035123900 Ceress Tract 1214.01, Cayshoga County, Ohio 152 30035121200 Ceress Tract 1210, Cayshoga County, Ohio 153 3003512500 Ceress Tract 1235.02, Cayshoga County, Ohio 154 300351020 Ceress Tract 1250.02, Cayshoga County, Ohio 155 30035156102 Ceress Tract 1551.02, Cayshoga County, Ohio 156 30035177607 Ceress Tract 1750.05, Cayshoga County, Ohio 157 30035177607 Ceress Tract 1750.05, Cayshoga County, Ohio 159 30035183603 Ceress Tract 1850.02, Cayshoga County, Ohio 159 30035183003 Ceress Tract 1850.03, Cayshoga County, Ohio 159 30035183103 Ceress Tract 1850.03, Cayshoga County, Ohio	1214.01 1239 1121 1235.02 1624.02 1551.02 1776.08 1776.07 1835.02 1836.03 1841.03	1835 3334 1392 2730 3442 2992 3513 3821 3494 1349 4597	1812 1418 1377 1162 2838 110 942 593 1320 1280 1173	23 1916 15 1568 604 2882 2571 3228 2174 59	C.82746594 MIN 0.425314937 NONMIN 0.425541025 NONMIN 0.425541025 NONMIN 0.62452025 MIN 0.036784706 NONMIN 0.036784706 NONMIN 0.377790408 NONMIN 0.377790408 NONMIN 0.377790408 NONMIN 0.3254460 NONMIN	852 1316 852 1403 1198 1224 1502 1643 1515 532 1610	268 368 656 512 450 78 264 443 230 88	384 948 176 891 746 1146 1238 1200 1285 444 1493	0.411042945 LOW 0.279635298 LOW 0.788451538 LOW 0.384952298 LOW 0.05372549 NONLOW 0.175765648 NONLOW 0.175765648 NONLOW 0.151815182 NONLOW 0.151815182 NONLOW 0.15841534 NONLOW	1458 3068 3806 2196 3395 2548 2316 4215 5153 1692 5833	145 0.099451303 NONPOV 42 0.0198927 NONPOV 548 0.151898941 NONPOV 121 0.055100162 NONPOV 479 0.1580025982 NONPOV 489 0.184065934 POV 203 0.057651123 NONPOV 102 0.0274932288 NONPOV 365 0.070832525 NONPOV 12 0.007682159 NONPOV 12 0.007682199 NONPOV 12 0.007682199 NONPOV 12 0.007682199 NONPOV 12 0.007682199 NONPOV 12 0.015600621 NONPOV
149 30035182105 Cereas Fract 1821.05, Cayahoga County, Chio 150 30035121401 Cereas Fract 1214.01, Cayahoga County, Chio 151 30035123900 Careas Fract 1219, Cayahoga County, Chio 152 300351212100 Cereas Fract 1221, Cayahoga County, Chio 153 30035125302 Cereas Fract 1225.02, Cayahoga County, Chio 154 3003510400 Cereas Fract 1024.02, Cayahoga County, Chio 155 30035105102 Cereas Fract 1024.02, Cayahoga County, Chio 156 30035177607 Cereas Fract 1778.05, Cayahoga County, Chio 157 30035177607 Cereas Fract 1778.05, Cayahoga County, Chio 158 3003513500 Cereas Fract 1778.07, Cayahoga County, Chio 159 3003518300 Cereas Fract 185.02, Cayahoga County, Chio 150 30035184103 Cereas Fract 1841.03, Cayahoga County, Chio 150 30035184103 Cereas Fract 1841.03, Cayahoga County, Chio 150 30035184103 Cereas Fract 1841.03, Cayahoga County, Chio 150 30035175105 Cereas Fract 1841.03, Cayahoga County, Chio 150 30035175105 Cereas Fract 1841.03, Cayahoga County, Chio 150 30035175105 Cereas Fract 1841.03, Cayahoga County, Chio 151 30035175105 Cereas Fract 1841.03	1214.01 1239 1121 1235.02 1624.02 1551.02 1776.06 1776.07 1835.02 1841.03 1751.05	1835 3334 1392 2730 3442 2992 3513 3821 3494 1349 4397 4656	1812 1418 1377 1562 2838 110 942 593 1320 1280 1173 248	23 1916 15 1568 604 2882 2571 3228 2174 59 3724 4403	0.98746594 MIN 0.425514937 NONMIN 0.425514937 NONMIN 0.425641028 NONMIN 0.824520628 MIN 0.38784706 NONMIN 0.38784706 NONMIN 0.787190496 NONMIN 0.977790496 NONMIN 0.978263899 MIN 0.239534409 NONMIN 0.35354406 NONMIN	852 1316 852 1403 1198 1224 1502 1643 1515 532 1610 1803	268 368 656 612 450 78 264 443 230 58 117	384 945 176 891 746 1146 1238 1200 1285 444 1493 1686	0.411042945 LOW 0.279635298 LOW 0.788467538 LOW 0.378254181 LOW 0.05372549 LOW 0.15372549 NONLOW 0.15372549 NONLOW 0.299628728 LOW 0.151815182 NONLOW 0.151815182 NONLOW 0.072670807 NONLOW 0.072670807 NONLOW	1458 3068 3606 2196 3395 2548 2316 4215 5153 1692 5833 6259	145 0.099481303 NONPOV 42 0.0138897 NONPOV 548 0.151889841 NONPOV 121 0.055100182 NONPOV 472 0.139027982 NONPOV 489 0.144085934 POV 203 0.087851123 NONPOV 102 0.024189288 NONPOV 103 0.070832525 NONPOV 12 0.070832525 NONPOV 91 0.015800891 NONPOV 93 0.005891948 NONPOV 93 0.005891948 NONPOV
149 30035182105 Cerrisis Triect 1821.05, Cayshoga County, Chio 150 3003512401 Cerrisis Triect 1214.01, Cayshoga County, Chio 151 30035123900 Cerrisis Triect 1219, Cayshoga County, Chio 152 30035123900 Cerrisis Triect 1229, Cayshoga County, Chio 153 3003512300 Cerrisis Triect 1225.02, Cayshoga County, Chio 154 30035102402 Cerrisis Triect 1225.02, Cayshoga County, Chio 155 30035156102 Cerrisis Triect 1551.02, Cayshoga County, Chio 156 3003517606 Cerrisis Triect 1776.05, Cayshoga County, Chio 157 30035102402 Cerrisis Triect 1776.07, Cayshoga County, Chio 158 30035183602 Cerrisis Triect 1836.02, Cayshoga County, Chio 159 30035184103 Cerrisis Triect 1836.03, Cayshoga County, Chio 160 30035184103 Cerrisis Triect 1841.03, Cayshoga County, Chio 161 30035175106 Cerrisis Triect 1841.03, Cayshoga County, Chio 162 30035175106 Cerrisis Triect 1751.05, Cayshoga County, Chio	1214.01 1239 1121 1235.02 1024.02 1551.02 1776.08 1776.07 1835.02 1836.03 1841.03 1751.06	1835 3334 1392 2730 3442 2992 3513 3821 3494 1349 4997 4656 2839	1812 1418 1377 1162 2338 110 942 593 1320 1290 1173 248 57	23 1916 15 1565 604 2882 2571 3228 2174 59 3724 4408 2582	0.00746594 MIN 0.425314937 NONMIN 0.62524138 MIN 0.425541028 NONMIN 0.0265262028 MIN 0.036784708 NONMIN 0.185194975 NONMIN 0.377790488 NONMIN 0.95053939 MIN 0.235284805 NONMIN 0.021592091 NONMIN 0.021592091 NONMIN	852 1316 852 1403 1598 1224 1502 1643 1515 532 1610 1800 980	268 368 656 512 450 78 264 443 230 58 117 117 63	384 945 176 891 746 1146 1238 1200 1285 444 1493 1686 927	0.411042945 LOW 0.279635298 LOW 0.78846158 LOW 0.364932288 LOW 0.364932288 LOW 0.175765646 NONLOW 0.175765646 NONLOW 0.175765646 NONLOW 0.161816182 NONLOW 0.162413534 NONLOW 0.07287987 NONLOW 0.054381847 NONLOW 0.0543836364 NONLOW	1458 3068 3606 2196 3396 2348 2316 4215 5153 1692 5833 6259 2993	145 0.099451303 NONPOV 42 0.0139897 NONPOV 42 0.0139897 NONPOV 121 0.055100182 NONPOV 472 0.139027982 NONPOV 489 0.14406934 POV 203 0.087851123 NONPOV 102 0.024199288 NONPOV 315 0.07032525 NONPOV 91 0.015600891 NONPOV 91 0.015600891 NONPOV 215 0.07183428 NONPOV 215 0.07183428 NONPOV
149 30035182105 Cerrais Tract 1821.05, Cayahoga County, Ohio 150 30035121401 Cerrais Tract 1214.01, Cayahoga County, Ohio 151 30035123900 Cerrais Tract 1214.01, Cayahoga County, Ohio 152 3003512100 Cerrais Tract 1230, Cayahoga County, Ohio 153 3003512502 Cerrais Tract 1231, Cayahoga County, Ohio 154 3003510200 Cerrais Tract 1250.02, Cayahoga County, Ohio 155 30035156102 Cerrais Tract 1551.02, Cayahoga County, Ohio 156 30035177607 Cerrais Tract 1750.05, Cayahoga County, Ohio 157 30035177607 Cerrais Tract 1750.05, Cayahoga County, Ohio 159 30035183103 Cerrais Tract 1850.02, Cayahoga County, Ohio 159 30035183103 Cerrais Tract 1850.02, Cayahoga County, Ohio 159 30035184103 Cerrais Tract 1850.02, Cayahoga County, Ohio 159 30035184103 Cerrais Tract 1850.02, Cayahoga County, Ohio 161 30035175105 Cerrais Tract 1751.05, Cayahoga County, Ohio 162 30035175105 Cerrais Tract 1751.05, Cayahoga County, Ohio 163 3003517202 Cerrais Tract 1771.02, Cayahoga County, Ohio 163 3003517202 Cerrais Tract 1772.02, Cayahoga County, Ohio 163 3003517202 Cerrais Tract 1772.02, Cayahoga County, Ohio	1214.01 1239 1121 1235.02 1024.02 1581.02 1776.06 1776.07 1835.02 1836.03 1841.03 1751.06 1772.02	1835 3334 1392 2730 3442 2992 3513 3821 3494 4397 4656 2639 2914	1812 1418 1577 1162 2838 110 942 593 1320 1220 1173 248 57	23 1916 15 158 604 2862 2571 3228 2174 59 3724 4408 2562 2545	0.98746594 MIN  0.425514937 NONMIN  0.425541938 MIN  0.425641028 NONMIN  0.025641028 NONMIN  0.036764108 NONMIN  0.36764108 NONMIN  0.367790408 NONMIN  0.99525309 MIN  0.239534409 NONMIN  0.021599001 NONMIN  0.021599001 NONMIN  0.021599001 NONMIN  0.021599001 NONMIN  0.02159001 NONMIN  0.00000000000000000000000000000000000	852 1316 852 1403 1198 1224 1502 1643 1515 832 1610 1803 990 1248	288 368 696 512 450 78 264 443 250 68 117 117 63 281	384 948 176 891 746 1146 1238 1200 1285 444 1493 1686 927 967	0.411042945 LOW 0.278635258 LOW 0.788451538 LOW 0.584932288 LOW 0.378254181 LOW 0.15372549 NONLOW 0.15372549 NONLOW 0.151815182 NONLOW 0.151815182 NONLOW 0.072879807 NONLOW 0.058491847 NONLOW 0.058398384 NONLOW	1458 3068 3606 2096 3395 2948 2316 4215 5153 1692 5833 6259 2993 3958	145 0.099481303 NONPOV 42 0.0138897 NONPOV 548 0.15188941 NONPOV 121 0.058100162 NONPOV 472 0.139027982 NONPOV 489 0.144085934 POV 203 0.037851123 NONPOV 102 0.027495288 NONPOV 102 0.027495288 NONPOV 12 0.007682139 NONPOV 13 0.05691148 NONPOV 35 0.006891148 NONPOV 0 0.07183428 NONPOV 0 0.007183428 NONPOV
149 30035182105 Cerrais Traict 1821.05, Cayahoga County, Chio 150 30035121401 Cerrais Traict 1214.01, Cayahoga County, Chio 151 30035123900 Cerrais Traict 1214.01, Cayahoga County, Chio 152 30035123900 Cerrais Traict 1229, Cayahoga County, Chio 153 30035123900 Cerrais Traict 1225.02, Cayahoga County, Chio 154 30035102400 Cerrais Traict 1024.02, Cayahoga County, Chio 155 3003517607 Cerrais Traict 1551.02, Cayahoga County, Chio 156 3003517607 Cerrais Traict 1776.05, Cayahoga County, Chio 157 30035177607 Cerrais Traict 1776.07, Cayahoga County, Chio 159 30035125030 Cerrais Traict 1835.02, Cayahoga County, Chio 159 30035125030 Cerrais Traict 1835.02, Cayahoga County, Chio 159 30035175105 Cerrais Traict 1835.02, Cayahoga County, Chio 159 30035175105 Cerrais Traict 1751.05, Cayahoga County, Chio 159 30035175105 Cerrais Traict 1751.05, Cayahoga County, Chio 163 30035175105 Cerrais Traict 1751.05, Cayahoga County, Chio 163 30035172002 Cerrais Traict 1751.05, Cayahoga County, Chio 163 30035172002 Cerrais Traict 1751.05, Cayahoga County, Chio 164 3003510202 Cerrais Traict 1751.05, Cayahoga County, Chio 164 3003500002 Cerrais Traict 1751.08, Cayahoga County, Chio	1214.01 1239 1121 1235.02 1024.02 1551.02 1776.06 1776.07 1835.02 1836.03 1841.03 1751.06 1772.02	1835 3334 1392 2730 3442 2992 3513 3821 3494 1349 4597 4656 2839 2914 3402	1812 1418 1327 1162 2838 110 942 593 1320 1200 1173 248 57 369	23 1916 16 15 1563 604 2862 2571 3228 2174 69 3724 4403 2562 2545 2269	0.08746504 MIN 0.425314937 NONMIN 0.425514937 NONMIN 0.425641028 NONMIN 0.824520628 MIN 0.38784706 NONMIN 0.185194975 NONMIN 0.185194975 NONMIN 0.987693899 MIN 0.239534409 NONMIN 0.05328406 NONMIN 0.053284066 NONMIN 0.021599001 NONMIN 0.128830082 NONMIN	852 1316 852 1403 1198 1224 1502 1643 1515 932 1610 1800 990 1248 2010	268 368 656 512 450 78 264 443 230 68 117 117 63 281	384 948 176 891 746 1146 1238 1200 1285 444 1493 1686 927 967	0.411042945 LOW 0.279635298 LOW 0.788451538 LOW 0.38493298 LOW 0.378254181 LOW 0.05372549 NONLOW 0.15372549 NONLOW 0.15372549 NONLOW 0.153815182 NONLOW 0.158413534 NONLOW 0.072670607 NONLOW 0.064351847 NONLOW 0.084391847 NONLOW 0.083939344 NONLOW 0.225160256 NONLOW 0.231343284 LOW	1458 3058 3656 2196 3395 2316 4215 5153 1692 5833 6259 2993 2953 2453	145 0.099481303 NONPOV 42 0.0138897 NONPOV 548 0.151869841 NONPOV 121 0.055100142 NONPOV 472 0.139027982 NONPOV 469 0.14408934 POV 203 0.087851123 NONPOV 102 0.024199288 NONPOV 104 0.070823525 NONPOV 10 0.015800891 NONPOV 91 0.015800891 NONPOV 215 0.07183428 NONPOV 216 0.07183428 NONPOV 217 0.07183428 NONPOV 218 0.07183428 NONPOV 219 0.0157768001 NONPOV
149 30035182105 Cerrisis Triect 1821.05, Caywhoga County, Ohio 150 30035121401 Cerrisis Triect 1214.01, Caywhoga County, Ohio 151 30035123900 Cerrisis Triect 1214.01, Caywhoga County, Ohio 152 30035123100 Cerrisis Triect 1236.02, Caywhoga County, Ohio 153 30035123502 Cerrisis Triect 1236.02, Caywhoga County, Ohio 154 300351020 Cerrisis Triect 1236.02, Caywhoga County, Ohio 155 30035165102 Cerrisis Triect 1776.05, Caywhoga County, Ohio 156 30035165102 Cerrisis Triect 1776.05, Caywhoga County, Ohio 157 30035177607 Cerrisis Triect 1776.05, Caywhoga County, Ohio 158 30035183502 Cerrisis Triect 1836.02, Caywhoga County, Ohio 169 30035184103 Cerrisis Triect 1836.03, Caywhoga County, Ohio 160 30035184103 Cerrisis Triect 1751.05, Caywhoga County, Ohio 161 30035177610 Cerrisis Triect 1751.05, Caywhoga County, Ohio 162 30035175106 Cerrisis Triect 1751.05, Caywhoga County, Ohio 163 30035102002 Cerrisis Triect 1751.05, Caywhoga County, Ohio 163 30035102002 Cerrisis Triect 1751.05, Caywhoga County, Ohio 164 30035102002 Cerrisis Triect 1751.05, Caywhoga County, Ohio 165 30035102002 Cerrisis Triect 1761.05, Caywhoga County, Ohio 165 30035102000 Cerrisis Triect	1214.01 1239 1121 1235.02 1024.02 1551.02 1776.06 1776.07 1835.02 1841.03 1751.06 1751.06 1772.02 1036.02	1835 3334 1392 2730 3442 2992 3513 3821 3494 1349 4997 4856 2839 2914 3402 1837	1812 1418 1377 1962 2838 110 942 593 1320 1290 1173 245 57 369	23 1916 15 1568 604 2862 2571 3228 2174 59 3724 4408 2582 2545 2269 728	C.02746594 MIN O.425314937 NONMIN O.425541028 NONMIN O.425541028 NONMIN O.036784708 NONMIN O.036784708 NONMIN O.036784708 NONMIN O.377790408 NONMIN O.577790408 NONMIN O.52554409 NONMIN O.52554409 NONMIN O.52559409 NONMIN O.125590910 NONMIN O.125690010 NONMIN	852 1316 852 1403 1198 1224 1502 1643 1515 832 1610 1800 990 1248 2010 700	268 368 658 512 450 78 284 443 230 58 117 117 63 281 666 666	384 948 176 891 746 1146 1238 1200 1285 444 1493 1686 927 967 1344 497	0.411042945 LOW 0.279635298 LOW 0.788451538 LOW 0.364952298 LOW 0.36372549 NONLOW 0.175765646 NONLOW 0.175765646 NONLOW 0.151815182 NONLOW 0.158413334 NONLOW 0.072370807 NONLOW 0.058431847 NONLOW 0.05839394 NONLOW 0.25180258 NONLOW 0.25180258 NONLOW 0.25180258 NONLOW 0.25180354 NONLOW	1458 3058 3656 2196 3395 2248 2316 4215 5153 1692 5833 6259 2993 3958 2453 4017	145 0.099451303 NONPOV 42 0.0138897 NONPOV 42 0.01388941 NONPOV 121 0.055100132 NONPOV 422 0.139027982 NONPOV 429 0.134065934 POV 203 0.037851123 NONPOV 102 0.027493228 NONPOV 102 0.070332525 NONPOV 12 0.007032525 NONPOV 12 0.007032525 NONPOV 21 0.056091948 NONPOV 25 0.056591948 NONPOV 0 0.07183428 NONPOV 0 0.07183428 NONPOV 1367768001 NONPOV 410 0.15185481 NONPOV 410 0.15185481 NONPOV 410 0.15185481 NONPOV
149 30035182105 Cernas Fract 1821.05, Cayahoga County, Chio 150 30035121401 Cernas Fract 1214.01, Cayahoga County, Chio 151 30035123900 Carnas Fract 1219, Cayahoga County, Chio 152 300351212100 Carnas Fract 1229, Cayahoga County, Chio 153 30035123502 Cernas Fract 1225.02, Cayahoga County, Chio 154 3003510400 Cernas Fract 1024.02, Cayahoga County, Chio 155 30035105102 Cernas Fract 1024.02, Cayahoga County, Chio 156 30035177607 Cernas Fract 1751.02, Cayahoga County, Chio 157 30035177607 Cernas Fract 1778.07, Cayahoga County, Chio 158 30035135102 Cernas Fract 1858.02, Cayahoga County, Chio 159 30035175100 Cernas Fract 1858.02, Cayahoga County, Chio 159 30035175100 Cernas Fract 1851.02, Cayahoga County, Chio 150 30035175100 Cernas Fract 1841.03, Cayahoga County, Chio 161 30035175100 Cernas Fract 1751.05, Cayahoga County, Chio 162 30035175100 Cernas Fract 1751.05, Cayahoga County, Chio 163 30035177102 Cernas Fract 1751.05, Cayahoga County, Chio 163 30035177102 Cernas Fract 1751.05, Cayahoga County, Chio 163 30035170100 Cernas Fract 1071.01, Cayahoga County, Chio 164 3003510300 Cernas Fract 1071.01, Cayahoga County, Chio 165 3003501060 Cernas Fract 1071.01, Cayahoga County, Chio 165 2003501060 Cernas Fract 1071.01, Cayahoga County, Chio 165 2003501060 Cernas Fract 1071.01, Cayahoga County, Chio 165 2003501060 Cernas Fract 1071.01, Cayahoga County, Chio	1214.01 1239 1121 1235.02 1024.02 1551.02 1776.06 1776.07 1836.03 1841.03 1751.06 1751.06 1772.02 1036.02 1048	1835 3334 1392 2730 3442 2992 3513 3821 3494 1349 4997 4556 2639 2914 3402 1637 4573	1812 1418 1377 1962 2838 110 942 593 1320 1220 1220 1773 248 57 369 1153 99 1153 2078	23 1916 15 1685 604 2862 2571 3228 2174 59 3724 4403 2582 2545 2269 728 2297	0.00746504 MIN 0.425314937 NOMMIN 0.425549328 MIN 0.425641028 NOMMIN 0.626520628 MIN 0.36764706 NOMMIN 0.368146853 NOMMIN 0.367790408 NOMMIN 0.377790408 NOMMIN 0.39734040 NOMMIN 0.056253809 MIN 0.052564005 NOMMIN 0.052564005 NOMMIN 0.021593091 NOMMIN 0.021593091 NOMMIN 0.021593091 NOMMIN 0.33903359 NOMMIN 0.356284056 MIN	852 1316 852 1403 1158 1224 1502 1643 1515 852 1610 1803 980 1248 2010 700 1590	268 368 656 512 450 73 264 443 250 68 117 117 63 281 686 203	384 948 176 891 746 1146 1238 1200 1285 444 1493 1695 927 967 1344 497	0.411042945 LOW 0.279635298 LOW 0.788451938 LOW 0.384932298 LOW 0.378254181 LOW 0.178276549 NONLOW 0.178276549 NONLOW 0.161815182 NONLOW 0.168413534 NONLOW 0.07827937 NONLOW 0.084391847 NONLOW 0.084391847 NONLOW 0.08333634 NONLOW 0.225160298 NONLOW 0.231143284 LOW 0.231143284 LOW 0.085822785 NONLOW	1458 3068 3696 2198 3395 2316 4215 5153 1692 5833 6259 2953 2958 2453 4017 4272	145 0.099451903 NONPOV 42 0.0198937 NONPOV 42 0.0198937 NONPOV 121 0.055100162 NONPOV 121 0.055100162 NONPOV 472 0.139027952 NONPOV 479 0.144065934 POV 203 0.05765133 NONPOV 102 0.027495288 DONPOV 112 0.007652395 NONPOV 12 0.0076523948 NONPOV 21 0.0076521948 NONPOV 25 0.005591948 NONPOV 215 0.07183428 NONPOV 0 0 NONPOV 215 0.07183458 NONPOV 0 0 NONPOV 327 0.157785001 NONPOV 223 0.075608814 NONPOV 223 0.075608814 NONPOV
149 30035182105 Cerrais Tract 1821.05, Cayahoga County, Chio 180 30035121401 Cerrais Tract 1214.01, Cayahoga County, Chio 181 30035123900 Cerrais Tract 1214.01, Cayahoga County, Chio 182 30035123900 Cerrais Tract 1229, Cayahoga County, Chio 183 3003512300 Cerrais Tract 1226.02, Cayahoga County, Chio 185 30035102402 Cerrais Tract 1226.02, Cayahoga County, Chio 185 30035165102 Cerrais Tract 1551.02, Cayahoga County, Chio 185 30035165102 Cerrais Tract 1776.07, Cayahoga County, Chio 187 30035177607 Cerrais Tract 1776.07, Cayahoga County, Chio 189 3003518302 Cerrais Tract 1836.02, Cayahoga County, Chio 189 3003518302 Cerrais Tract 1836.02, Cayahoga County, Chio 180 30035183103 Cerrais Tract 1841.03, Cayahoga County, Chio 180 30035183103 Cerrais Tract 1876.05, Cayahoga County, Chio 181 30035178106 Cerrais Tract 1751.05, Cayahoga County, Chio 183 30035178106 Cerrais Tract 1056.02, Cayahoga County, Chio 185 30035178106 Cerrais Tract 1056.02, Cayahoga County, Chio 185 30035178106 Cerrais Tract 1076.02, Cayahoga County, Chio 185 30035178107 Cerrais Tract 1076.02, Cayahoga County, Chio 185 30035178107 Cerrais Tract 1071.01, Cayahoga County, Chio 185 3003517802 Cerrais Tract 1071.01, Cayahoga County, Chio 185 3003517802 Cerrais Tract 1071.01, Cayahoga County, Chio 186 3003517802 Cerrais Tract 1071.01, Cayahoga County, Chio 187 30035171202 Cerrais Tract 1071.01, Cayahoga County, Chio 187 3003517102 Cerrais Tract 1071.01, Cayahoga County, Chio 187 3003517102 Cerrais Tract 1071.01, Cayahoga County, Chio	1214.01 1229 1121 1235.02 1024.02 1551.02 1776.07 1835.02 1836.03 1841.03 1751.06 1772.02 1036.02 1048 1071.01	1835 3334 1392 2730 3442 2992 3513 3421 3494 1349 4597 4556 2639 2914 3442 1637 4873	1812 1418 1377 1562 2838 110 942 993 1320 1200 1173 248 57 369 1153 909 2078 788	23 1916 15 1585 604 2882 2571 3228 2174 59 3724 4405 2582 2545 2582 22545 2289 728 2297 728	C.00746594 MIN C.025314937 NONMIN C.0253241038 MIN C.025541028 NONMIN C.02552641028 NONMIN C.036784708 NONMIN C.156194975 NONMIN C.156194975 NONMIN C.377790408 NONMIN C.255264005 NONMIN C.0215264005 NONMIN C.0215264005 NONMIN C.15639001 NONMIN C.15639001 NONMIN C.15639001 NONMIN C.1563901 NONMIN C.1563901 NONMIN C.1563901 NONMIN C.15639301 NONMIN C.1563931 NONMIN	852 1316 852 1403 1198 1224 1502 1643 1515 532 1610 1803 990 1248 2010 700 1590 1590	268 368 658 512 450 78 264 443 230 88 117 117 63 281 663 203 104 203	384 945 176 891 746 1146 1238 1200 1285 444 1493 1686 927 967 1344 497 1476 329	0.411042945 LOW 0.279635298 LOW 0.788461538 LOW 0.364932288 LOW 0.376254161 LOW 0.1572549 NONLOW 0.1572549 NONLOW 0.157815182 NONLOW 0.158415514 NONLOW 0.158415514 NONLOW 0.05267067 NONLOW 0.05267067 NONLOW 0.05267067 NONLOW 0.0525160258 NONLOW 0.225160258 NONLOW 0.231343284 LOW 0.231543255 NONLOW 0.058532755 NONLOW	1488 3068 3606 2196 3396 2218 4218 4218 5183 1692 5833 4017 4272 1415	145 0.009481303 NONFOW 42 0.0138827 NONFOW 42 0.01388341 NONFOW 121 0.085100142 NONFOW 422 0.139927982 NONFOW 429 0.184085934 POW 203 0.887851123 NONFOW 203 0.087851123 NONFOW 212 0.024198288 NONFOW 213 0.024198288 NONFOW 214 0.015800831 NONFOW 215 0.07183428 NONFOW 0 0 NONFOW 0 0 NONFOW 0 0 NONFOW 0 0 1.57789003 NONFOW 610 0.151854818 NONFOW 611 0.151854818 NONFOW 612 0.151854818 NONFOW 613 0.151856818 NONFOW 614 0.151856818 NONFOW 615 0.15484818 NONFOW 616 0.151856818 NONFOW 617 0.15448818 NONFOW 618 0.154484818 NONFOW 619 0.15448818 NONFOW
149 30035182105 Cernas Fract 1821.05, Cayahoga County, Chio 150 30035121401 Cernas Fract 1214.01, Cayahoga County, Chio 151 30035123900 Carnas Fract 1219, Cayahoga County, Chio 152 300351212100 Carnas Fract 1229, Cayahoga County, Chio 153 30035123502 Cernas Fract 1225.02, Cayahoga County, Chio 154 3003510400 Cernas Fract 1024.02, Cayahoga County, Chio 155 30035105102 Cernas Fract 1024.02, Cayahoga County, Chio 156 30035177607 Cernas Fract 1751.02, Cayahoga County, Chio 157 30035177607 Cernas Fract 1778.07, Cayahoga County, Chio 158 30035135102 Cernas Fract 1858.02, Cayahoga County, Chio 159 30035175100 Cernas Fract 1858.02, Cayahoga County, Chio 159 30035175100 Cernas Fract 1851.02, Cayahoga County, Chio 150 30035175100 Cernas Fract 1841.03, Cayahoga County, Chio 161 30035175100 Cernas Fract 1751.05, Cayahoga County, Chio 162 30035175100 Cernas Fract 1751.05, Cayahoga County, Chio 163 30035177102 Cernas Fract 1751.05, Cayahoga County, Chio 163 30035177102 Cernas Fract 1751.05, Cayahoga County, Chio 163 30035170100 Cernas Fract 1071.01, Cayahoga County, Chio 164 3003510300 Cernas Fract 1071.01, Cayahoga County, Chio 165 3003501060 Cernas Fract 1071.01, Cayahoga County, Chio 165 2003501060 Cernas Fract 1071.01, Cayahoga County, Chio 165 2003501060 Cernas Fract 1071.01, Cayahoga County, Chio 165 2003501060 Cernas Fract 1071.01, Cayahoga County, Chio	1214.01 1229 1121 1235.02 1024.02 1551.02 1776.07 1835.02 1836.03 1841.03 1751.06 1772.02 1036.02 1048 1071.01	1835 3334 1392 2730 3442 2992 3513 3821 3494 1349 4997 4556 2639 2914 3402 1637 4573	1812 1418 1377 1962 2838 110 942 593 1320 1220 1220 1773 248 57 369 1153 99 1153 2078	23 1916 15 1685 604 2862 2571 3228 2174 59 3724 4403 2582 2545 2269 728 2297	0.00746504 MIN 0.425314937 NOMMIN 0.425549328 MIN 0.425641028 NOMMIN 0.626520628 MIN 0.36764706 NOMMIN 0.368146853 NOMMIN 0.367790408 NOMMIN 0.377790408 NOMMIN 0.39734040 NOMMIN 0.056253809 MIN 0.052564005 NOMMIN 0.052564005 NOMMIN 0.021593091 NOMMIN 0.021593091 NOMMIN 0.021593091 NOMMIN 0.33903359 NOMMIN 0.356284056 MIN	852 1316 852 1403 1158 1224 1502 1643 1515 852 1610 1803 980 1248 2010 700 1590	268 368 656 512 450 73 264 443 250 68 117 117 63 281 686 203	384 948 176 891 746 1146 1238 1200 1285 444 1493 1695 927 967 1344 497	0.411042945 LOW 0.279635298 LOW 0.788451938 LOW 0.384932298 LOW 0.378254181 LOW 0.178276549 NONLOW 0.178276549 NONLOW 0.161815182 NONLOW 0.168413534 NONLOW 0.07827937 NONLOW 0.084391847 NONLOW 0.084391847 NONLOW 0.08333634 NONLOW 0.225160298 NONLOW 0.231143284 LOW 0.231143284 LOW 0.085822785 NONLOW	1458 3068 3696 2198 3395 2316 4215 5153 1692 5833 6259 2953 2958 2453 4017 4272	145 0.099451903 NONPOV 42 0.0199897 NONPOV 548 0.15198941 NONPOV 121 0.055100182 NONPOV 472 0.139027982 NONPOV 469 0.13405934 POV 203 0.87651123 NONPOV 102 0.024199289 NONPOV 102 0.024199289 NONPOV 102 0.071932579 NONPOV 112 0.00792199 NONPOV 215 0.07183428 NONPOV 215 0.07183428 NONPOV 0 0 NONPOV 387 0.157769051 NONPOV 387 0.157769051 NONPOV 323 0.075905811 NONPOV 323 0.075905811 NONPOV 324 0.071834518 NONPOV 325 0.075905814 NONPOV
149 30035182105 Cerrais Tract 1821.05, Cayahoga County, Chio 180 30035121401 Cerrais Tract 1214.01, Cayahoga County, Chio 181 30035123900 Cerrais Tract 1214.01, Cayahoga County, Chio 182 30035123900 Cerrais Tract 1229, Cayahoga County, Chio 183 3003512300 Cerrais Tract 1226.02, Cayahoga County, Chio 185 30035102402 Cerrais Tract 1226.02, Cayahoga County, Chio 185 30035165102 Cerrais Tract 1551.02, Cayahoga County, Chio 185 30035165102 Cerrais Tract 1776.07, Cayahoga County, Chio 187 30035177607 Cerrais Tract 1776.07, Cayahoga County, Chio 189 3003518302 Cerrais Tract 1836.02, Cayahoga County, Chio 189 3003518302 Cerrais Tract 1836.02, Cayahoga County, Chio 180 30035183103 Cerrais Tract 1841.03, Cayahoga County, Chio 180 30035183103 Cerrais Tract 1876.05, Cayahoga County, Chio 181 30035178106 Cerrais Tract 1751.05, Cayahoga County, Chio 183 30035178106 Cerrais Tract 1056.02, Cayahoga County, Chio 185 30035178106 Cerrais Tract 1056.02, Cayahoga County, Chio 185 30035178106 Cerrais Tract 1076.02, Cayahoga County, Chio 185 30035178107 Cerrais Tract 1076.02, Cayahoga County, Chio 185 30035178107 Cerrais Tract 1071.01, Cayahoga County, Chio 185 3003517802 Cerrais Tract 1071.01, Cayahoga County, Chio 185 3003517802 Cerrais Tract 1071.01, Cayahoga County, Chio 186 3003517802 Cerrais Tract 1071.01, Cayahoga County, Chio 187 30035171202 Cerrais Tract 1071.01, Cayahoga County, Chio 187 3003517102 Cerrais Tract 1071.01, Cayahoga County, Chio 187 3003517102 Cerrais Tract 1071.01, Cayahoga County, Chio	1214.01 1239 1121 1235.02 1624.02 1581.02 1778.06 1778.07 1838.02 1836.03 1751.06 1772.02 1036.02 1046.01 1041.01 1112.02	1835 3334 1392 2730 3442 2992 3513 3421 3494 1349 4597 4556 2639 2914 3442 1637 4873	1812 1418 1377 1562 2838 110 942 993 1320 1200 1173 248 57 369 1153 909 2078 788	23 1916 15 1585 604 2882 2571 3228 2174 59 3724 4405 2582 2545 2582 22545 2289 728 2297 728	C.00746594 MIN C.025314937 NONMIN C.0253241038 MIN C.025541028 NONMIN C.02552641028 NONMIN C.036784708 NONMIN C.156194975 NONMIN C.156194975 NONMIN C.377790408 NONMIN C.255264005 NONMIN C.0215264005 NONMIN C.0215264005 NONMIN C.15639001 NONMIN C.15639001 NONMIN C.15639001 NONMIN C.1563901 NONMIN C.1563901 NONMIN C.1563901 NONMIN C.15639301 NONMIN C.1563931 NONMIN	852 1316 852 1403 1198 1224 1502 1643 1515 532 1610 1800 990 1248 2010 700 1590 1590	268 368 658 512 450 78 264 443 230 88 117 117 63 281 663 203 104 203	384 945 176 891 746 1146 1238 1200 1285 444 1493 1686 927 967 1344 497 1476 329	0.411042945 LOW 0.279635298 LOW 0.788461538 LOW 0.364932288 LOW 0.376254161 LOW 0.1572549 NONLOW 0.1572549 NONLOW 0.157815182 NONLOW 0.158415514 NONLOW 0.158415514 NONLOW 0.05267067 NONLOW 0.05267067 NONLOW 0.05267067 NONLOW 0.0525160258 NONLOW 0.225160258 NONLOW 0.231343284 LOW 0.231543255 NONLOW 0.058532755 NONLOW	1488 3068 3606 2196 3396 2218 4218 4218 5183 1692 5833 4017 4272 1415	145 0.099451303 NONPOV 42 0.0138897 NONPOV 548 0.15188941 NONPOV 121 0.055100142 NONPOV 422 0.134085934 POV 203 0.087851123 NONPOV 102 0.024198288 NONPOV 385 0.070832525 NONPOV 12 0.0274198288 NONPOV 12 0.070832525 NONPOV 13 0.070832518 NONPOV 14 0.015600891 NONPOV 215 0.097183428 NONPOV 0 NONPOV 0 NONPOV 0 NONPOV 0 NONPOV 0 10 0.15185481 NONPOV 387 0.157768001 NONPOV 381 0.151854818 NONPOV 321 0.075680614 NONPOV 323 0.075680614 NONPOV 321 0.154680614 NONPOV
149 30035182105 Cerrisis Triest 1821.05, Cayahoga County, Ohio 150 30035121401 Cerrisis Triest 1821.01, Cayahoga County, Ohio 151 30035123900 Cerrisis Triest 1829, Cayahoga County, Ohio 152 30035121200 Cerrisis Triest 1829, Cayahoga County, Ohio 153 30035123502 Cerrisis Triest 1825.02, Cayahoga County, Ohio 154 300351020 Cerrisis Triest 1935.02, Cayahoga County, Ohio 155 30035156102 Cerrisis Triest 1951.02, Cayahoga County, Ohio 155 30035156102 Cerrisis Triest 1951.02, Cayahoga County, Ohio 157 30035177607 Cerrisis Triest 1776.05, Cayahoga County, Ohio 158 30035185502 Cerrisis Triest 1836.03, Cayahoga County, Ohio 159 30035185102 Cerrisis Triest 1836.03, Cayahoga County, Ohio 160 30035184103 Cerrisis Triest 1836.03, Cayahoga County, Ohio 161 30035175105 Cerrisis Triest 1751.05, Cayahoga County, Ohio 162 30035175105 Cerrisis Triest 1751.05, Cayahoga County, Ohio 163 30035175705 Cerrisis Triest 1751.05, Cayahoga County, Ohio 163 30035175105 Cerrisis Triest 1751.05, Cayahoga County, Ohio 163 30035175105 Cerrisis Triest 1051.01, Cayahoga County, Ohio 165 30035104000 Cerrisis Triest 1058.02, Cayahoga County, Ohio 165 30035104000 Cerrisis Triest 1071.01, Cayahoga County, Ohio 165 30035104000 Cerrisis Triest 1071.01, Cayahoga County, Ohio 167 3003511200 Cerrisis Triest 1071.01, Cayahoga County, Ohio 168 3003510300 Cerrisis Triest 1071.01, Cayahoga County, Ohio 168 30035104000 Cerrisis Triest 1071.01, Cayahoga County, Ohio 168 30035104000 Cerrisis Triest 1071.01, Cayahoga	1214.01 1239 1121 1235.02 1024.02 1276.03 1776	1835 3334 1392 2730 3442 2992 3513 3821 3494 1349 4997 4656 2839 2914 3402 1837 4873 1032	1812 1418 1377 1962 2838 110 942 593 1320 1200 1173 245 57 369 1133 909 2078 755 1369	23 1916 15 1563 604 2582 2571 3228 2174 59 3724 4408 2582 2545 2289 728 2297 728 2297 2297	C.02746594 MIN 0.425314937 NONMIN 0.425541028 NONMIN 0.425541028 NONMIN 0.425541028 NONMIN 0.036784708 NONMIN 0.785149883 NONMIN 0.377790408 NONMIN 0.377790408 NONMIN 0.35284406 NONMIN 0.155934406 NONMIN 0.1559309389 NONMIN 0.1259309389 NONMIN 0.1258309389 NONMIN 0.335309389 NONMIN 0.355624080 MIN 0.754498124 MIN 0.754498124 MIN 0.35854408 NONMIN	852 1316 852 1403 1198 1224 1502 1643 1515 832 1610 1803 990 1248 2010 700 1580 851 1765	268 368 658 512 450 78 264 443 230 68 117 117 63 281 668 2003 104 222 574	384 948 176 891 746 1146 1238 1200 1285 444 1493 1696 927 967 1344 497 1476 329 1181	0.411042945 LOW 0.279635298 LOW 0.788451538 LOW 0.384952298 LOW 0.3684952298 LOW 0.1757654181 LOW 0.175765648 NONLOW 0.151815182 NONLOW 0.151815182 NONLOW 0.15843534 NONLOW 0.052379807 NONLOW 0.052379807 NONLOW 0.05393984 NONLOW 0.25180258 NONLOW	1488 3068 2198 3606 2198 3296 2318 4215 1682 5633 6259 2993 3958 2483 4017 4272 1415 2987	145 0.099451903 NONPOV 42 0.0198897 NONPOV 548 0.15198941 NONPOV 121 0.055100142 NONPOV 121 0.055100142 NONPOV 422 0.134065934 POV 203 0.087681123 NONPOV 102 0.024192288 NONPOV 102 0.024192288 NONPOV 103 0.024192288 NONPOV 104 0.015600681 NONPOV 215 0.070821919 NONPOV 215 0.05581948 NONPOV 0 0 NONPOV
149 30035182105 Cerrisis Tract 1821.05, Cayahoga County, Chio 150 30035121401 Cerrisis Tract 1214.01, Cayahoga County, Chio 151 30035123900 Carrisis Tract 1214.01, Cayahoga County, Chio 152 30035121300 Carrisis Tract 1219, Cayahoga County, Chio 153 3003512300 Cerrisis Tract 1225.02, Cayahoga County, Chio 154 30035102400 Cerrisis Tract 1925.02, Cayahoga County, Chio 155 30035177600 Cerrisis Tract 1925.02, Cayahoga County, Chio 155 30035177607 Cerrisis Tract 1951.02, Cayahoga County, Chio 157 30035177607 Cerrisis Tract 1976.05, Cayahoga County, Chio 159 3003513030 Cerrisis Tract 1985.02, Cayahoga County, Chio 159 3003513003 Cerrisis Tract 1976.05, Cayahoga County, Chio 160 3003513103 Cerrisis Tract 1976.05, Cayahoga County, Chio 161 30035175105 Cerrisis Tract 1975.05, Cayahoga County, Chio 162 30035175106 Cerrisis Tract 1975.05, Cayahoga County, Chio 163 300351020000 Cerrisis Tract 1975.05, Cayahoga County, Chio 163 30035100000 Cerrisis Tract 1976.02, Cayahoga County, Chio 164 3003500000 Cerrisis Tract 1976.02, Cayahoga County, Chio 165 3003517100 Cerrisis Tract 1976.02, Cayahoga County, Chio 165 3003501000 Cerrisis Tract 1976.02, Cayahoga County, Chio 168 300350100 Cerrisis Tract 1976.02, Cayahoga County, Chio 168 300350100 Cerrisis Tract 1976.02, Cayahoga County, Chio 168 300350100 Cerrisis Tract 1976.02, Cayahoga County, Chio 169 3003510 Cerrisis Cract 1976.03, Cayahoga County, Chio 169 3003510 Cerrisis Carrisis Cract 1976.03, Cayahoga County, Chio 169 3003510 Cerrisis Carrisis Carrisis Carrisis Ca	1214.01 1239 1121 1235.02 1551.02 1776.06 1776	1835 3334 1392 2730 3442 2992 3513 3821 3494 1349 4957 4858 2839 2914 3402 1837 457 458 2497 458 2497 458 2497 458 2497 458 2499 2914 3402 4497 458 4597 4597 4598 4597 4598 4597 4598 4597 4598 4598 4598 4598 4598 4598 4598 4598	1812 1418 1377 1962 2838 110 942 593 1320 1200 1773 248 57 389 1133 909 2078 788 1389 783	23 1916 15 1588 604 2882 2571 3228 2174 59 3724 4408 2582 2262 728 2297 224 2107 4007	0.08746504 MIN 0.425314937 NOMINN 0.42554937 NOMINN 0.425641028 NOMINN 0.626520628 MIN 0.08764706 NOMINN 0.08146853 NOMINN 0.377790408 NOMINN 0.377790408 NOMINN 0.055263809 MIN 0.20534400 NOMINN 0.051599091 NOMINN 0.051599091 NOMINN 0.053264006 NOMINN 0.33030389 NOMINN 0.33030389 NOMINN 0.33030389 NOMINN 0.35364408124 MINN 0.35364498124 MINN 0.353643468 NOMINN 0.3536534408 NOMINN 0.35365752 NOMINN 0.35365752 NOMINN	852 1316 852 1403 1198 1224 1502 1643 1515 552 1610 1803 980 1248 2010 700 1590 551 1755	268 368 656 512 450 78 264 443 230 88 117 117 63 281 658 200 104 222 574 183	384 948 178 891 746 1146 1238 1209 1285 444 1498 927 1344 497 1476 329 1181 1683	0.411042945 LOW 0.279635298 LOW 0.788451938 LOW 0.384932298 LOW 0.378254181 LOW 0.1782765948 NONLOW 0.1782765948 NONLOW 0.151815182 NONLOW 0.151815182 NONLOW 0.05393937 NONLOW 0.054391847 NONLOW 0.054391847 NONLOW 0.0531343284 LOW 0.225 105258 NONLOW 0.331343284 LOW 0.329 LOW 0.058227258 NONLOW 0.0582276587 LOW 0.0582276587 LOW 0.0582276587 LOW 0.058362774 NONLOW	1458 3066 2196 3396 2148 2116 415 5153 6259 2993 3993 2453 4011 4272 1415 2987 1953	145 0.099451303 NONPOV 42 0.0138687 NONPOV 42 0.0138687 NONPOV 121 0.055100162 NONPOV 472 0.139027982 NONPOV 479 0.134069334 POV 203 0.037651123 NONPOV 100 0.022199286 NONPOV 110 0.0022199286 NONPOV 12 0.0070525256 NONPOV 12 0.0070525258 NONPOV 13 0.018600891 NONPOV 25 0.005591948 NONPOV 26 0.0716348 NONPOV 27 0.018600891 NONPOV 28 0.005591948 NONPOV 28 0.005591948 NONPOV 28 0.0059279 NONPOV 29 0.01864879 NONPOV 29 0.142483227 POV 42 0.142483227 NONPOV

1.   March	172 39035190502 Census Tract 1905.02, Cuyahoga County, Ohio	1905.02	1927	78	1849	0.040477428 NONMIN	1200	411	789	0.3425 LOW		0 NONPOV
14   15   15   15   15   15   15   15												138 0.099209202 NONPOV
The Secretary Court Part III   Court P												786 0.335324232 POV 303 0.132661996 NONPOV
17   2005/2006   Company Com												655 0.199330493 POV
15   16   16   16   16   16   16   16												524 0.163392579 NONPOV
The Substitution Communication (Communication Communication Communicat												153 0.143661972 NONPOV
11   10   10   10   10   10   10   10			3356		1956	0.41716329 NONMIN				0.18879056 NONLOW	2109	680 0.322427891 POV
12   12   12   12   12   12   12   13   13		1236.02	2852	1042	1810	0.365357644 NONMIN	1433	524	909	0.365666434 LOW	2052	925 0.450779727 POV
St. 2001-1000 Column   Inst.   Lab.   Column												654 0.187661406 POV
Mathematics											_	256 0.129358262 NONPOV
18. DESIGNATION CLAMPS CLAMP												275 0.395114943 POV
18. SECURISE CLAMP   Text												244 0.084889585 NONPOV
14   15   15   15   15   15   15   15												
Section   Processing   Company   C												122 0.051651143 NONPOV
120   2015/11/16   Change Trans   Table   Table   Change Chang, Only   1315							1476					115 0.07191995 NONPOV
15   SENSITION CLARATER   TABLE   CLARATER   CAMPA	189 39035131103 Consus Tract 1311.03, Cuyahoga County, Ohio	1311.03	4273	773	3500	0.180903347 NONMIN	1513	98	1415	0.064771976 NONLOW	1463	70 0.04784689 NONPOV
12   12   12   12   12   12   13   13	190 39035131104 Consus Tract 1311.04, Cuyahoga County, Ohio	1311.04	4467	1206	3261	0.269979852 NONMIN	2034	473	1561	0.232546706 NONLOW	1433	320 0.223307746 POV
18   2015-1100   18												112 0.078817734 NONPOV
54 SECURIA TRAIL TURN COLUMN   1504   1505   1506												638 0.318204489 POV
15.5   2005-2007-10-11-1-1-1-1-1-1-1-1-1-1-1-1-1-1-1-												
1982   2005-2007   2007-2007							I .					485 0.290419162 POV
193   2005/1910   Contex Prest   1941   2005   20												808 0.451144612 POV
1988   1985												355 0.373684211 POV
1999   1999			1				I .					
200   200												380 0.303756994 POV
287 200519100 Comma Prest 1751-50, Capyring Courty, Other 1051-50 1050 00 1050												510 0.288839145 POV
222   2025/2016/06 Comma Frant 1972   2025			4924		4224		2373	235				110 0.048415493 NONPOV
2015   2015			4597							0.098540146 NONLOW		286 0.069852941 NONPOV
2015   2015	203 39035172105 Consus Tract 1721.05, Cuyahoga County, Ohio		3603	1311	2292	0.363883447 NONMIN	2023			0.259515571 LOW		1068 0.278401671 POV
2003   2003   2014	204 39035152605 Consus Traci 1526.05, Cuyahoga County, Ohio						2547					785 0.193133047 POV
20   2003/03/17/20 Comma Facil 1977, Compring County, One   1977   1978   2315   197												473 0.217771639 POV
229   200												725 0.176829268 POV
202   2025/17/20 Conwas Two 1150, Conwas Services   2025												457 0.131472957 NONPOV
20   20   20   20   20   20   20   20												
213 2003519760 Canus Trait 1972, Cayshap Canus, One 1974												
223 30003519760 Canuse Treat 1982, Copysing Country, Chies 3056 2056 2050 2057 00477055004 NAME 1651 26 1629 01475055004 NAME 1652 1629 0147505004 NAME 1652 162												839 0.15682243 NONPOV
273 3003130100 Creams Test 1301.6. Copyringes County, One 1810.0 3268 269 3002 OUT/700599 NONAMN 1651 26 1652 COUNT 1550 1100 446 288 0.01374013 NONAMY 2010 1100 1100 1100 1100 1100 1100 110												704 0.375667022 POV
214   2023-56002   Comman Fact 1902, Copyrings County, One   1050, 0   1408   218   1276   0.3817031   Comman Fact 1902, Copyrings County, One   1275   3467   1335   2596   0.3817031   Comman Fact 1902, Copyrings County, One   1276   3467   1325   2596   0.3817031   Comman Fact 1902, Copyrings County, One   1276   3467   1325   2596   0.3817031   Comman Fact 1902, Copyrings County, One   1276   1270   221   0.3817331   White   1270   Whit		1361.05	3958	266	3692	0.067205659 NONMIN	1651	26	1625	0.015748031 NONLOW	2484	376 0.15136876 NONPOV
193 0005197200 Carrea Tast 1973, Copyrings County, Chin   1973   3487   1331   2950   0.28170247 NOMEN   1679   518   1311   0.29581825 LDW   3004   40 044805253 LDW   3004   40 044805253 LDW   3004   40 044805253 LDW   3005   418 0448052 LDW											_	118 0.078923077 NONPOV
227 2005101000 Carreas Frant 1922 Caylange Causery, Othe 1950 1291 1270 22 GUSSPINSON MRN 854 244 349 GLATISASTI LCVV 3301 462 CARSTONES STATE 1772 CARSTONE		1973	3487		2156	0.38170347 NONMIN	1661	472		0.284166165 LOW	2274	183 0.080474934 NONPOV
128 3005151020 Carres Fact 1810, Coarlings Carret, Othe 1900 1901 1270 22 Cast 22 Cast 22 August 2001 120 Carret Fact 1817, Coarlings Carret, Othe 1907 201 120 120 120 Cast 2001 120 Carret Fact 1817, Coarlings Carret, Othe 1907 201 120 120 120 Cast 2001 120 Carret Fact 1817, Coarlings Carret, Othe 1907 201 120 120 Cast 2001 120 Carret Fact 1817, Coarlings Carret, Othe 1907 201 120 Carret Fact 1817, Coarlings Carret, Othe 1907 201 120 Carret Fact 1817, Carret	216 39035197500 Consus Tract 1975, Cuyahoga County, Ohio	1975	3690	1604	2086	0.434688347 NONMIN	1879	518	1381	0.275678552 LOW	3004	149 0.049600533 NONPOV
219 3005191200 Coreas Free 1717-20. Congress Courty, Chie 972 206 1925 388 0.77158273 MPN 884 220 534 0.3740728 LOW 982 604 0.25869774 221 3005198100 Coreas Free 1717-Coverage Courty, Chie 981 2209 1821 488 0.37405828 MPN 980 488 474 0.2502342 LOW 1926 604 0.25869774 221 3005198100 Coreas Free 1717-Coverage Courty, Chie 981 2209 1821 488 0.37405828 MPN 980 488 474 0.2502342 LOW 1738 231 0.3740728 MPN 980 488 474 0.2502342 LOW 1738 231 0.3740728 MPN 980 488 474 0.2502342 LOW 2778 388 0.1344728 LOW 2778 488 0.1344728 LOW 2778 LOW 2												482 0.148016359 NONPOV
220 3003519100 Corness Fract 1917, Copyring country, Othe 1915 2009 1821 488 0.4785233 MWN 950 486 434 0.505255 LOW 1926 201 1821 2003519100 Corness Fract 1917, Copyring Country, Othe 1917 2100 1821 488 0.21845201 WWN 929 206 539 448 420 0.42552342 LOW 122 201 201 201 201 201 201 201 201 201												90 0.023560209 NONPOV
227 30055196100 Careas Trait 1911, Coyalogo Careat, Chie 1987 2120 2066 35 0.78853309 MW 8.90 416 423 0.425525911 CDW 278 38 0.13417984 222 220 2055196100 Careas Trait 1915, Coyalogo Careat, Chie 1985 2150 744 46 0.879414449 MW 1931 607 324 0.85194171 LOW 3300 422 0.22194 224 0.021941000 Careas Trait 1916, Coyalogo Careas, Chie 1915 2250 744 46 0.879414449 MW 1931 607 324 0.85194171 LOW 3300 422 0.22194 224 0.021941000 Careas Trait 1916, Coyalogo Careas, Chie 1915 2250 744 224 224 2005194000 Careas Trait 1916, Coyalogo Careas, Chie 1915 2250 744 224 224 224 0.021941000 Careas Trait 1916 Careas Careas Trait 1916 Ca												
222 3000518900 Centres Tract 1917, Cayaninga Country, Chie 1987 2180 2186 2181 45 0.085400508 MN 830 67 324 0.6618971 LOW 2180 388 0.138147884 223 0.000518900 Centres Tract 1919, Cayaninga Country, Chie 1919 2230 188 22362 0.000518900 Centres Tract 1919, Cayaninga Country, Chie 1919 2230 188 22362 0.000518900 Centres Tract 1919, Cayaninga Country, Chie 1918 2186 2196 0 1 MM 824 220 218 0.000518900 Centres Tract 1918, Cayaninga Country, Chie 1918 2230 21827 MN 824 220 21827 MN 824 220 21827 LOW 220 1817 0.000518900 Centres Tract 1918, Cayaninga Country, Chie 1918 2230 21827 MN 824 220 21827 LOW 220 1817 0.000518900 Centres Tract 1918 0.00051890												
223 3000519800 Careae Tract 1986, Caystropa County, Chin												388 0.139417894 NONPOV
225 3005151600 Carear Tract 1519, Cayanhaga Charth, Othe 1519 2530 148 2262 0.05848020 Anomalia 1484 220 121 0.73451268 P.N.D.C.W. 1265 225 2005151600 Carear Tract 1515, Cayanhaga Charth, Othe 1085 1867 1957 10 0.050516379 MWN 700 274 420 0.058463571 LDW 2050 777 0.248505642 125 30051600 Carear Tract 1515, Cayanhaga Charth, Othe 1085 1867 1957 10 0.050516379 MWN 700 274 420 0.058463571 LDW 2050 777 0.248505642 125 30051600 Carear Tract 1510, Cayanhaga Charth, Othe 1085 2573 3625 48 0.058564791 MWN 1775 854 621 0.48112691 LDW 5378 86 0.01768455 125 300516700 Carear Tract 1510, Cayanhaga Charth, Othe 1082 223 275 77 0.04850564 125 0.058564791 MWN 1775 854 621 0.48112691 LDW 5378 86 0.01768455 125 300517910 Carear Tract 1511 07, Cayanhaga Charth, Othe 175 07 0.04850564 124 0.058564791 MWN 1775 854 621 0.48112691 LDW 5378 86 0.01768455 125 300517910 Carear Tract 1511 07, Cayanhaga Charth, Othe 175 07 0.04850564 124 0.04850541 MWN 1757 125 300517910 Carear Tract 1511 07, Cayanhaga Charth, Othe 175 07 0.04850540 124 0.04850541 MWN 1757 125 0.06850740 MWN 175 07 0.04850540 MWN 175 0.												628 0.20199421 POV
225 200515148D0 Centers Treat 1148, Casylotoga Country, Chin 1965 1967 1957 10 020515378 NN 1700 274 426 0.34142871 LOW 2950 717 0.345505941 227 30051548D0 Centers Treat 1058, Casylotoga Country, Chin 1968 4557 3042 415 0.82504291 NN 1775 1230 948 0.564735292 LOW 4132 779 0.18852954 228 3005159200 Centers Treat 1058, Casylotoga Country, Chin 1962 3573 3055 448 0.82504291 NN 1775 854 921 0.4411207 NV 5378 95 0.18852954 229 3005159200 Centers Treat 1059, Casylotoga Country, Chin 1962 3573 3055 448 0.216461371 NN 1757 109 1248 0.06034045 NN 1967 125 432 0.548689342 LOW 2991 79 0.02742971 NN 1967 125 432 0.548689342 LOW 2991 79 0.02742971 NN 1967 125 432 0.548689342 LOW 2991 79 0.02742971 NN 1967 125 432 0.548689342 LOW 2991 79 0.02742971 NN 1967 127 127 127 127 127 127 127 127 127 12					2382						2741	324 0.118205035 NONPOV
227 S0005159800 Centrus Tract 1988, Cuparhage County, Chin 1986 4557 5942 615 0.855042791 MRN 1775 834 921 0.851035781 LDW 5378 95 0.117864555 229 S0005159200 Centrus Tract 1903, Cuparhage County, Chin 1983 2223 2152 71 0.085003591 MRN 1775 835 432 0.4541803542 LDW 2391 79 0.085041279 MRN 957 525 432 0.454889342 LDW 2391 79 0.085041279 MRN 1987 1987 1987 1987 1988 1989 1989 1989			2196	2196	0	1 MIN	834			0.743405278 LOW	4742	632 0.133277098 NONPOV
225 3003519200 Cereas Fract 1982, Capashage County, China 1982 3273 3225 271 0.98509179 MN 957 525 432 0.454893242 LOW 2991 793 0.028412879 L220 300351910 Cereas Fract 1953, Capashage County, China 1983 2223 2152 711 0.98509179 MN 957 525 432 0.645893240 NONLOW 1991 13 0.000304951 223 3003519100 Cereas Fract 1951.07, Capashage County, China 1981.0 0 0 0 0 0 NONLIN 0 0 0 0 NONLOW 1779 54 0.00359413 223 3003519100 Cereas Fract 1951.0 Capashage County, China 1981.0 0 0 0 0 NONLOW 1779 54 0.00359413 223 3003519100 Cereas Fract 1951.0 Capashage County, China 1981.0 Capashage County, China 1981.0 Capashage County, China 1981.0 Capashage County, China 1981.0 Capashage County, China 1982 2005194100 Cereas Fract 1963, Capashage County, China 1983 2009 3856 144 0.985090000 Cereas Fract 1963, Capashage County, China 1982 2005194100 Cereas Fract 1963, Capashage County, China 1983 2005194100 Cereas Fract 1963, Capashage County, China 1982 2005194100 Cereas Fract 1963, Capashage County, China 1985 2005194100 Cereas Fract 1963, Capashage County, China 1985 2005194100 Cereas Fract 1963, Capashage County, China 1985 2005194100 Cereas Fract 1963, Capashage Coun		1985	1587	1557	10	0.993618379 MIN	700	274	426	0.391428571 LOW	2950	717 0.243050847 POV
229 3003519300 Cennes Text 1950, Cayshogs County, Chin 1953 2223 2152 71 0.080061179 km 957 525 432 0.54882834 LOW 201 73 0.00254195	227 39035198600 Census Tract 1986, Cuyahoga County, Ohio	1986	4557	3942	615	0.885042791 MIN	2178	1230	948	0.564738292 LOW	4132	779 0.188528558 POV
200 3003578107 Cernse Tract 1751 D7, Cayahaga County, Chie 1751.07 3480 309 3151 0.883030358 NONMM 1357 109 1248 0.68303145 NONLOW 1439 13 0.000534817 223 300357105 Cernse Tract 1951 D, Cayahaga County, Chie 8510 0 0 0 0 NONMM 0 0 0 0 NONLOW 1779 54 0.003054132 223 300357106 Cernse Tract 1951 D, Cayahaga County, Chie 1991 2070 2080 10 0.96518062 MN 1550 344 1186 0.224839801 NONLOW 1279 229 183 0.00357106 Cernse Tract 1751 D, Cayahaga County, Chie 1991 2070 2080 10 0.96518062 MN 951 449 512 0.467231444 LOW 1996 220 220 0.1850482 NN 951 249 500357107 Cernse Tract 1751 D, Cayahaga County, Chie 1991 2070 2080 10 0.96518062 MN 951 449 512 0.467231444 LOW 1996 220 220 210 0.1850482 NN 951 249 510 0.003514317 NN 951 220 220 210 0.1850482 NN 951 249 510 0.1850482 NN 951 249 510 0.46580144 LOW 1998 220 220 220 0.1850482 NN 951 249 510 0.4658014 LOW 1998 220 220 220 0.1850482 NN 951 249 510 0.4658014 LOW 3767 438 0.11517431 221 0.46925000 Cernse Tract 1950 Cayahaga Caunty, Chie 1993 2005 3055 124 0.0850000 MN 1771 717 1054 0.4668014 LOW 3767 438 0.11517431 221 0.46925000 Cernse Tract 1950 Cayahaga Caunty, Chie 1983 2000 305 0.8860246 MN 1485 20 1197 0.00556 1197 0.005 81 NN 0.00												95 0.017684559 NONPOV
221 290359100 Censex Freci 1311.05. Cuystropa County, Chin 911.05 0 0 0 0 NONMIN 0 0 0 0 0 ST250100 PRONLOW 1779 24 0.01222081 223 290359100 Censex Freci 1751.05. Cuystropa County, Chin 1971 0 0 0 0 NONMIN 0												79 0.028412571 NONPOV
223 9303981000 Cereas Tract 12610, Cayahaga County, Chin 9810 0 0 0 NOMMN 0 0 0 0 NOMMN 2289 140 030398127100 Cereas Tract 17610 Cayahaga County, Chin 17610 Cayahaga												13 0.009034051 NONPOV
233 93035175108 Cernas Tract 1751 08, Cayshoga County, Oho 1751 08 2964 1240 1404 0.48089328 MRN 1530 344 1188 0.22439851 NNLOW 2289 180 0.07984787												70 0.01222087 NONPOV 54 0.030354132 NONPOV
234 9003516100 Ceresas Tract 1904, Cysylloga County, Chin 1901 2010 2080 10 0.085189082 MIN 981 449 512 0.48721644 LOW 1204 220 0.16500245 225 9003518300 Ceresas Tract 1920.5, Cysylloga County, Chin 1903 3999 3855 144 0.95390908 MIN 1771 717 1054 0.466858014 LOW 3767 456 0.11517491 227 90035180505 Ceresas Tract 1900.5, Cysylloga County, Chin 1903 005 2700 305 0.98861079 MIN 1488 301 1187 0.9027849484 MIN 1948 10 1927 0.009763618 NONLOW 360 875 0.900764284 228 93035180505 Ceresas Tract 1902.5, Cysylloga County, Chin 1903.66 8132 414 5718 0.087514877 NOMIN 1948 119 1927 0.009763618 NONLOW 1469 413 0.279068615 229 30035180505 Ceresas Tract 1902.5, Cysylloga County, Chin 1903.66 8132 414 5718 0.087514877 NOMIN 1948 119 1927 0.009763618 NONLOW 3421 530 0.15442514 240 900351861000 Ceresas Tract 1900.5, Cysylloga County, Chin 1940 0 0 NONLOW 3421 530 0.15442514 240 900351861000 Ceresas Tract 1900.5, Cysylloga County, Chin 1940 0 0 NONLOW 3421 530 0.15442514 240 900351861000 Ceresas Tract 1900.5, Cysylloga County, Chin 1940 10 0 0 NONLOW 3421 530 0.15442514 240 900351861000 Ceresas Tract 1900.5, Cysylloga County, Chin 1940 10 0 0 NONLOW 3421 530 0.07968861000 Ceresas Tract 1900.5, Cysylloga County, Chin 1940 119,01 1185 113 842 0.58276869 MIN 1950 119 0.00000000000000000000000000000000											_	183 0.079947575 NONPOV
225 93005572104 Cennes Frect 1921.04 Cayshoga County, Ohio 1721.04 1549 1561 388 0.749518817 MIN 779 58 723 0.071887035 NONLOW 3220 227 0.070488895 226 320 5300510320 Cennes Tract 1930.04 Cayshoga County, Ohio 1970 3005 2700 308 0.898502498 MIN 1771 717 1054 0.404585035 NONLOW 3767 438 0.1157419 237 39035197000 Cennes Tract 1930.04 Cayshoga County, Ohio 1970 3005 2700 308 0.898502498 MIN 1488 301 1187 0.202284948 NONLOW 3009 875 0.297084284 228 39035192000 Cennes Tract 1930.04 Cayshoga County, Ohio 9802 0 0 0 0 0 NONMIN 0 0 0 0 NONLOW 3421 530 0.15482244 240 39035999900 Cennes Tract 1930.04 Cayshoga County, Ohio 1980 1883 994 689 0 0 0 0 NONMIN 0 0 0 0 NONLOW 3421 530 0.15482244 240 3903599900 Cennes Tract 1930.04 Cayshoga County, Ohio 1980 1883 994 689 0.59061200 MIN 723 90 653 0.124481328 NONLOW 1850 124 0.075665888 024 3903551091 Cennes Tract 1930.04 Cayshoga County, Ohio 1980 1883 994 689 0.59061200 MIN 723 90 653 0.124481328 NONLOW 1850 124 0.075665888 024 3903551091 Cennes Tract 1930.04 Cayshoga County, Ohio 1990 1885 813 882 0.59278689 MIN 1852 189 383 0.30615942 COW 3364 142 0.042337900 1890 1890 1890 1890 1890 1890 1890 1												280 0.18509434 NONPOV
285 93035183300 Carriess Tract 1903. Cayshrage County, Chin 1903 3099 3355 144 0.935905988 MN 1771 777 1054 0.90585818 LOW 3767 438 0.11574197 237 390351870300 Carriess Tract 1907. Cayshrage County, Chin 1970 3008 2700 308 0.835807498 MNN 1488 301 1187 0.9027839818 NONLOW 3009 875 0.290784284 238 93035180305 Carriess Tract 1905.05, Cayshrage County, Chin 1905.05 6152 414 5718 0.087514077 NONMIN 1946 19 1927 0.0027839818 NONLOW 3421 550 0.15482548 249 93035980300 Carriess Tract 1902. Cayshrage County, Chin 1960 0 0 0 NONMIN 0 0 0 0 NONLOW 3421 550 0.15482548 249 0.9035180300 Carriess Tract 1902. Cayshrage County, Chin 1960 1683 994 689 0.90 0 0 0 NONMIN 0 0 0 0 NONLOW 3403 0.0013592571 241 39035180300 Carriess Tract 1900. Cayshrage County, Chin 1960 1683 994 689 0.9003000 Carriess Tract 1900. Cayshrage County, Chin 1960 1683 994 689 0.9003000 Carriess Tract 1900. Cayshrage County, Chin 1960 1683 994 689 0.90030000 Carriess Tract 1900. Cayshrage County, Chin 1960 1683 994 689 0.90030000 Carriess Tract 1900. Cayshrage County, Chin 1960 1683 994 689 0.90030000 Carriess Tract 1900. Cayshrage County, Chin 1960 1683 994 689 0.90030000 Carriess Tract 1900. Cayshrage County, Chin 1960 1683 994 689 0.90030000 Carriess Tract 1900. Cayshrage County, Chin 1960 1683 994 689 0.90030000 Carries Tract 1900. Cayshrage County, Chin 1960 1683 994 689 0.90030000 Carries Tract 1900. Cayshrage County, Chin 1960 1895 994 689 0.900300000 Carries Tract 1900. Cayshrage County, Chin 1960 1895 994 1890 1890 1890 1890 1890 1890 1890 1890												227 0.070496894 NONPOV
237 30005197000 Correas Tract 1970. Coyshops County, Chin 1970 3005 2700 305 0.898502498 MRN 1488 301 1187 0.20238498 NONLOW 3009 875 0.298709285 238 3003510005 Correas Tract 1900. Coyshops County, Chin 190.05 6132 414 5713 0.007314077 NONMIN 1046 19 1927 0.00974318 NONLOW 3421 590 0.154402544 240 30035980200 Correas Tract 1900. Coyshops County, Chin 190.0 0 0 NONLOW 3421 590 0.154402544 240 30035980200 Correas Tract 1900. Coyshops County, Chin 1900 1883 994 689 0.89812000 Renews Tract 1900. Coyshops County, Chin 1900 1883 994 689 0.89812000 Renews Tract 1900. Coyshops County, Chin 1900 1883 994 689 0.85812000 Renews Tract 1900. Coyshops County, Chin 1900 1883 994 689 0.85812000 Renews Tract 1900. Coyshops County, Chin 1900 1895 813 582 0.858279689 MRN 552 169 363 0.30815942 LOW 3354 142 0.042337600 243 3003512403 Correas Tract 1910. Coyshops County, Chin 1910. 1915 813 582 0.558279689 MRN 552 169 363 0.30815942 LOW 3354 142 0.042337600 243 3003512403 Correas Tract 1910. Coyshops County, Chin 1910. 1914 1610 687 923 0.428700376 NONMIN 706 134 571 0.100070022 NONLOW 2911 511 0.178300172 245 30035101501 Correas Tract 1910. Coyshops County, Chin 1914 1610 687 923 0.428700376 NONMIN 706 134 571 0.100070022 NONLOW 3215 511 0.178300172 245 30035101501 Correas Tract 1910. Coyshops County, Chin 1915 01 501 501 501 501 501 501 501 501 50												436 0.11574197 NONPOV
238 3030510305 Cannus Tract 1955.05, Cayshoga County, Chin 9802 0 0 0 0 0 NONNIN 1948 19 1927 0.009783818 NONLOW 1498 413 0.279082818 239 3030598000 Carnus Tract 1950.05, Cayshoga County, Chin 9802 0 0 0 0 NONNIN 0 0 0 0 NONNIN 0 0 0 0 NONNIOW 3421 550 0.15492548 240 3030598000 Carnus Tract 1960. Cayshoga County, Chin 1960 1883 994 689 0.550012002 MR 723 90 633 0.124481328 NONLOW 1630 124 0.07938580 242 3030510000 Carnus Tract 1960. Cayshoga County, Chin 1960 1883 994 689 0.550012002 MR 723 90 633 0.124481328 NONLOW 1630 124 0.07938580 242 303051021 Carnus Tract 1960. Cayshoga County, Chin 1960 1883 994 689 0.550012002 MR 723 90 633 0.124481328 NONLOW 1854 142 0.07938580 242 3030512403 Carnus Tract 1960. Cayshoga County, Chin 1960 1890 1890 0.550012002 MR 723 90 633 0.124481328 NONLOW 1854 142 0.07938580 2.05279869 MR 723 90 633 0.0515942 LOW 3354 142 0.07938580 2.05279869 MR 723 90 633 0.0515942 LOW 3354 142 0.07938580 2.05279869 MR 723 90 633 0.0515942 LOW 3354 142 0.07938580 2.05279869 MR 723 90 633 0.0515942 LOW 3354 142 0.07938580 2.05279869 MR 723 90 633 0.0515942 LOW 3354 142 0.07938580 2.05279869 MR 723 90 633 0.0515942 LOW 3354 142 0.07938580 2.05279869 MR 723 90 633 0.0515942 LOW 3354 142 0.07938580 2.05279869 MR 724 903051012 Carnus Tract 1980. Cayshoga County, Chin 1980 1980 1980 1980 1980 1980 1980 1980												875 0.290794284 POV
240 39035980900 Carrias Tract 9809, Cayshaga County, Chio 9809 0 0 0 0 0 NONMIN 0 0 0 0 NONMIN 0 10 0 NONMIN 0		1905.06	6132		5718	0.087514677 NONMIN					1496	413 0.278089519 POV
241 39035196000 Coreas Tract 1960, Cayshaga Coarty, Chia 1960 1683 994 689 0.590812002 MRN 723 90 633 0.124481328 NDNLOW 1639 124 0.075655888 242 39035101901 Coreas Tract 1019.01, Cayshaga Coarty, Chia 1019.01 1395 313 582 0.582795699 MRN 582 169 383 0.30815942 LDW 3354 1424 0.0423758313 243 0.0381594100 Coreas Tract 1019.01, Cayshaga Coarty, Chia 1341 1610 687 923 0.426703075 NONMIN 705 134 571 0.190070922 NDNLOW 2915 511 0.175300172 245 39005510910 Coreas Tract 1019.01, Cayshaga Coarty, Chia 9305 0 0 0 NONMIN 0 0 0 0 0 0 NONMIN 0 0 0 0 0 NONMIN 0 0 0 0 0 NONMIN 0 0 0 0 0 NONMIN 0 0 0 0 0 NONMIN 0 0 0 0 0 NONMIN 0 0 0 0 0 0 NONMIN 0 0 0 0 0 0 NONMIN 0 0 0 0		9802	0	0	0	0 NONMIN	a	Ď	0	NONLOW	3421	530 0.15492546 NONPOV
242 30035101403 Cernsus Tract 1019.01, Caywhoga County, Ohio 1214.03 2462 2567 -105 1.042843253 MRN 1183 406 778 0.342349985 LOW 2841 140 0.04237253312 244 30035134100 Cernsus Tract 1014.1, Caywhoga County, Ohio 1341 1610 667 923 0.426703078 NOMINN 706 134 571 0.190070322 NONLOW 2915 511 0.078300172 245 30035101501 Cernsus Tract 1015.01, Caywhoga County, Ohio 9305 0 0 0 0 0 0 NOMINN 0 0 0 0 0 0 0 NONLOW 3225 171 0.05300172 245 30035109400 Cernsus Tract 1015.01, Caywhoga County, Ohio 9305 0 0 0 0 0 NOMINN 0 0 0 0 0 0 NONLOW 3716 435 0.110200192 245 30035109400 Cernsus Tract 1015.01, Caywhoga County, Ohio 1015.01 1596 703 803 0.496867168 MRN 940 402 538 0.427693674 LOW 1954 442 0.226202060	240 39035980900 Census Tract 9809, Cuyahoga County, Ohio	9809	0	0	0	0 NONMIN	a	D	0		3503	320 0.091350271 NONPOV
243 39035121403 Coreas Tract 1214.03, Cayshoga County, Ohio 1214.03 2462 2567 -105 1.042848253 MRN 1183 406 778 0.342349258 LOW 2841 241 0.091253312 243 30035124100 Coreas Tract 11541, Cayshoga County, Ohio 1341 1610 667 923 0.426703075 NONMIN 706 134 571 0.190070322 NONLOW 2915 5171 0.1750301232 243 3003510301 Coreas Tract 1910, Cayshoga County, Ohio 1015.01 2026 1372 654 0.677195448 MRN 892 424 468 0.475358323 LOW 3715 435 0.117092851 247 30035103201 Coreas Tract 1910, Cayshoga County, Ohio 1015.01 1596 783 803 0.406867188 MRN 940 402 538 0.427693674 LOW 1954 446 0.228202694 A48 0.47535832 LOW 1954 449 0.402 538 0.427693674 LOW 1954 442 0.228202694 A48 0.475368 MRN 1267 658 609 0.5153707 LOW 1954 442 0.228202694 A48 0.475368 MRN 1267 658 609 0.5153707 LOW 1954 442 0.228202694 A49 0.402 538 0.427693674 LOW 1954 442 0.228202694 A49 0.402 548 0.402847473 A49 0.40284 A49							723					124 0.075655888 NONPOV
244 39035134100 Cereus Tract 1541, Cayshage County, Chia 1341 1610 687 923 0.426708075 NONMIN 705 134 571 0.190070922 NONLOW 2916 511 0.175300172 245 30035101501 Cereus Tract 1015.01, Cayshage County, Chia 9805 0 0 0 0 0 NONNIN 0 0 0 0 NONLOW 3715 435 0.05101792 247 3903510809500 Cereus Tract 1082.01, Cayshage County, Chia 162.01 1596 793 803 0.496867126 MRN 940 402 538 0.427696674 LOW 1954 442 0.22260741417 248 30035108040 Cereus Tract 1082.01, Cayshage County, Chia 1964 3189 2888 331 0.89820570 MRN 1287 858 609 0.519337017 LOW 2958 118 0.046867136 MRN 628 584 42 0.932907348 LOW 2936 130 0.046865735 MRN 1287 858 609 0.519337017 LOW 2958 118 0.046865735 MRN 628 584 42 0.932907348 LOW 2936 130 0.046865735 MRN 628 584 42 0.932907348 LOW 2936 130 0.046865735 MRN 1287 513 903510901 Cereus Tract 1090, Cayshage County, Chia 1076.02 3855 2741 -156 1.090343162 MRN 628 584 42 0.932907348 LOW 2936 130 0.046865735 MRN 1297 512 785 0.334757132 LOW 2467 178 0.0468737 MRN 1297 512 785 0.334757132 LOW 4667 178 0.0368735 MRN 1297 512 785 0.334757132 LOW 24687 178 0.0368735 MRN 1297 512 785 0.334757132 LOW 24687 178 0.0368735 MRN 1297 512 785 0.334757132 LOW 24687 178 0.0368735 MRN 1297 512 785 0.334757132 LOW 2126 61 0.03686236 MRN 1297 512 785 0.334757132 LOW 2126 61 0.03686236 MRN 1297 512 785 0.334757132 LOW 2126 61 0.03686236 MRN 1297 512 785 0.446967472 LOW 2126 61 0.03686236 MRN 1297 512 785 0.446967472 LOW 2126 61 0.03686236 MRN 1181 248 448 0.44696748 MRN 1297 514 348 0.44696748 MRN 1297 514 349 0												142 0.042337507 NONPOV
245 39035101501 Cereas Tract 1015.01, Cayshops Courty, Chin 1015.01 2026 1372 654 0.677198446 MRN 892 424 468 0.475395323 LOW 3225 171 0.053023258 246 30035999500 Cereas Tract 19205, Cayshops Courty, Chin 1082.01 1596 793 803 0.496867168 MRN 940 402 538 0.427695674 LOW 1954 442 0.262026961 246 39035196400 Cereas Tract 19205, Cayshops Courty, Chin 1964 3189 2858 331 0.896205707 MRN 1267 658 609 0.519337017 LOW 2526 118 0.046745675 MRN 25035196400 Cereas Tract 19205, Cayshops Courty, Chin 1964 1389 2858 331 0.896205707 MRN 1267 658 609 0.519337017 LOW 2526 118 0.04674575 259 39035110901 Cereas Tract 1010,01, Cayshops Courty, Chin 1970 1285 1494 1331 0.528349658 MRN 1297 512 785 0.394757132 LOW 2856 178 0.036975251 251 390351076902 Cereas Tract 1076.02, Cayshops Courty, Chin 1970 1076.02 3855 1320 0.857867549 MRN 1939 952 967 0.460374729 LOW 2706 1003.01 1285 1380 0.857867549 MRN 1939 952 967 0.460374729 LOW 2706 1003.01 1285 1380 0.857867549 MRN 1939 952 967 0.460374729 LOW 2706 1003.01 1285 1380 0.857867549 MRN 1939 952 967 0.460374729 LOW 2706 1003.01 1285 1380 0.857867549 MRN 1939 952 967 0.460374729 LOW 2706 1003.01 1285 1380 0.857867549 MRN 1939 952 967 0.460374729 LOW 2706 1003.01 1285 1380 0.857867549 MRN 1939 952 967 0.460374729 LOW 2706 1003.01 1285 1380 0.857867549 MRN 1939 952 967 0.460374729 LOW 2706 1003.01 1461 1133 328 0.7578492255 MRN 1716 3311 384 0.462373703 LOW 4047 700 0.17396780 1285 13800551000 Cereas Tract 1003.01, Cayshops Courty, Chin 1083.01 1461 1133 328 0.7578492255 MRN 1716 1283 131 384 0.462373703 LOW 4047 700 0.17396780 1285 13800551000 Cereas Tract 1003.01, Cayshops Courty, Chin 1083.01 1461 1133 328 0.7578492255 MRN 1716 1283 131 384 0.462373703 LOW 2707 1282 0.25938688 MRN 1716 1283 131 384 0.462373703 LOW 2707 1282 0.25938688 MRN 1716 1283 131 384 0.462373703 LOW 2707 1282 0.25938688 MRN 1716 1283 131 384 0.462373703 LOW 2707 1282 0.25938688 MRN 1716 1283 131 384 0.462373703 LOW 2707 1282 0.25938688 MRN 1716 1283 131 384 0.462373703 LOW 2707 1282 0.25938688 MRN 1716 1283 131 384												241 0.091253313 NONPOV
248 3903598050 Centus Tract 9805, Cuyshopa County, Chio 9805 0 0 0 0 0 NONMIN 0 0 0 0 NONMIN 90 0 0 NONLOW 3715 435 0.117092881 247 39035100201 Centus Tract 1082.01, Cuyshopa County, Chio 1984 189 2858 331 0.86205107 MIN 1267 658 609 0.51933701 LOW 2526 142 0.22602741 LOW 2526 429 39035108701 Centus Tract 1097.01, Cuyshopa County, Chio 1097.01 2585 2741 -156 1.080348162 MIN 628 554 42 0.932907348 LOW 2836 130 0.045855375 250 3903510901 Centus Tract 1097.01, Cuyshopa County, Chio 1075.02 2555 2555 1300 0.55787544 MIN 1939 952 967 0.440747132 LOW 2526 618 0.00268232 252 39035108100 Centus Tract 1097.01, Cuyshopa County, Chio 1075.02 3555 2555 1300 0.55787544 MIN 1939 952 967 0.440747132 LOW 2526 618 0.00268232 252 39035108100 Centus Tract 1097.01, Cuyshopa County, Chio 1075.02 3555 2556 1300 0.55787544 MIN 1939 952 967 0.440747132 LOW 2526 618 0.00268232 252 39035108100 Centus Tract 1097.01, Cuyshopa County, Chio 1075.02 3555 2556 1300 0.057887544 MIN 1939 952 967 0.440747132 LOW 2526 618 0.00268232 252 39035108100 Centus Tract 1097.01, Cuyshopa County, Chio 1075.02 3555 2556 1300 0.05789744 MIN 1939 952 967 0.440747132 LOW 2526 618 0.00268232 252 39035108100 Centus Tract 1097.01, Cuyshopa County, Chio 1087.01 1461 1133 326 0.775496236 MIN 1161 293 868 0.252388848 NDNLOW 3702 120 0.032414911 253 39035108301 Centus Tract 1083.01, Cuyshopa County, Chio 1087.01 4749 4317 432 0.99033461 MIN 1760 1246 512 0.70909999 LOW 2522 732 0.253950603 255 39035118101 Centus Tract 1083.01, Cuyshopa County, Chio 1087.01 4749 4317 432 0.99033461 MIN 1760 1246 512 0.70909999 LOW 5119 1738 0.339519431												
247 39035108201 Cereas Tract 1082.01, Cayshope Courty, Chin 1082.01 1598 793 803 0.498867184 MRN 940 402 538 0.427865674 LOW 1954 442 0.22827614 1282 248 20035198400 Cereas Tract 1082.01, Cayshope Courty, Chin 1097.01 2585 2741 -156 1.090348162 MRN 628 534 42 0.932907348 LOW 2336 100 0.04885573 250 3903510901 Cereas Tract 1097.01 2595 2741 -156 1.090348162 MRN 628 534 42 0.932907348 LOW 2336 100 0.04885573 250 3903510901 Cereas Tract 1097.01 2595 2741 -156 1.090348162 MRN 628 534 42 0.932907348 LOW 2336 100 0.04885573 250 3903510901 Cereas Tract 1097.01, Cayshope Courty, Chin 1076.02 3855 2556 1320 0.857867549 MRN 1297 512 785 0.324787132 LOW 4667 178 0.038782574 MRN 1297 512 785 0.324787132 LOW 2128 61 0.038782574 MRN 1297 512 785 0.44974729 LOW 2128 61 0.038782574 MRN 1297 1297 1297 1297 1297 1297 1297 1297												171 0.053023256 NONPOV 435 0.117092867 NONPOV
248 39035196400 Centus Tract 1964, Cayshoga County, Chio 1964 3189 2858 331 0.896205707 MRN 1267 658 609 0.519337017 LOW 2526 118 0.046714173 249 39035109701 Centus Tract 1964, Cayshoga County, Chio 1097.01 2585 2741 -156 1.090346152 MRN 626 554 42 0.932907348 LOW 2336 130 0.04636975251 259 39035119901 Centus Tract 1109.01, Cayshoga County, Chio 1097.01 255 1494 1331 0.528549558 MRN 1297 512 785 0.394757132 LOW 4567 178 0.036975252 251 39035196100 Centus Tract 1768.02, Cayshoga County, Chio 1078.02 3355 2536 1320 0.687367549 MRN 1939 952 967 0.490374729 LOW 2126 61 0.02689236 252 39035196100 Centus Tract 1961, Cayshoga County, Chio 1961 2404 516 1888 0.214642283 NONMIN 1161 293 868 0.252368648 NONLOW 3702 120 0.032414911 253 390351063701 Centus Tract 1078.02, Cayshoga County, Chio 1083.01 1461 1133 328 0.775496235 MRN 715 331 364 0.462937063 LOW 4047 750 0.172595160970 Centus Tract 1079.01, Cayshoga County, Chio 1087.01 4749 4317 432 0.99093348 MRN 1760 1248 512 0.709093992 LOW 222 752 0.52938969 255 39035118101 Centus Tract 1181.01, Cayshoga County, Chio 1087.01 4749 4317 432 0.99093348 MRN 1760 1248 512 0.709093992 LOW 222 752 0.52938969 255 39035118101 Centus Tract 1181.01, Cayshoga County, Chio 1087.01 4749 4317 432 0.99093348 MRN 1760 1248 512 0.709093992 LOW 222 752 0.52938969 255 39035118101 Centus Tract 1181.01, Cayshoga County, Chio 1181.01 1809 1799 10 0.99447208 MRN 746 248 498 0.33243678 LOW 5119 1738 0.339519431											_	442 0.228202881 POV
249 39035108701 Cereas Tract 1097.01, Cayshoga County, Chio 1097.01 2585 2741 -156 1.080348182 MIN 828 584 42 0.932907348 LDW 2835 190 0.045855375 250 39035110901 Cereas Tract 1109.01, Cayshoga County, Chio 1076.02 3555 2536 1330 0.65786744 MIN 1599 512 785 0.332475132 LDW 4567 178 0.03827525 251 3903510902 Cereas Tract 1108.02, Cayshoga County, Chio 1076.02 3555 2536 1330 0.65786744 MIN 1599 592 267 0.440074729 LDW 2126 61 0.0288238 252 39035108100 Cereas Tract 1108.01, Cayshoga County, Chio 1981 2404 516 1888 0.214842263 NONMIN 1181 293 868 0.252388848 NONLOW 3702 120 0.032414911 253 39035108301 Cereas Tract 1083.01, Cayshoga County, Chio 1087.01 476 4317 432 0.950933481 MIN 1790 1248 512 0.709090999 LDW 2822 732 0.259390503 255 39035108101 Cereas Tract 1087.01, Cayshoga County, Chio 1087.01 479 4317 432 0.950933481 MIN 1790 1248 512 0.709090999 LDW 2822 732 0.259390503 255 39035108101 Cereas Tract 1087.01, Cayshoga County, Chio 1087.01 1809 1799 10 0.964472084 MIN 746 248 498 0.332439678 LDW 5119 1738 0.339519633	248 39035196400 Census Traci 1964, Cuvahopa County, Ohio			2858								118 0.046714173 NONPOV
250 39035110001 Corress Tract 1109.01, Cayshoga County, Chin 1100.01 2825 1454 1331 0.528349658 MRN 1297 512 785 0.324787132 LOW 4687 176 0.03678923 251 39035107802 Corress Tract 1078.02, Cayshoga County, Chin 1078.02 3855 2536 1320 0.857887549 MRN 1939 95 987 0.490974729 LOW 2126 61 0.0364786238 252 39035108100 Corress Tract 1081, Cayshoga County, Chin 1981 2404 516 1888 0.214442245 NONMIN 1181 233 386 0.252938484 NONLOW 5702 120 0.032414911 255 39035108301 Corress Tract 1081, Cayshoga County, Chin 1083.01 1461 1153 328 0.775496235 MRN 715 331 384 0.452937083 LOW 4047 700 0.17208785 254 39035108701 Corress Tract 1081, Cayshoga County, Chin 1087.01, Cayshoga County, Chin 1181.01 1809 1799 10 0.980472084 MRN 746 248 498 0.3329439678 LOW 5119 1738 0.3394319433												130 0.045855379 NONPOV
251 39035107802 Cereus Tract 1078.02, Cuyshoga Courty, Chio 1078.02 3855 2556 1320 0.857587549 MIN 1939 952 987 0.490974729 LOW 2126 61 0.02869238 222 39035198100 Cereus Tract 1081, Cuyshoga Courty, Chio 1981 2404 516 1888 0.214842283 NONIMN 1181 233 888 0.252388848 NONLOW 3702 120 0.0324129712 253 39035108301 Cereus Tract 1083.01, Cuyshoga Courty, Chio 1083.01 1461 1133 328 0.755498236 MIN 715 331 384 0.482937083 LOW 4047 700 0.12493712 254 39035108701 Cereus Tract 1083.01, Cuyshoga Courty, Chio 1087.01 4749 4317 432 0.990933481 MIN 1780 1248 512 0.700909099 LOW 2822 732 0.2593905603 255 39035118101 Cereus Tract 1181.01, Cuyshoga Courty, Chio 1181.01 1809 1799 10 0.994472084 MIN 746 248 498 0.332439678 LOW 5119 1738 0.339519431												178 0.038975257 NONPOV
253 39035103301 Consea Tinct 1953.01, Cosynhops County, Ohio 1063.01 1461 1133 328 0.775496235 MRN 715 331 384 0.462237063 LOW 282 732 0.17208763 254 39035108701 Consea Tinct 1957.01, Cosynhops County, Ohio 1067.01 4749 4317 432 0.990933481 MRN 1760 1248 512 0.709090909 LOW 2822 732 0.53930503 255 39035118101 Consea Tinct 1161.01, Cosynhops County, Ohio 1181.01 1809 1769 10 0.984472084 MRN 746 248 498 0.332438678 LOW 5119 1788 0.339439678										0.490974729 LOW		61 0.02889238 NONPOV
254 39035108701 Cereus Tract 1087.01, Cuywhoga Courny, Chio 1087.01 4749 4317 432 0.909033481 MRN 1760 1248 512 0.709090909 LOW 2822 732 0.259390503 255 39035118101 Cereus Tract 1181.01, Cuywhoga Courny, Chio 1181.01 1809 1799 10 0.994472084 MRN 746 248 498 0.332439678 LOW 5119 1738 0.339519437	252 39035196100 Coreus Tract 1961, Cuyahoga County, Ohio	1961	2404	516	1888	0.214642263 NONMIN	1161	293	888	0.252368648 NONLOW	3702	120 0.032414911 NONPOV
255 39035118101 Census Tract 1181.01, Cuyshoga County, Ohio 1181.01 1809 1799 10 0.994472084 MIN 746 248 498 0.332439678 LOW 5119 1738 0.339519437				1133								700 0.17296763 POV
												732 0.259390503 POV
												1738 0.339519437 POV
												614 0.182141798 POV 648 0.30989957 POV

258 39035195800 Census Tract 1958, Cuyahoga County, Ohio	1956	4933	4348	585	0.881410906 MIN	2582	413	2139	0.161833858 NONLOW	2551	152 0.059584477 NONPOV
259 39035195800 Census Tract 1958, Cuyahoga County, Ohio	1958	3694	813	2881	0.220085827 NONMIN	1421	53	1368	0.037297678 NONLOW	2076	240 0.115606936 NONPOV
280 39035101803 Consus Tract 1018.03, Cuywhoga County, Ohio 281 39035127501 Consus Tract 1275.01, Cuywhoga County, Ohio	1016.03	2784 2975	2075 2864	709 111	0.74533046 MIN 0.962689076 MIN	985 1242	442 394	543 848	0.448730984 LOW 0.317230274 LOW	2390 3045	399 0.168945807 NONPOV 131 0.043021348 NONPOV
262 39035198400 Census Tract 1984, Cuyahoga County, Ohio	1984	2821	2737	84	0.970223325 MIN	1272	848	424	0.66666667 LOW	1549	32 0.020658489 NONPOV
263 39035198900 Census Tract 1989, Cuyahoga County, Ohio	1989	1969	1420	549	0.721178263 MIN	896	598	297	0.868156425 LOW	3490	304 0.087108017 NONPOV
264 39035197100 Consus Tract 1971, Cuyahoga County, Ohio	1971	4018	1630	2388	0.405674465 NONMIN	1616	182	1434	0.112623762 NONLOW	3588	123 0.034280936 NONPOV
285 39035101201 Consus Tract 1012.01, Cuywhoga County, Ohio 286 39035198000 Consus Tract 1980, Cuyahoga County, Ohio	1012.01	2771 2754	1710 1962	1061 792	0.817105738 MIN 0.712418301 MIN	1807 1025	841	966 532	0.485412286 LOW 0.48097561 LOW	4383 2625	677 0.154480415 NONPOV 85 0.024781905 NONPOV
287 39035135106 Consus Tract 1351.06, Cuyahoga County, Ohio	1351.06	1692	125	1567	0.073877069 NONMIN	622	493	613	0.014469453 NONLOW	3981	182 0.045717158 NONPOV
268 39035136101 Consus Tract 1361.01, Cuyahoga County, Ohio	1361.01	5843	419	5424	0.071709738 NONMIN	2543	333	2210	0.1309477 NONLOW	2188	32 0.014625229 NONPOV
269 39035136103 Consus Tract 1361.03, Cuyahoga County, Ohio	1361.03	6401	754	5647	0.117794095 NONMIN	2434	88	2346	0.036154478 NONLOW	3809	131 0.034392229 NONPOV
		2453	1498	955	0.810880799 MIN	1121	275	846	0.245316682 NONLOW	2507	182 0.072596729 NONPOV
271 39035137103 Coreus Tract 1371.03, Cuyehoga Courty, Ohio	1371.03	4309 1430	2038 624	2273 806	0.47249942 MIN 0.436363636 NONMIN	1626 616	230 144	1398 472	0.141451415 NONLOW 0.233768234 NONLOW	2565 2306	286 0.103703704 NONPOV 282 0.122289679 NONPOV
272 39035138105 Census Tract 1381.05, Cuyáhoga County, Ohio 273 39035192300 Census Tract 1923, Cuyáhoga County, Ohio	1923	1563	129	1434	0.082533589 NONMIN	609	60	549	0.098522167 NONLOW	2879	175 0.080784995 NONPOV
274 39035192800 Census Tract 1928, Cuyahoga County, Ohio	1928	1460	401	1059	0.274657534 NONMIN	766	94	672	0.122715405 NONLOW	2718	107 0.039367182 NONPOV
275 39035192900 Consus Tract 1929, Cuyahoga County, Ohio	1929	2075	153	1922	0.07373494 NONMIN	821	117	704	0.142509135 NONLOW	3863	254 0.065752006 NONPOV
276 39035138108 Consus Trict 1381.08, Cuyahoga County, Ohio 277 39035138109 Consus Trict 1381.09, Cuyahoga County, Ohio	1381.08 1381.09	4062 4065	329 653	3733 3402	0.080994584 NONMIN	1603 1864	296 358	1307 1508	0.184853774 NONLOW 0.192060088 NONLOW	2612 3681	47 0.017993874 NONPOV 309 0.08394458 NONPOV
278 39035140800 Consus Tract 1408, Cuyahoga County, Ohio	1406	1065	452	613	0.161035758 NONMIN 0.424413146 NONMIN	513	24	489	0.046783626 NONLOW	4951	1058 0.213694203 POV
279 39035140701 Consus Tract 1407.01, Cuyahoga County, Ohio	1407.01	2139	1578	561	0.73772791 MIN	849	254	595	0.299175501 LOW	2864	302 0.105446927 NONPOV
280 39035140800 Census Tract 1408, Cuyahopa County, Ohio	1408	3492	1567	1925	0.448739977 MIN	1615	498	1117	0.308359133 LOW	2849	219 0.076869077 NONPOV
281 39035141200 Census Tract 1412, Cuyahoga County, Ohio	1412	2875	831	2044	0.289043478 NONMIN	1503	288	1217	0.190288094 NONLOW	4636	208 0.044875944 NONPOV
282 39035141400 Cereus Tract 1414, Cuyahoga County, Ohio 283 39035141500 Cereus Tract 1415, Cuyahoga County, Ohio	1414	2502 1599	377 418	2125 1181	0.150879458 NONMIN 0.281413383 NONMIN	927 749	109	880 640	0.07227616 NONLOW 0.14552737 NONLOW	2639 3460	68 0.025767336 NONPOV 51 0.014739684 NONPOV
284 39035150100 Cereus Tract 1501, Cuyahoga County, Ohio	1501	2062	2062	1101	1 MIN	1071	584	487	0.545284781 LOW	2530	288 0.105928854 NONPOV
285 39035150300 Census Tract 1503, Cuyahoga County, Ohio	1503	1111	1020	91	0.918091809 MIN	498	226	272	0.453815261 LOW	1995	37 0.018546368 NONPOV
286 39035150400 Census Tract 1504, Cuyahoga County, Ohio	1504	1670	1505	165	0.901197605 MIN	530	216	314	0.40754717 LOW		0 NONPOV
287 39035151200 Census Tract 1512, Cuyahoga County, Ohio	1512	1835	1674	161	0.91226158 MIN	1214	772	442	0.835914333 LOW	6304	344 0.054568528 NONPOV
288 39035151300 Cereus Tract 1513, Cuyahoga County, Ohio	1513 1516	2035 1991	1606 1848	429 143	0.789189189 MIN 0.928176798 MIN	1139 989	684 628	455 361	0.600626778 LOW 0.634984833 LOW	3302 2367	148 0.04482132 NONPOV 88 0.037177862 NONPOV
289 39035151600 Cereus Tract 1516, Cuyahoga County, Ohio 290 39035194100 Cereus Tract 1941, Cuyahoga County, Ohio	1941	2221	422	1799	0.190004502 NONMIN	964	67	897	0.089602075 NONLOW	5643	230 0.040758462 NONPOV
291 39035194300 Consus Tract 1943, Cuyahoga County, Ohio	1943	3388	140	3248	0.041322314 NONMIN	1459	83	1376	0.05688828 NONLOW	4811	684 0.142174184 NONPOV
292 39035152102 Consus Tract 1521.02, Cuyahoga County, Ohio	1521.02	3836	2403	1433	0.828433785 MIN	1833	406	1427	0.221494817 NONLOW	4421	398 0.089572495 NONPOV
293 39035152202 Census Tract 1522.02, Cuyehoga County, Ohio	1522.02	3961	2651	1310	0.869275435 MIN	1944	573	1371	0.294753086 LOW	3098	457 0.147514526 NONPOV
294 39035152301 Consus Tract 1523.01, Cuyahoga County, Ohio 295 39035152302 Consus Tract 1523.02, Cuyahoga County, Ohio	1523.01 1523.02	2172 4100	1354 2519	818 1581	0.823388582 MIN 0.814390244 MIN	1246 1640	426 371	820 1269	0.341894081 LOW 0.226219512 NONLOW	3765 2848	515 0.136786189 NONPOV 594 0.208567416 POV
298 39035152400 Census Tract 1524, Cuyahoga County, Ohio	1523.02	1838	1286	552	0.899873558 MIN	639	162	477	0.253521127 LOW	2388	127 0.05318258 NONPOV
297 39035152501 Census Tract 1525.01, Cuyahoga County, Ohio	1525.01	3836	2385	1451	0.821741397 MIN	1671	445	1226	0.2683076 LOW	4470	213 0.047651007 NONPOV
298 39035152502 Consus Tract 1525.02, Cuyahoga County, Ohio	1525.02	2134	1415	719	0.863074039 MIN	983	280	703	0.284842319 LOW	3375	656 0.19437037 POV
299 39035152701 Census Tract 1527.01, Cuyehoga County, Ohio	1527.01	2057	1869	188	0.908604764 MIN	1498	1078	420	0.719626168 LOW	2803	255 0.090973956 NONPOV
300 39035153105 Consus Tract 1531.05, Cuyahoga County, Ohio 301 39035153106 Consus Tract 1531.06, Cuyahoga County, Ohio	1531.05 1531.06	3318 3855	400 500	2918 3355	0.120554551 NONMIN 0.129701686 NONMIN	1712 1557	397 117	1315 1440	0.231892523 NONLOW 0.075144509 NONLOW	3060 4636	353 0.115359477 NONPOV 219 0.047238999 NONPOV
302 39035140500 Census Tract 1405, Cuyahoga County, Ohio	1405	3207	2516	691	0.784533832 MIN	1404	360	1044	0.258410258 LOW	3670	182 0.044141889 NONPOV
303 39035183401 Census Tract 1834.01, Cuyahoga County, Ohio	1834.01	1888	706	1162	0.377944325 NONMIN	669	99	570	0.147982063 NONLOW	4070	241 0.059213759 NONPOV
304 39035189112 Consus Tract 1891.12, Cuyahoga County, Ohio	1891.12	4237	416	3821	0.098182676 NONMIN	1545	71	1474	0.045954693 NONLOW	3232	187 0.057858911 NONPOV
305 39035101101 Consus Tract 1011.01, Cuyahoga County, Ohio	1011.01	2260	1861	399	0.823451327 MIN	1080	501	579	0.463888889 LOW	3884	197 0.050720906 NONPOV
308 39035153107 Coreus Tract 1531.07, Cuyahoga County, Ohio 307 39035154502 Coreus Tract 1545.02, Cuyahoga County, Ohio	1531.07	3756 2741	627 1824	3129 917	0.168932907 NONMIN 0.885450565 MIN	1725 1262	328 262	1397	0.190144928 NONLOW 0.207606973 NONLOW	4076 1971	137 0.033611384 NONPOV 139 0.070522577 NONPOV
308 39035154601 Consus Tract 1546.01, Cuyahoga County, Ohio	1546.01	4920	3283	1637	0.867276423 MIN			1474	0.213868887 NONLOW	1807.1	
309 39035154803 Consus Tract 1548.03, Cuyahoga County, Ohio	1546.03	2972	1763			1875	401			2736	220 0.080409357 NONPOV
310 39035154804 Consus Tract 1548.04, Cuyahoga County, Ohio	1546.04			1209	0.59320323 MIN	1875 1290	401 451	839	0.349612403 LOW	2736 3284	220 0.080409357 NONPOV 314 0.095615104 NONPOV
311 39035156101 Consus Tract 1551.01, Cuyahoga County, Ohio		4132	2422	1710	0.586156825 MIN	1290 1571	451 373	839 1198	0.349612403 LOW 0.23742839 NONLOW	3284 3677	314 0.095615104 NONPOV 510 0.138700027 NONPOV
	1551.01	5383	2422 940	1710 4443	0.588156825 MIN 0.174623816 NONMIN	1290 1571 2163	451 373 290	839 1198 1873	0.349812403 LDW 0.25742839 NONLOW 0.134073047 NONLOW	3284 3677 5656	314 0.095615104 NONPOV 510 0.138700027 NONPOV 388 0.088599717 NONPOV
312 39035156101 Census Tract 1561.01, Cuyahoga County, Ohio 313 39035156102 Census Tract 1561.02 Cuyahoga County, Ohio	1561.01	5383 1439	2422 940 140	1710 4443 1299	0.588156825 MIN 0.174623816 NONMIN 0.097289785 NONMIN	1290 1571 2163 554	451 373 290 22	839 1198 1873 532	0.349812403 LOW 0.23742839 NONLOW 0.134073047 NONLOW 0.039711191 NONLOW	5284 5677 5656 1679	314 0.095615104 NONPOV 510 0.138700027 NONPOV 388 0.068599717 NONPOV 58 0.034544372 NONPOV
313 39035156102 Consus Tract 1561.02, Cuyahoga County, Ohio		5383	2422 940 140 549	1710 4443	0.588156825 MIN 0.174623816 NONMIN	1290 1571 2163 554 2259	451 373 290	839 1198 1873 532 2028	0.349812403 LOW 0.23742839 NONLOW 0.134073047 NONLOW 0.039711191 NONLOW 0.102257636 NONLOW	3284 3677 5656	314 0.095615104 NDNPOV 510 0.138700027 NDNPOV 388 0.068599717 NDNPOV
313 39035156102 Consus Tract 1561.02, Cuyahoga County, Ohio 314 39035160100 Consus Tract 1601, Cuyahoga County, Ohio 315 39035101400 Consus Tract 1014, Cuyahoga County, Ohio	1561.01 1561.02	5383 1439 5728	2422 940 140	1710 4443 1299 5179	0.588156825 MIN 0.174623816 NONMIN 0.097289785 NONMIN 0.095844972 NONMIN	1290 1571 2163 554	451 373 290 22 231	839 1198 1873 532	0.349812403 LOW 0.23742839 NONLOW 0.134073047 NONLOW 0.039711191 NONLOW	3284 3677 5656 1679 2750	314 0.095615104 NONPOV 510 0.138700027 NONPOV 388 0.088599717 NONPOV 58 0.034544372 NONPOV 403 0.148545455 NONPOV
313 39035158102 Careas Trict 1581.02, Cayshoga County, Ohio 314 39035168100 Careas Trict 1601, Cayshoga County, Ohio 315 39035101400 Careas Trict 1614, Cayshoga County, Ohio 316 39035101700 Careas Trict 1017, Cayshoga County, Ohio	1561.01 1561.02 1601 1014 1017	5383 1439 5728 1779 1982 2647	2422 940 140 549 272 1321 2129	1710 4443 1299 5179 1507 661 518	0.588156825 MIN 0.174623816 NONMIN 0.097289755 NONMIN 0.055844972 NONMIN 0.152894885 NONMIN 0.868492486 MIN 0.86494846 MIN 0.86494846 MIN	1290 1571 2163 554 2259 761 778 1346	451 373 290 22 231 30 325 897	839 1198 1873 532 2028 731 453 449	0.349512403 LOW 0.25742839 NONLOW 0.134073047 NONLOW 0.039711191 NONLOW 0.102257636 NONLOW 0.039421813 NONLOW 0.417737789 LOW 0.888419019 LOW	3284 3677 5656 1679 2750 4278 3087 5236	314 0.095615104 NONPOV 510 0.13870027 NONPOV 388 0.088599717 NONPOV 58 0.034544372 NONPOV 403 0.148545455 NONPOV 327 0.07487588 NONPOV 293 0.094214158 NONPOV 1377 0.282987013 POV
313 39035158102 Census Tract 1581.02, Cuyshoga County, Ohio 314 39035160100 Census Tract 1501, Cuyshoga County, Ohio 315 39035101400 Census Tract 1014, Cuyshoga County, Ohio 315 39035101700 Census Tract 1017, Cuyshoga County, Ohio 317 39035102101 Census Tract 1021.01, Cuyshoga County, Ohio	1561.01 1561.02 1601 1014 1017 1021.01	5383 1439 5728 1779 1982 2847 3342	2422 940 140 549 272 1321 2129 2738	1710 4443 1299 5179 1507 681 518 604	0.586156825 MIN 0.174623816 NONMIN 0.097289765 NONMIN 0.095844972 NONMIN 0.152894885 NONMIN 0.0969498486 MIN 0.09430762 MIN 0.819289898 MIN	1290 1571 2163 554 2299 761 778 1346 1308	451 373 290 22 231 30 325 997 355	839 1198 1873 532 2028 731 453 449 951	0.349512403 LOW 0.25742839 NONLOW 0.134073047 NONLOW 0.039711191 NONLOW 0.102257636 NONLOW 0.039421813 NONLOW 0.417737783 LOW 0.888419019 LOW 0.271822386 LOW	3284 3677 5656 1679 2750 4278 3067 5236 1692	314 - 0.05615104 NONPOV 510 - 0.138700027 NONPOV 58 - 0.068592717 NONPOV 58 - 0.04554572 NONPOV 403 - 0.146545455 NONPOV 327 - 0.076437558 NONPOV 203 - 0.06464156 NONPOV 1377 - 0.262987013 POV 104 - 0.061465721 NONPOV
313 39035168102 Cernisa Triect 1681.02, Cayahoga Coarty, Ohio 314 39035168100 Cernisa Triect 1601, Cayahoga Coarty, Ohio 315 3903510400 Cernisa Triect 1604, Cayahoga Coarty, Ohio 315 3903510700 Cernisa Triect 16017, Cayahoga Coarty, Ohio 317 39035162101 Cernisa Triect 1621.01, Cayahoga Coarty, Ohio 318 39035162102 Cernisa Triect 1621.01, Cayahoga Coarty, Ohio 315 39035162102 Cernisa Triect 1621.02, Cayahoga Coarty, Ohio	1581.01 1581.02 1601 1014 1017 1021.01 1021.02	5383 1439 5728 1779 1982 2847 3342 2721	2422 940 140 549 272 1321 2129 2738 2043	1710 4443 1299 5179 1507 681 518 604 678	0.588159825 MIN 0.174823816 NONMIN 0.097292765 NONMIN 0.095844972 NONMIN 0.152844865 NONMIN 0.968493486 MIN 0.968493486 MIN 0.968493486 MIN 0.968493486 MIN 0.750829902 MIN	1290 1571 2163 554 2259 761 778 1346 1308	451 373 290 22 231 30 325 897 355 383	839 1198 1873 532 2028 731 453 449 951 743	0.349512403 LOW 0.25742839 NONLOW 0.134073047 NONLOW 0.039711191 NONLOW 0.102257636 NONLOW 0.039421813 NONLOW 0.417737739 LOW 0.868419019 LOW 0.271822358 LOW 0.340142068 LOW	3284 3677 5956 1679 2750 4278 3087 5236 1692 2630	314 0.095815104 NONPOV 510 0.138700027 NONPOV 58 0.034544372 NONPOV 68 0.034544372 NONPOV 403 0.148545458 NONPOV 223 0.094814158 NONPOV 1377 0.2822887013 POV 104 0.081485721 NONPOV 181 0.06121673 NONPOV
313 39035158102 Census Tract 1581.02, Cuyshoga County, Ohio 314 39035160100 Census Tract 1501, Cuyshoga County, Ohio 315 39035101400 Census Tract 1014, Cuyshoga County, Ohio 315 39035101700 Census Tract 1017, Cuyshoga County, Ohio 317 39035102101 Census Tract 1021.01, Cuyshoga County, Ohio	1561.01 1561.02 1601 1014 1017 1021.01	5383 1439 5728 1779 1982 2847 3342	2422 940 140 549 272 1321 2129 2738	1710 4443 1299 5179 1507 681 518 604	0.586156825 MIN 0.174623816 NONMIN 0.097289765 NONMIN 0.095844972 NONMIN 0.152894885 NONMIN 0.0969498486 MIN 0.09430762 MIN 0.819289898 MIN	1290 1571 2163 554 2299 761 778 1346 1308	451 373 290 22 231 30 325 997 355	839 1198 1873 532 2028 731 453 449 951	0.349512403 LOW 0.25742839 NONLOW 0.134073047 NONLOW 0.039711191 NONLOW 0.102257636 NONLOW 0.039421813 NONLOW 0.417737783 LOW 0.888419019 LOW 0.271822386 LOW	3284 3677 5656 1679 2750 4278 3067 5236 1692	314 0.095615104 NONPOV 510 0.138700027 NONPOV 388 0.085593717 NONPOV 58 0.034544372 NONPOV 403 0.14654515 NONPOV 327 0.07643758 NONPOV 293 0.034514156 NONPOV 1377 0.252987013 POV 104 0.051465721 NONPOV
313 39035168102 Cernisa Triect 1681.02, Cayahoga Coarty, Ohio 314 39035168100 Cernisa Triect 1601, Cayahoga Coarty, Ohio 315 3903510400 Cernisa Triect 1604, Cayahoga Coarty, Ohio 315 39035101700 Cernisa Triect 1017, Cayahoga Coarty, Ohio 317 39035102101 Cernisa Triect 1021.01, Cayahoga Coarty, Ohio 318 39035102102 Cernisa Triect 1021.02, Cayahoga Coarty, Ohio 319 39035102300 Cernisa Triect 1022, Cayahoga Coarty, Ohio 320 39035102300 Cernisa Triect 1023, Cayahoga Coarty, Ohio 321 39035102300 Cernisa Triect 1023, Cayahoga Coarty, Ohio 321 39035102300 Cernisa Triect 1027, Cayahoga Coarty, Ohio	1581.01 1581.02 1601 1014 1017 1021.01 1021.02 1022 1023 1027	5383 1439 5728 1779 1982 2647 3342 2721 3131 1925 5669	2422 940 140 549 272 1321 2129 2738 2043 2333	1710 4443 1299 5179 1507 661 518 604 678 798 378	0.588159825 NIN 0.174823816 NONMIN 0.097289755 NOMMIN 0.095844972 NOMMIN 0.152844865 NOMMIN 0.054308762 MIN 0.813289886 MIN 0.750329902 MIN 0.75032932 MIN 0.83837558 MIN	1290 1871 2163 654 2259 761 778 1346 1306 1298 832 1731	451 373 220 22 231 30 325 897 355 383 322 354 842	839 1198 1873 532 2028 731 453 449 951 743 976 478	0.349612403 LOW 0.25742839 NONLOW 0.134073347 NONLOW 0.039711191 NONLOW 0.039711191 NONLOW 0.102257638 NONLOW 0.034421813 NONLOW 0.417737739 LOW 0.271822358 LOW 0.271822358 LOW 0.248407398 NONLOW 0.448407398 NONLOW 0.448440132 LOW	3084 3677 5656 1679 2750 4278 3087 5236 1692 2650 2650 2641 3878	314 0.095815102 NONPOV 510 0.138700027 NONPOV 58 0.034544372 NONPOV 58 0.034544372 NONPOV 403 0.148545458 NONPOV 227 0.078427588 NONPOV 237 0.078427588 NONPOV 1377 0.282287013 POV 161 0.06121873 NONPOV 244 0.085208502 NONPOV 441 0.01613538 NONPOV 277 0.071428571 NONPOV 277 0.071428571 NONPOV
313 39035168102 Cernisa Tricci 1681.02, Cayahoga County, Ohio 314 39035168100 Cernisa Tricci 1681, Cayahoga County, Ohio 315 39035101400 Cernisa Tricci 1014, Cayahoga County, Ohio 316 39035101700 Cernisa Tricci 1017, Cayahoga County, Ohio 317 39035102100 Cernisa Tricci 1021.01, Cayahoga County, Ohio 318 39035102100 Cernisa Tricci 1021.02, Cayahoga County, Ohio 319 39035102200 Cernisa Tricci 1022, Cayahoga County, Ohio 320 39035102300 Cernisa Tricci 1022, Cayahoga County, Ohio 321 39035102300 Cernisa Tricci 1027, Cayahoga County, Ohio 323 39035102300 Cernisa Tricci 1028, Cayahoga County, Ohio 322 39035102300 Cernisa Tricci 1028, Cayahoga County, Ohio 322 39035102300 Cernisa Tricci 1028, Cayahoga County, Ohio	1561.01 1561.02 1601 1014 1017 1021.01 1021.02 1022 1023 1027 1028	5383 4439 5728 1779 1982 2847 5342 2721 3131 1925 3689 1787	2422 940 140 549 272 1321 2129 2738 2043 2033 1647 2559 1755	1710 4443 1229 5179 1507 681 518 604 678 728 378 378 3180	0.588156825 NIN 0.174623816 NONMIN 0.097289755 NONMIN 0.058844972 NONMIN 0.152894885 NONMIN 0.804308762 NIN 0.804308762 NIN 0.813299898 NIN 0.745129362 NIN 0.853837585 NIN 0.853837585 NIN 0.853837585 NIN 0.853827585 NIN	1290 1571 2183 654 2299 761 778 1346 1308 1128 1295 832 1731 866	451 373 290 22 231 30 325 897 355 363 322 354 842 311	839 1198 1873 532 2028 731 453 449 951 743 976 478 889 354	0.349512403 LOW 0.134073047 NONLOW 0.134073047 NONLOW 0.039711191 NONLOW 0.039421813 NONLOW 0.439421813 NONLOW 0.471737789 LOW 0.886419018 LOW 0.271822358 LOW 0.34014208 LOW 0.24807928 NONLOW 0.428480792 LOW 0.428480792 LOW 0.448788173 LOW	3284 3677 5656 1679 2750 2750 3087 5236 1692 2630 3650 2841 3678 3436	314 - 0.05615104 NONPOV 510 - 0.138700027 NONPOV 58 - 0.08859717 NONPOV 58 - 0.08859717 NONPOV 58 - 0.034544372 NONPOV 327 - 0.076437588 NONPOV 203 - 0.034914158 NONPOV 104 - 0.081485721 NONPOV 104 - 0.081485721 NONPOV 41 - 0.071613538 NONPOV 41 - 0.071613538 NONPOV 277 - 0.071428571 NONPOV 260 - 0.072780204 NONPOV 250 - 0.072780204 NONPOV
313 39035168102 Cernisa Triect 1661.02, Cayahoga Coarty, Ohio 314 39035160100 Cernisa Triect 1601, Cayahoga Coarty, Ohio 315 3903510400 Cernisa Triect 1604, Cayahoga Coarty, Ohio 315 39035101700 Cernisa Triect 1017, Cayahoga Coarty, Ohio 317 39035102101 Cernisa Triect 1021, Cayahoga Coarty, Ohio 318 39035102102 Cernisa Triect 1021.02, Cayahoga Coarty, Ohio 319 39035102100 Cernisa Triect 1021.02, Cayahoga Coarty, Ohio 319 39035102300 Cernisa Triect 1022, Cayahoga Coarty, Ohio 321 39035102300 Cernisa Triect 1023, Cayahoga Coarty, Ohio 321 39035102300 Cernisa Triect 1028, Cayahoga Coarty, Ohio 323 39035102800 Cernisa Triect 1028, Cayahoga Coarty, Ohio	1581.01 1581.02 1801 1014 1017 1021.01 1021.02 1022 1022 1023 1027 1028 1802	5383 1439 5728 1779 1982 2647 3342 2721 3131 1925 3689 1787 2289	2422 940 140 549 272 1321 2129 2738 2043 2333 1547 2959 1785 254	1710 4443 1299 5179 1507 661 518 604 678 378 1160 32 2035	0.588156825 MIN 0.174623816 NONMIN 0.097289785 NONMIN 0.095844972 NONMIN 0.595844972 NONMIN 0.595849885 NONMIN 0.59589888 MIN 0.375828902 MIN 0.75828902 MIN 0.95852894 MIN 0.8585357588 MIN 0.86252892 MIN 0.86252893 MIN 0.110965487 NONMIN	1290 1671 2163 654 2269 761 778 1348 1306 1126 1298 832 1731 888	451 373 290 22 231 30 325 897 356 383 322 354 842 311	839 1198 1873 532 2028 731 453 449 951 743 976 478 899 354 965	0.349512403 LOW 0.25742839 NONLOW 0.134073047 NONLOW 0.1327711191 NONLOW 0.102257636 NONLOW 0.039421813 NONLOW 0.471737739 LOW 0.271812236 LOW 0.271812236 LOW 0.24807398 NONLOW 0.425480739 NONLOW 0.457480739 LOW 0.457480739 LOW 0.457480739 LOW 0.457480739 LOW 0.457480739 LOW 0.457480739 LOW	3284 3677 5656 1679 2750 4278 3087 5236 1692 2630 3650 2541 3678 3435 2707	314 - 0.05615104 NONPOV 510 - 0.138700027 NONPOV 58 - 0.068592717 NONPOV 58 - 0.03654372 NONPOV 58 - 0.036544372 NONPOV 327 - 0.076437588 NONPOV 223 - 0.05401616 NONPOV 104 - 0.061465721 NONPOV 104 - 0.061465721 NONPOV 224 - 0.06308592 NONPOV 227 - 0.071428571 NONPOV 237 - 0.071428571 NONPOV 250 - 0.072782024 NONPOV 671 - 0.247875677 POV
313 39035168102 Cernisa Triect 1681.02, Cayahoga Coarty, Ohio 314 39035168100 Cernisa Triect 1681, Cayahoga Coarty, Ohio 315 3903510400 Cernisa Triect 1601, Cayahoga Coarty, Ohio 315 3903510700 Cernisa Triect 1017, Cayahoga Coarty, Ohio 317 39035102101 Cernisa Triect 1021.01, Cayahoga Coarty, Ohio 318 39035102102 Cernisa Triect 1021.02, Cayahoga Coarty, Ohio 319 3903510200 Cernisa Triect 1022, Cayahoga Coarty, Ohio 320 39035102300 Cernisa Triect 1023, Cayahoga Coarty, Ohio 321 39035102300 Cernisa Triect 1023, Cayahoga Coarty, Ohio 322 39035102000 Cernisa Triect 1027, Cayahoga Coarty, Ohio 323 39035102300 Cernisa Triect 1027, Cayahoga Coarty, Ohio 323 39035102300 Cernisa Triect 1028, Cayahoga Coarty, Ohio 323 39035102300 Cernisa Triect 1028, Cayahoga Coarty, Ohio 324 39035102400 Cernisa Triect 1602, Cayahoga Coarty, Ohio 324 39035102400 Cernisa Triect 1602, Cayahoga Coarty, Ohio	1581.01 1581.02 1801 1014 1017 1021.01 1021.02 1023 1027 1028 1602 1604	5383 1439 5728 1779 1882 2847 3342 2721 3131 1925 3689 1787 2289 3220	2422 940 140 549 272 1321 2129 2738 2043 2333 1547 2559 1785 254 497	1710 4443 1299 5179 1507 681 518 604 678 798 378 1180 32 2035 2723	0.588159825 NIN 0.174823816 NONMIN 0.09589765 NONMIN 0.095844972 NONMIN 0.09584972 NONMIN 0.0958398466 NIN 0.095839846 NIN 0.095839846 NIN 0.750529902 NIN 0.750529938 NIN 0.85057568 NIN 0.85057568 NIN 0.85057568 NIN 0.110085457 NONMIN 0.154347328 NONMIN	1290 1871 2163 654 2259 761 778 1346 1306 1126 1298 832 1731 685 1131 1598	451 373 290 22 231 30 325 897 355 383 322 354 842 311 166 177	839 1198 1873 532 2028 731 453 449 951 743 976 478 889 354 985 1421	0.349612403 LOW 0.25742839 NONLOW 0.134073047 NONLOW 0.039711191 NONLOW 0.039421813 NONLOW 0.417737789 LOW 0.888419019 LOW 0.271822365 LOW 0.271822365 LOW 0.340142096 LOW 0.248480799 LOW 0.488480799 LOW 0.488480799 LOW 0.488480799 LOW 0.4887889173 LOW 0.11672377 NONLOW 0.116723454 NONLOW	3284 3677 5656 1679 2750 4278 3087 5236 1692 2630 3650 2241 3878 3435 2707 6465	314 0.05615104 NONPOV 510 0.138700027 NONPOV 58 0.036592717 NONPOV 58 0.034544372 NONPOV 327 0.078437588 NONPOV 327 0.078437588 NONPOV 328 0.05424158 NONPOV 104 0.051465721 NONPOV 104 0.051465721 NONPOV 41 0.05163538 NONPOV 427 0.077425871 NONPOV 427 0.077425871 NONPOV 437 0.077425871 NONPOV 44 0.045475637 POV 454 0.045475638 NONPOV 457 0.074735638 NONPOV 459 0.045475638 NONPOV 459 0.045475638 NONPOV 459 0.045475638 NONPOV
313 39035168102 Cernisa Triect 1681.02, Cayahoga County, Ohio 314 39035168100 Cernisa Triect 1681, Cayahoga County, Ohio 315 39035101400 Cernisa Triect 1014, Cayahoga County, Ohio 315 39035101700 Cernisa Triect 1017, Cayahoga County, Ohio 317 39035102100 Cernisa Triect 1021.01, Cayahoga County, Ohio 318 39035102100 Cernisa Triect 1021.02, Cayahoga County, Ohio 319 39035102200 Cernisa Triect 1022, Cayahoga County, Ohio 320 39035102200 Cernisa Triect 1022, Cayahoga County, Ohio 321 39035102200 Cernisa Triect 1023, Cayahoga County, Ohio 323 39035102200 Cernisa Triect 1028, Cayahoga County, Ohio 323 39035102200 Cernisa Triect 1028, Cayahoga County, Ohio 323 39035102000 Cernisa Triect 1028, Cayahoga County, Ohio 323 39035102000 Cernisa Triect 1028, Cayahoga County, Ohio 323 39035102000 Cernisa Triect 1604, Cayahoga County, Ohio 325 39035102000 Cernisa Triect 1604, Cayahoga County, Ohio	1581.01 1581.02 1801 1014 1017 1021.01 1021.02 1022 1022 1023 1027 1028 1802	5383 1439 5728 1779 1982 2647 3342 2721 3131 1925 3689 1787 2289	2422 940 140 549 272 1321 2129 2738 2043 2333 1547 2959 1785 254	1710 4443 1299 5179 1507 661 518 604 678 378 1160 32 2035	0.588156825 MIN 0.174623816 NONMIN 0.097289785 NONMIN 0.095844972 NONMIN 0.595844972 NONMIN 0.595849885 NONMIN 0.59589888 MIN 0.375828902 MIN 0.75828902 MIN 0.95852894 MIN 0.8585357588 MIN 0.86252892 MIN 0.86252893 MIN 0.110965487 NONMIN	1290 1671 2163 654 2269 761 778 1348 1306 1126 1298 832 1731 888	451 373 290 22 231 30 325 897 356 383 322 354 842 311	839 1198 1873 532 2028 731 453 449 951 743 976 478 899 354 965	0.349512403 LOW 0.25742839 NONLOW 0.134073047 NONLOW 0.1327711191 NONLOW 0.102257636 NONLOW 0.039421813 NONLOW 0.471737739 LOW 0.271812236 LOW 0.271812236 LOW 0.24807398 NONLOW 0.425480739 NONLOW 0.457480739 LOW 0.457480739 LOW 0.457480739 LOW 0.457480739 LOW 0.457480739 LOW 0.457480739 LOW	3284 3677 5656 1679 2750 4278 3087 5236 1692 2630 3650 2541 3678 3435 2707	314 0.055915104 NONPOV 510 0.138700027 NONPOV 58 0.058592717 NONPOV 58 0.034544372 NONPOV 403 0.146545455 NONPOV 207 0.076437558 NONPOV 107 0.052987013 POV 104 0.051465721 NONPOV 105 0.05298592 NONPOV 224 0.05509592 NONPOV 277 0.071425571 NONPOV 279 0.077425571 NONPOV 671 0.247375677 POV
313 39035168102 Cernisa Triect 1681.02, Cayahoga Coarty, Ohio 314 39035168100 Cernisa Triect 1681, Cayahoga Coarty, Ohio 315 39035160100 Cernisa Triect 1601, Cayahoga Coarty, Ohio 315 39035101700 Cernisa Triect 1017, Cayahoga Coarty, Ohio 316 39035101700 Cernisa Triect 1021.01, Cayahoga Coarty, Ohio 317 39035102102 Cernisa Triect 1021.02, Cayahoga Coarty, Ohio 318 39035102200 Cernisa Triect 1022, Cayahoga Coarty, Ohio 319 39035102200 Cernisa Triect 1023, Cayahoga Coarty, Ohio 320 39035102200 Cernisa Triect 1027, Cayahoga Coarty, Ohio 322 39035102200 Cernisa Triect 1027, Cayahoga Coarty, Ohio 322 39035102200 Cernisa Triect 1602, Cayahoga Coarty, Ohio 323 39035102200 Cernisa Triect 1602, Cayahoga Coarty, Ohio 324 39035102000 Cernisa Triect 1604, Cayahoga Coarty, Ohio 325 39035100200 Cernisa Triect 1604, Cayahoga Coarty, Ohio 326 39035100000 Cernisa Triect 1609, Cayahoga Coarty, Ohio 326 39035100000 Cernisa Triect 1609, Cayahoga Coarty, Ohio 327 390351010000 Cernisa Triect 1609, Cayahoga Coarty, Ohio 327 390351010000 Cernisa Triect 1609, Cayahoga Coarty, Ohio 327 390351010000 Cernisa Triect 1609, Cayahoga Coarty, Ohio	1561.01 1561.02 1601 1014 1017 1021.01 1021.02 1022 1023 1027 1028 1602 1604 1605 1605	5583 1439 5728 1779 1982 2847 3342 2221 3131 1925 5889 1787 2289 3220 3927 3530 3354	2422 940 140 549 272 1321 2123 2738 2043 2333 1547 2559 1755 294 497 515 549 225	1710 4443 1299 5179 1507 661 518 604 678 798 378 378 22 2035 2723 3412 2981 3099	0.588156825 NIN  0.174623816 NONMIN  0.09289455 NONMIN  0.095844972 NONMIN  0.058394885 NONMIN  0.054308762 MIN  0.054308762 MIN  0.054308762 MIN  0.05639686 MIN  0.156387588 MIN  0.85387588 MIN  0.85387588 MIN  0.110585467 NONMIN  0.156347836 NOMMIN  0.1156347836 NOMMIN  0.135524073 NOMMIN  0.1576028633 NOMMIN	1290 1571 2163 654 2259 761 778 1346 1308 1128 1295 832 1731 866 1131 1595 2112 1662 1516	451 373 290 22 231 30 325 397 355 383 322 354 842 311 166 177 625 225	839 1198 1673 532 2028 731 453 449 951 743 976 476 889 354 985 1421 1417 1437 1294	0.349512403 LOW 0.134073047 NONLOW 0.134073047 NONLOW 0.039711191 NONLOW 0.039421813 NONLOW 0.417737739 LOW 0.858413019 LOW 0.2711322355 LOW 0.340142095 LOW 0.24807366 NONLOW 0.486420356 NONLOW 0.486420356 NONLOW 0.48672797 LOW 0.110763454 NONLOW 0.135379051 NONLOW 0.136379051 NONLOW	3284 3877 5656 1879 2750 4278 3087 5236 1892 2630 3650 2241 3478 3435 2707 8465 5800 2706 4757	314 0.05615104 NONPON 510 0.13870027 NONPON 58 0.08859717 NONPON 58 0.034544372 NONPON 327 0.076437588 NONPON 327 0.076437588 NONPON 104 0.061465721 NONPON 104 0.061465721 NONPON 41 0.06121673 NONPON 41 0.061615588 NONPON 427 0.0747425871 NONPON 427 0.0747425871 NONPON 429 0.064475638 NONPON 421 0.244736387 POW 424 0.04473638 NONPON 425 0.0826813847 NONPON 425 0.0826813847 NONPON 426 0.0826813847 NONPON 427 0.024675638 NONPON 428 0.0826813847 NONPON 429 0.082681384 NONPON 429 0.082681384 NONPON 429 0.0826
313 39035168102 Cernisa Tract 1861.02, Cayahoga Coarty, Chio 314 390351681000 Cernisa Tract 1801, Cayahoga Coarty, Chio 315 39035101000 Cernisa Tract 1904, Cayahoga Coarty, Chio 315 39035101700 Cernisa Tract 1907, Cayahoga Coarty, Chio 316 39035102101 Cernisa Tract 1907, Cayahoga Coarty, Chio 318 39035102101 Cernisa Tract 1902.02, Cayahoga Coarty, Chio 319 39035102102 Cernisa Tract 1902.02, Cayahoga Coarty, Chio 319 39035102000 Cernisa Tract 1902, Cayahoga Coarty, Chio 321 39035102000 Cernisa Tract 1902, Cayahoga Coarty, Chio 321 39035102000 Cernisa Tract 1902, Cayahoga Coarty, Chio 323 39035102000 Cernisa Tract 1902, Cayahoga Coarty, Chio 324 39035102000 Cernisa Tract 1902, Cayahoga Coarty, Chio 325 39035100000 Cernisa Tract 1904, Cayahoga Coarty, Chio 326 39035100000 Cernisa Tract 1909, Cayahoga Coarty, Chio 326 39035100000 Cernisa Tract 1909, Cayahoga Coarty, Chio 327 39035101100 Cernisa Tract 1909, Cayahoga Coarty, Chio 328 39035101000 Cernisa Tract 1902, Cayahoga Coarty, Chio 328 39035101000 Cernisa Tract 1902, Cayahoga Coarty, Chio	1581.01 1581.02 1601 1014 1017 1021.02 1022 1023 1022 1023 1002 1002 1002 10	5383 4439 5728 1779 1982 2647 3342 2721 3131 1925 3689 1787 2289 3220 3927 3530 3154 2642	2422 940 140 549 272 1321 2139 2738 2043 2333 1547 2559 1785 549 255 549 255 273	1710 4443 1299 5179 1507 661 518 604 678 798 378 1180 32 2005 2723 3412 2381	0.588159825 NIW 0.174623816 NONMIN 0.097298785 NONMIN 0.095844972 NONMIN 0.095844972 NONMIN 0.096394885 NONMIN 0.096398488 NIW 0.59639896 MIN 0.745129352 MIN 0.856399584 MIN 0.856399584 MIN 0.109659584 NONMIN 0.110265487 NONMIN 0.151524079 NONMIN 0.151524079 NONMIN 0.151524079 NONMIN 0.153346386 NOMMIN 0.153346386 NOMMIN 0.1533361 NOMMIN	1290 1571 2183 554 2290 761 778 1346 1306 1129 832 1731 866 1131 1598 2112 1662 1516 1306	451 373 290 22 231 30 325 997 358 353 322 354 842 311 168 177 696 225 222 227	839 1198 1873 532 2028 731 453 449 951 743 976 478 889 354 985 1421 1417 1437 1294 1029	0.349512403 LOW 0.25742839 NONLOW 0.134073047 NONLOW 0.1032711191 NONLOW 0.1032421813 NONLOW 0.47737789 LOW 0.271322358 LOW 0.240142088 LOW 0.240142088 LOW 0.44807328 NONLOW 0.487628173 LOW 0.487628173 LOW 0.110763454 NONLOW 0.136373061 NONLOW 0.136373061 NONLOW 0.14847299 NONLOW 0.148437995 NONLOW	3284 3877 5656 1879 2750 4278 3057 5236 1892 2830 3650 2841 3878 3436 2707 4465 5893 2706 4757 2460	314 0.05615106 NONPOV 510 0.138700027 NONPOV 58 0.068593717 NONPOV 58 0.0365454732 NONPOV 403 0.146545455 NONPOV 223 0.076437558 NONPOV 104 0.051465721 NONPOV 104 0.051465721 NONPOV 41 0.0613538 NONPOV 41 0.0613538 NONPOV 427 0.077425571 NONPOV 67 0.247675877 POV 49 0.054375877 POV 49 0.054375877 NONPOV 49 0.05631847 NONPOV 49 0.06631847 NONPOV 49 0.06631847 NONPOV 19 0.025015768 NONPOV 19 0.025015768 NONPOV 19 0.025015768 NONPOV 19 0.025015768 NONPOV 19 0.033084309 NONPOV
313 39035168102 Cerniss Triect 1681.02, Cayahoga County, Chio 314 39035168100 Cerniss Triect 1681, Cayahoga County, Chio 315 3903510400 Cerniss Triect 1614, Cayahoga County, Chio 316 39035101700 Cerniss Triect 1017, Cayahoga County, Chio 317 39035102101 Cerniss Triect 1021.01, Cayahoga County, Chio 319 39035102200 Cerniss Triect 1021.02, Cayahoga County, Chio 319 39035102200 Cerniss Triect 1022, Cayahoga County, Chio 320 39035102200 Cerniss Triect 1027, Cayahoga County, Chio 321 39035102700 Cerniss Triect 1027, Cayahoga County, Chio 322 39035102900 Cerniss Triect 1027, Cayahoga County, Chio 323 39035102900 Cerniss Triect 1027, Cayahoga County, Chio 324 3903510200 Cerniss Triect 1028, Cayahoga County, Chio 324 39035102900 Cerniss Triect 1605, Cayahoga County, Chio 325 39035103000 Cerniss Triect 1608, Cayahoga County, Chio 327 39035101000 Cerniss Triect 1608, Cayahoga County, Chio 327 39035101000 Cerniss Triect 1609, Cayahoga County, Chio 327 39035101000 Cerniss Triect 1611, Cayahoga County, Chio 328 39035101200 Cerniss Triect 1614, Cayahoga County, Chio 329 39035101200 Cerniss Triect 1614, Cayahoga County, Chio 329 39035101200 Cerniss Triect 1614, Cayahoga County, Chio	1561.01 1561.02 1601 1014 1017 1021.01 1021.02 1022 1023 1027 1028 1602 1604 1605 1611 1611 1614	5583 1439 5728 1779 1882 2847 3342 2721 3131 1925 3689 1787 2289 3220 3927 3530 3554 2842 3325	2422 940 140 549 2772 1321 2129 2738 2043 2333 1847 2509 1755 549 255 273 662	1710 4443 1299 5179 1507 661 518 604 678 798 378 1160 32 2035 2723 3412 2861 3099 2369 2369	0.585156825 MIN 0.174623816 NONMIN 0.097293765 NONMIN 0.095844972 NONMIN 0.09584972 NONMIN 0.0958398486 NONMIN 0.0958398486 MIN 0.0958398486 MIN 0.75082932 MIN 0.09583954 MIN 0.853637558 MIN 0.853637558 MIN 0.853637558 MIN 0.11029847 NONMIN 0.154347829 NONMIN 0.154347829 NONMIN 0.155347829 NONMIN 0.15633091 NONMIN 0.15633091 NONMIN 0.15633091 NONMIN 0.15633091 NONMIN	1290 1871 2163 654 2259 761 778 1346 1306 1126 832 1731 685 1131 1598 2112 1662 1516 1308	451 373 290 22 231 30 325 897 355 383 322 354 842 311 166 177 695 222 227 277 253	859 1198 1873 532 2028 731 453 449 951 743 976 478 889 354 985 1421 1417 1294 1029 1242	0.349612403 LOW 0.25742839 NONLOW 0.134073047 NONLOW 0.039711191 NONLOW 0.039711191 NONLOW 0.039421813 NONLOW 0.417737789 LOW 0.271822365 LOW 0.271822365 LOW 0.24807398 NONLOW 0.488420739 LOW 0.488420739 LOW 0.488420739 LOW 0.488420739 NONLOW 0.110783454 NONLOW 0.110783454 NONLOW 0.110783454 NONLOW 0.110783459 NONLOW	3284 3677 5656 1679 2750 4278 3087 5236 1692 2830 3650 2841 3678 3435 2707 6465 5893 2706 4787 2460 2508	314 0.036515104 NONPON 510 0.13870027 NONPON 58 0.036593717 NONPON 58 0.034544372 NONPON 327 0.076437558 NONPON 327 0.076437558 NONPON 328 0.03454455 NONPON 329 0.03548552 NONPON 321 0.05143552 NONPON 41 0.05143558 NONPON 427 0.071425871 NONPON 427 0.071425871 NONPON 428 0.0354558 NONPON 429 0.0354558 NONPON 430 0.03651636 NONPON 445 0.036516368 NONPON 445 0.036516368 NONPON 445 0.036651634 NONPON 445 0.036651
313 39035168102 Cernisa Triect 1681.02, Cayahoga Coarty, Ohio 314 39035168100 Cernisa Triect 1681, Cayahoga Coarty, Ohio 315 39035161000 Cernisa Triect 1694, Cayahoga Coarty, Ohio 315 39035101700 Cernisa Triect 1014, Cayahoga Coarty, Ohio 316 39035101700 Cernisa Triect 1021.01, Cayahoga Coarty, Ohio 317 39035102101 Cernisa Triect 1021.02, Cayahoga Coarty, Ohio 318 39035102200 Cernisa Triect 1021.02, Cayahoga Coarty, Ohio 319 39035102200 Cernisa Triect 1023, Cayahoga Coarty, Ohio 320 39035102200 Cernisa Triect 1023, Cayahoga Coarty, Ohio 321 39035102200 Cernisa Triect 1027, Cayahoga Coarty, Ohio 322 39035102200 Cernisa Triect 1027, Cayahoga Coarty, Ohio 323 39035102200 Cernisa Triect 1602, Cayahoga Coarty, Ohio 324 39035102000 Cernisa Triect 1604, Cayahoga Coarty, Ohio 325 39035102000 Cernisa Triect 1604, Cayahoga Coarty, Ohio 326 39035102000 Cernisa Triect 1609, Cayahoga Coarty, Ohio 328 39035102000 Cernisa Triect 1601, Cayahoga Coarty, Ohio 328 39035101000 Cernisa Triect 1611, Cayahoga Coarty, Ohio 329 39035101400 Cernisa Triect 1612, Cayahoga Coarty, Ohio 329 39035101400 Cernisa Triect 1614, Cayahoga Caurty, Ohio 320 32035101400 Cernisa Trie	1581.01 1581.02 1601 1014 1017 1021.01 1021.02 1023 1027 1028 1602 1602 1605 1609 1611 1612 1614	5583 1439 5728 1779 1982 2847 3342 2221 3131 1925 5889 1787 2289 3220 3927 3530 3354 2842 3225 3779	2422 940 140 549 272 1321 2738 2043 2333 1547 2559 274 497 515 549 255 273 682 417	1710 4443 1229 5179 1507 661 518 604 678 798 378 1180 32 2035 2723 3412 2861 3099 2169 2563 3382	0.588158625 MIN 0.174623818 NOMMN 0.097289785 NOMMN 0.095844972 NOMMN 0.095844972 NOMMN 0.0968496486 MIN 0.0968495486 MIN 0.09689686 MIN 0.05628962 MIN 0.05628962 MIN 0.05628962 MIN 0.05628962 MIN 0.05628962 MIN 0.05628963 MIN 0.05628963 MIN 0.15434687 NOMMIN 0.154347826 NOMMIN 0.154347826 NOMMIN 0.154347826 NOMMIN 0.1563524079 NOMMIN	1290 1571 2183 654 2259 761 778 1346 1308 1128 1295 832 1731 866 1131 1595 2112 1662 1516 1308	451 373 290 22 231 30 325 397 355 383 322 354 842 311 166 177 698 225 222 277 253 187	839 1198 1673 532 2028 731 453 449 951 743 976 476 889 354 985 1421 1417 1437 1294 1029 1242 1472	0.349512403 LOW 0.134073047 NONLOW 0.134073047 NONLOW 0.039711191 NONLOW 0.039711191 NONLOW 0.039421813 NONLOW 0.471737739 LOW 0.8584130718 LOW 0.271132255 LOW 0.340142086 LOW 0.340142086 LOW 0.44047366 NONLOW 0.457269713 LOW 0.4572697173 LOW 0.4572797 NONLOW 0.110763454 NONLOW 0.138373061 NONLOW 0.138373061 NONLOW 0.138373061 NONLOW 0.138373061 NONLOW 0.138230798 NONLOW 0.138230798 NONLOW 0.138230798 NONLOW 0.158230789 NONLOW 0.158230789 NONLOW	3284 3877 5656 1879 2750 4278 3087 5236 1892 2850 3650 2241 3478 3435 2707 8465 5803 2706 4757 2460 2508 3606	314 0.05615106 NONPOV 510 0.138700027 NONPOV 58 0.088592717 NONPOV 58 0.034544372 NONPOV 58 0.034544372 NONPOV 327 0.076437588 NONPOV 327 0.076437588 NONPOV 104 0.081465721 NONPOV 104 0.081465721 NONPOV 224 0.05036892 NONPOV 227 0.071426571 NONPOV 227 0.072760204 NONPOV 41 0.247375877 POV 429 0.04475638 NONPOV 475 0.050515478 NONPOV 476 0.050515478 NONPOV 477 0.05151578 NONPOV 478 0.050515478 NONPOV 479 0.050515478 NONPOV 470 0.050515478 NONPOV 471 0.035653388 NONPOV 472 0.051435407 NONPOV 473 0.050515478 NONPOV 474 0.035653388 NONPOV 475 0.035653388 NONPOV 475 0.035653388 NONPOV 476 0.035653388 NONPOV 477 0.035653388 NONPOV 478 0.035653388 NONPOV 479 0.035653388 NONPOV 479 0.035653388 NONPOV
313 39035168102 Cernisa Triect 1661.02, Cayahoga Coarty, Ohio 314 390351681000 Cernisa Triect 1601, Cayahoga Coarty, Ohio 315 39035160100 Cernisa Triect 1604, Cayahoga Coarty, Ohio 316 39035101700 Cernisa Triect 1017, Cayahoga Coarty, Ohio 317 39035102101 Cernisa Triect 1021.01, Cayahoga Coarty, Ohio 318 39035102102 Cernisa Triect 1021.02, Cayahoga Coarty, Ohio 319 39035102300 Cernisa Triect 1022.02, Cayahoga Coarty, Ohio 320 39035102300 Cernisa Triect 1022, Cayahoga Coarty, Ohio 321 39035102300 Cernisa Triect 1027, Cayahoga Coarty, Ohio 322 39035102300 Cernisa Triect 1027, Cayahoga Coarty, Ohio 323 39035100200 Cernisa Triect 1027, Cayahoga Coarty, Ohio 324 39035100200 Cernisa Triect 1027, Cayahoga Coarty, Ohio 324 39035100200 Cernisa Triect 1604, Cayahoga Coarty, Ohio 325 39035100000 Cernisa Triect 1609, Cayahoga Coarty, Ohio 327 39035101000 Cernisa Triect 1609, Cayahoga Coarty, Ohio 327 39035101000 Cernisa Triect 1609, Cayahoga Coarty, Ohio 328 39035101200 Cernisa Triect 1601, Cayahoga Coarty, Ohio 329 39035101200 Cernisa Triect 1614, Cayahoga Coarty, Ohio	1561.01 1561.02 1601 1014 1017 1021.01 1021.02 1022 1023 1027 1028 1602 1604 1605 1611 1611 1614	5583 1439 5728 1779 1882 2847 3342 2721 3131 1925 3689 1787 2289 3220 3927 3530 3554 2842 3325	2422 940 140 549 2772 1321 2129 2738 2043 2333 1847 2509 1755 549 255 273 662	1710 4443 1299 5179 1507 661 518 604 678 798 378 1160 32 2035 2723 3412 2861 3099 2369 2369	0.585156825 MIN 0.174623816 NONMIN 0.097293765 NONMIN 0.095844972 NONMIN 0.09584972 NONMIN 0.0958398486 NONMIN 0.0958398486 MIN 0.0958398486 MIN 0.75082932 MIN 0.09583954 MIN 0.853637558 MIN 0.853637558 MIN 0.853637558 MIN 0.11029847 NONMIN 0.154347829 NONMIN 0.154347829 NONMIN 0.155347829 NONMIN 0.15633091 NONMIN 0.15633091 NONMIN 0.15633091 NONMIN 0.15633091 NONMIN	1290 1871 2163 654 2259 761 778 1346 1306 1126 832 1731 685 1131 1598 2112 1662 1516 1308	451 373 290 22 231 30 325 897 355 383 322 354 842 311 166 177 695 222 227 277 253	859 1198 1873 532 2028 731 453 449 951 743 976 478 889 354 985 1421 1417 1294 1029 1242	0.349612403 LOW 0.25742839 NONLOW 0.134073047 NONLOW 0.039711191 NONLOW 0.039711191 NONLOW 0.039421813 NONLOW 0.417737789 LOW 0.271822365 LOW 0.271822365 LOW 0.24807398 NONLOW 0.488420739 LOW 0.488420739 LOW 0.488420739 LOW 0.488420739 NONLOW 0.110783454 NONLOW 0.110783454 NONLOW 0.110783454 NONLOW 0.110783459 NONLOW	3284 3677 5656 1679 2750 4278 3087 5236 1692 2830 3650 2841 3678 3435 2707 6465 5893 2706 4787 2460 2508	314 0.085815106 NONPOV 510 0.138700027 NONPOV 58 0.038593717 NONPOV 58 0.0385454732 NONPOV 403 0.148545551 NONPOV 203 0.026454558 NONPOV 1377 0.026875138 NONPOV 161 0.081465721 NONPOV 41 0.0613653 NONPOV 42 0.05205628 NONPOV 43 0.04613538 NONPOV 44 0.04613538 NONPOV 45 0.03084647 NONPOV 46 0.026157847 NONPOV 47 0.0308473698 NONPOV 19 0.025015788 NONPOV 19 0.035843599 NONPOV 10 0.035843599 NONPOV 12 0.03584359 NONPOV 12 0.03584359 NONPOV 12 0.03585338 NONPOV
313 39035168100 Centeus Tract 1861.02, Cayahoga County, Ohio 314 39035160100 Centeus Tract 1801, Cayahoga County, Ohio 315 39035161000 Centeus Tract 1801, Cayahoga County, Ohio 316 39035101700 Centeus Tract 1904, Cayahoga County, Ohio 316 39035101700 Centeus Tract 1907, Cayahoga County, Ohio 317 39035102101 Centeus Tract 1902, Cayahoga County, Ohio 318 39035102102 Centeus Tract 1902, Cayahoga County, Ohio 319 3903510200 Centeus Tract 1902, Cayahoga County, Ohio 321 3903510200 Centeus Tract 1902, Cayahoga County, Ohio 321 3903510200 Centeus Tract 1902, Cayahoga County, Ohio 323 3903510200 Centeus Tract 1902, Cayahoga County, Ohio 324 3903510200 Centeus Tract 1902, Cayahoga County, Ohio 324 3903510000 Centeus Tract 1902, Cayahoga County, Ohio 325 3903510000 Centeus Tract 1909, Cayahoga County, Ohio 326 3903510000 Centeus Tract 1909, Cayahoga County, Ohio 328 3903510000 Centeus Tract 1902, Cayahoga County, Ohio 329 3903510100 Centeus Tract 1912, Cayahoga County, Ohio 329 3903510100 Centeus Tract 1912, Cayahoga County, Ohio 330 3903510100 Centeus Tract 1912, Cayahoga County, Ohio 331 3903510100 Centeus Tract 1912, Cayahoga County, Ohio 331 3903510100 Centeus Tract 1915, Cayahoga County, Ohio 331 3903510100 Centeus Tract 1915, Cayahoga County, Ohio 331 3903510100 Centeus Tract 1915, Cayahoga County, Ohio 331 3903510100 Centeus Tract 1910, Cayahoga County, Ohio 331 390351000 Centeus Tract 1910, Cayahoga County, Ohio 331 390351000 Centeus Tract 1910, Cayahoga	1581,01 1581,02 1601 1014 1017 1021,01 1021,02 1022 1023 1027 1029 1602 1602 1603 1609 1609 1611 1611 1615 1615 1615	5383 1439 5728 1779 1982 2647 3342 2721 3131 1925 5689 1787 2289 3220 3927 3530 3354 2442 3225 3779 1959 2835 2128	2422 940 140 549 272 1321 2139 2043 2333 1547 2559 1755 515 549 255 273 662 417 572 790 484	1710 4443 1299 5179 1507 661 518 604 678 798 318 1160 32 2035 2723 3412 2361 2069 2369 2369 2369 2369 2369 2369 2369 2464	0.586156625 MIN 0.174623816 NONMIN 0.097289785 NOMMIN 0.095844972 NOMMIN 0.095844972 NOMMIN 0.096498486 NOMMIN 0.096498486 MIN 0.09639762 MIN 0.75026902 MIN 0.745129352 MIN 0.09639564 MIN 0.09639564 MIN 0.0853587588 MIN 0.10965487 NOMMIN 0.110965487 NOMMIN 0.15524079 NOMMIN 0.15524079 NOMMIN 0.15524079 NOMMIN 0.150371318 NOMMIN 0.10333061 NOMMIN 0.10333061 NOMMIN 0.10333061 NOMMIN 0.10333061 NOMMIN 0.1034568 NOMMIN 0.1034685 NOMMIN 0.206271318 NOMMIN 0.206271318 NOMMIN 0.206271318 NOMMIN 0.206271318 NOMMIN 0.2063651 NOMMIN 0.2063651 NOMMIN 0.201085707 NOMMIN 0.201085707 NOMMIN 0.201085707 NOMMIN 0.201085707 NOMMIN 0.201085707 NOMMIN 0.201085707 NOMMIN	1290 1571 2183 554 2299 761 778 1346 1308 1129 832 1731 666 1131 1598 2112 1682 1516 1308 1495 1659 962	451 373 290 22 231 30 325 397 358 353 322 354 842 311 168 177 696 225 227 253 187 361 97 127	839 1198 1873 532 2028 731 453 449 951 743 976 478 899 354 985 1421 1417 1437 1294 1029 1242 1242 1242 1242 1242 1384 950	0.349512403 LOW 0.134073047 NONLOW 0.134073047 NONLOW 0.039711191 NONLOW 0.039711191 NONLOW 0.039421813 NONLOW 0.471737789 LOW 0.8864130718 LOW 0.241073286 NONLOW 0.241073286 NONLOW 0.24407326 NONLOW 0.458480789 LOW 0.458480789 LOW 0.458480789 LOW 0.4585480789 LOW 0.148772787 NONLOW 0.110783454 NONLOW 0.158373051 NONLOW 0.158230789 NONLOW 0.158230789 NONLOW 0.158230789 NONLOW 0.15723555 NONLOW 0.15723559875 LOW 0.066352852 NONLOW	3284 3877 5656 1879 2750 4278 3087 5236 1892 2830 3650 2841 3435 2707 5465 5465 5466 5460 2706 4757 2460 2506 3506 3506	314 0.05615104 NONPOV 510 0.138700027 NONPOV 58 0.08859717 NONPOV 58 0.036544372 NONPOV 403 0.148545455 NONPOV 223 0.078437588 NONPOV 104 0.061485721 NONPOV 104 0.061485721 NONPOV 41 0.06121873 NONPOV 41 0.01613538 NONPOV 47 0.071428571 NONPOV 671 0.247378877 POV 475 0.05064107 NONPOV 476 0.05064107 NONPOV 190 0.068518847 NONPOV 191 0.025015768 NONPOV 192 0.051435407 NONPOV 105 0.056863338 NONPOV 105 0.056863338 NONPOV 105 0.072853543 NONPOV 105 0.072853543 NONPOV 105 0.056863338 NONPOV 107 0.07624119 NONPOV 108 0.07628119 NONPOV 109 0.056863338 NONPOV 109 0.07628119 NONPOV 109 0.07628119 NONPOV 109 0.07628119 NONPOV 109 0.056863338 NONPOV 109 0.07628119 NONPOV 109 0.0762813543 NONPOV 109 0.07628119 NONPOV 109 0.0762
313 39035168102 Centeus Tract 1661.02, Cayahoga County, Chio 314 39035160100 Centeus Tract 1601, Cayahoga County, Chio 315 39035161000 Centeus Tract 1601, Cayahoga County, Chio 316 39035101700 Centeus Tract 1014, Cayahoga County, Chio 316 39035101700 Centeus Tract 1017, Cayahoga County, Chio 317 39035102101 Centeus Tract 1021.02, Cayahoga County, Chio 318 39035102102 Centeus Tract 1021.02, Cayahoga County, Chio 319 39035102200 Centeus Tract 1022, Cayahoga County, Chio 320 39035102300 Centeus Tract 1022, Cayahoga County, Chio 321 39035102300 Centeus Tract 1028, Cayahoga County, Chio 322 39035102000 Centeus Tract 1028, Cayahoga County, Chio 323 39035100200 Centeus Tract 1028, Cayahoga County, Chio 324 39035100500 Centeus Tract 1602, Cayahoga County, Chio 325 39035100500 Centeus Tract 1608, Cayahoga County, Chio 325 39035101000 Centeus Tract 1608, Cayahoga County, Chio 327 39035101000 Centeus Tract 1608, Cayahoga County, Chio 329 3903510100 Centeus Tract 1608, Cayahoga County, Chio 320 3903510100 Centeus Tract 1614, Cayahoga County, Chio 330 3903510100 Centeus Tract 1614, Cayahoga County, Chio 330 3903510100 Centeus Tract 1615, Cayahoga County, Chio 330 3903510100 Centeus Tract 1616, Cayahoga County, Chio 330 3903510100 Centeus Tract 1701.01, Cayahoga County, Chio 330 3903510100 Centeus Tract 1702.02, Cayahoga County, Chio 330 39035101000 Centeus Tract 1702.01, Cayahoga County, Chio 330 390351010000 Centeus Tract 1702.01, Cayahoga County, Chio 330 3903510100000000000000000000000000000000	1561.01 1561.02 1601 1014 1017 1021.01 1021.02 1022 1023 1027 1027 1602 1602 1603 1611 1612 1614 1615 1616 1617 1616 1702.01	5383 1439 5728 1779 1982 2647 3342 2721 3331 1925 3660 1787 2289 3220 3027 3530 3354 2642 3225 3779 1959 2835 2128 3898	2422 940 140 549 2772 1321 2129 2738 2043 2333 1547 2509 1755 264 497 515 549 285 273 662 417 572 790 484 484	1710 4443 1299 5179 1507 661 516 604 678 798 378 1180 322 2005 2723 3412 2881 3009 2563 3382 2563 3382 2465 1644	0.584159825 MIN 0.174623818 NONMIN 0.097293785 NONMIN 0.095844972 NONMIN 0.095844972 NONMIN 0.095839885 NONMIN 0.095839888 MIN 0.395828902 MIN 0.375828902 MIN 0.375828902 MIN 0.09583937558 MIN 0.08583937558 MIN 0.110969487 NONMIN 0.151549487 NONMIN 0.1515494738 NONMIN 0.1515494738 NONMIN 0.1515494738 NONMIN 0.1515494738 NONMIN 0.1515494738 NONMIN 0.1515494738 NONMIN 0.252848738 NONMIN 0.252848738 NONMIN 0.252848777 NOMMIN 0.25285777 NOMMIN 0.279858757 NOMMIN 0.279858757 NOMMIN	1290 1871 2163 554 2259 761 778 1346 1306 1298 832 1731 686 1131 1598 2112 1682 1516 1308 1495 1495 1495 1495 1497	451 373 290 22 231 30 325 997 355 352 354 842 311 166 177 896 225 222 277 253 187 97 127 270	859 1198 1873 532 2028 731 453 449 951 743 976 478 889 354 489 354 1421 1417 1294 1029 1242 1442 1442 1384 950 1627	0.349612403 LOW 0.25742839 NONLOW 0.134073047 NONLOW 0.134073047 NONLOW 0.039711191 NONLOW 0.039421813 NONLOW 0.417737789 LOW 0.47737789 LOW 0.271822358 LOW 0.271822358 LOW 0.24807398 NONLOW 0.48844032 LOW 0.48844032 LOW 0.48842032 LOW 0.48842032 LOW 0.488728373 LOW 0.110783454 NONLOW 0.1207787 NONLOW 0.1207797 NONLOW 0.150373061 NONLOW 0.150373061 NONLOW 0.160230282 NONLOW 0.177273505 NONLOW	5284 5677 5656 1679 2750 4278 5087 5236 1692 2650 2641 3678 3435 2707 6465 5893 2706 4757 2460 2508 3606 3606 3606 3606 3606 3606 3606 36	314 0.036815104 NONPON 510 0.13870027 NONPON 58 0.036593717 NONPON 58 0.036594372 NONPON 58 0.036544372 NONPON 327 0.078437558 NONPON 223 0.036914158 NONPON 104 0.081485721 NONPON 104 0.081485721 NONPON 104 0.081485721 NONPON 105 0.06121873 NONPON 107 0.071425871 NONPON 220 0.072785204 NONPON 107 0.071425871 NONPON 108 0.08613687 NONPON 109 0.036813687 NONPON 109 0.036813687 NONPON 120 0.035813687 NONPON 121 0.035863338 NONPON 122 0.035863388 NONPON 123 0.031435407 NONPON 124 0.035863338 NONPON 125 0.035863338 NONPON 126 0.037224119 NONPON 127 0.037224119 NONPON 128 0.037224119 NONPON 129 0.037224119 NONPON 120 0.037224119 NONPON 121 0.037224119 NONPON 122 0.037224119 NONPON 123 0.037224119 NONPON 124 0.037224119 NONPON 125 0.037224119 NONPON 126 0.037224119 NONPON 127 0.037224119 NONPON 128 0.037224119 NONPON 129 0.037224119 NONPON 120 0.037224119 NONPON 121 0.047721158 NONPON 122 0.037224119 NONPON 123 0.047721158 NONPON 124 0.047721158 NONPON 125 0.037224119 NONPON 126 0.047721158 NONPON 127 0.047721158 NONPON 128 0.047721158 NONPON 129 0.047721158 NONPON 120 0.047721158 NONPON 120 0.047721158 NONPON 120 0.047721158 NONPON 121 0.047721158 NONPON 122 0.047721158 NONPON 123 0.047721158 NONPON
313 39035168100 Census Tract 1661.02, Cayahoga Coarty, Ohio 314 39035160100 Census Tract 1601, Cayahoga Coarty, Ohio 315 3903510100 Census Tract 1601, Cayahoga Coarty, Ohio 315 39035101700 Census Tract 1014, Cayahoga Coarty, Ohio 316 39035101700 Census Tract 1021.01, Cayahoga Coarty, Ohio 317 39035102101 Census Tract 1021.02, Cayahoga Coarty, Ohio 318 39035102200 Census Tract 1022, Cayahoga Coarty, Ohio 319 39035102200 Census Tract 1022, Cayahoga Coarty, Ohio 320 39035102200 Census Tract 1022, Cayahoga Coarty, Ohio 321 39035102200 Census Tract 1022, Cayahoga Coarty, Ohio 322 39035102200 Census Tract 1022, Cayahoga Coarty, Ohio 323 39035102200 Census Tract 1022, Cayahoga Coarty, Ohio 323 39035102200 Census Tract 1025, Cayahoga Coarty, Ohio 323 39035100200 Census Tract 1002, Cayahoga Coarty, Ohio 325 3903510000 Census Tract 1605, Cayahoga Coarty, Ohio 327 3903510100 Census Tract 1612, Cayahoga Coarty, Ohio 329 3903510100 Census Tract 1612, Cayahoga Coarty, Ohio 329 3903510100 Census Tract 1615, Cayahoga Coarty, Ohio 330 3903510100 Census Tract 1615, Cayahoga Coarty, Ohio 330 3903510000 Census Tract 1615, Cayahoga Coarty, Ohio 330 39035170001 Census Tract 1615, Cayahoga Coarty, Ohio 330 39035170001 Census Tract 1610, Cayahoga Coarty, Ohio 330035170001 Census Tract 1701.01, Cayahoga Coarty, Ohio 330035170001 Census Tract 1702.01, Cayahoga Coarty, Ohio 340055171002 Census Tract 1702.01, Cayahoga Coarty, Ohio	1581,01 1581,02 1681 1001 1014 1021,01 1021,01 1022 1023 1023 1026 1602 1602 1602 1609 1610 1611 1614 1615 1615 1616 1702,01 1702,01 1702,01 1702,01 1702,01	5383 1439 5728 1779 1982 2847 3342 2721 3131 1925 3689 1787 2289 3320 3927 3530 3354 2642 325 3779 1989 2835 2128 3898 4047	2422 940 140 549 272 1321 2738 2043 2333 1547 2559 1785 294 497 515 549 295 273 662 417 572 790 484 485 2883	1710 4443 1299 5179 1507 661 518 604 678 378 1180 32 2035 2723 3412 2881 3099 2563 3382 1387 2045 1644 3446 864	0.588158625 MIN 0.174623818 NOMMIN 0.097289785 NOMMIN 0.095844972 NOMMIN 0.095844972 NOMMIN 0.09639786 MIN 0.096398782 MIN 0.550398902 MIN 0.785039902 MIN 0.55039902 MIN 0.085039584 MIN 0.085039584 MIN 0.085039584 MIN 0.085039585 MIN 0.08503959 MIN 0.1543447825 NOMMIN 0.11034587 NOMMIN 0.154347825 NOMMIN 0.15035091 NOMMIN 0.15035091 NOMMIN 0.10339081 NOMMIN 0.10339081 NOMMIN 0.1034665 NOMMIN 0.1034665 NOMMIN 0.205271318 NOMMIN 0.205271318 NOMMIN 0.205271318 NOMMIN 0.205271318 NOMMIN 0.279859677 NOMMIN 0.279859671 NOMMIN 0.2798596901 NOMMIN	1290 1571 2183 554 2299 761 778 1346 1308 1128 832 1731 865 1131 1595 2112 1682 1516 1306 1495 1480 1495 1481 1077	451 373 290 22 231 30 325 397 355 383 322 354 842 311 166 177 695 225 227 277 253 361 97 127 270 468	839 1198 1873 532 2028 731 453 449 951 743 976 478 889 354 965 1421 1417 1437 1294 1029 1242 1472 601 1384 950 1436	0.349612403 LOW 0.125742839 NONLOW 0.134073047 NONLOW 0.039711191 NONLOW 0.039711191 NONLOW 0.039421813 NONLOW 0.471737739 LOW 0.868413019 LOW 0.2711322356 LOW 0.340142096 LOW 0.2407366 NONLOW 0.426407366 NONLOW 0.426407366 NONLOW 0.426407367 NONLOW 0.110763454 NONLOW 0.136379051 NONLOW 0.136379051 NONLOW 0.112713505 NONLOW	3284 3877 5656 1879 2750 4278 3087 5236 1892 2841 3650 2841 3678 3436 2707 6465 5800 2706 4757 2460 2508 3606 3093 2783 2994 1883	314 0 035615104 NONPON 510 0.13870027 NONPON 58 0.08859717 NONPON 58 0.034544372 NONPON 43 0.14654545 NONPON 327 0.078437588 NONPON 104 0.081485721 NONPON 104 0.081485721 NONPON 104 0.081485721 NONPON 41 0.08121873 NONPON 41 0.08121873 NONPON 47 0.071428571 NONPON 47 0.071428571 NONPON 47 0.071428571 NONPON 48 0.0836818847 NONPON 49 0.084578638 NONPON 49 0.084578638 NONPON 49 0.084578638 NONPON 100 0.086518847 NONPON 100 0.086518847 NONPON 100 0.086518847 NONPON 100 0.086518848 NONPON 105 0.035685338 NONPON 105 0.035685338 NONPON 105 0.014772158 NONPON 105 0.014731723 NONPON
313 39035168102 Census Tract 1661.02, Cayahoga County, Ohio 314 39035160100 Census Tract 1601, Cayahoga County, Ohio 315 3903510100 Census Tract 1601, Cayahoga County, Ohio 316 39035101700 Census Tract 1017, Cayahoga County, Ohio 316 39035102102 Census Tract 1021, Cayahoga County, Ohio 318 39035102102 Census Tract 1021.02, Cayahoga County, Ohio 319 39035102102 Census Tract 1021.02, Cayahoga County, Ohio 319 39035102100 Census Tract 1022, Cayahoga County, Ohio 320 39035102300 Census Tract 1023, Cayahoga County, Ohio 321 39035102300 Census Tract 1023, Cayahoga County, Ohio 321 39035102300 Census Tract 1028, Cayahoga County, Ohio 323 39035102300 Census Tract 1028, Cayahoga County, Ohio 324 39035160300 Census Tract 1602, Cayahoga County, Ohio 325 39035160300 Census Tract 1609, Cayahoga County, Ohio 326 39035160300 Census Tract 1609, Cayahoga County, Ohio 328 39035160100 Census Tract 1609, Cayahoga County, Ohio 329 39035161000 Census Tract 1601, Cayahoga County, Ohio 329 39035161000 Census Tract 1604, Cayahoga County, Ohio 320 39035161000 Census Tract 1604, Cayahoga County, Ohio 330 39035161000 Census Tract 1615, Cayahoga County, Ohio 331 39035170101 Census Tract 1616, Cayahoga County, Ohio 333 39035170101 Census Tract 1616, Cayahoga County, Ohio 333 39035170101 Census Tract 1616, Cayahoga County, Ohio 333 39035170201 Census Tract 1710.01, Cayahoga County, Ohio 333 39035170201 Census Tract 1710.02, Cayahoga County, Ohio 336 39035170001 Census Tract 1710.02, Cayahoga County, Ohio 336 39035170001 Census Tract 1710.04, Cayahoga County, Ohio 336 39035170001 Census Tract 1710.04, Cayahoga County, Ohio 336 39035170001 Census Tract 1710.04, Cayahoga County, Ohio	1581,01 1581,02 1581,02 1601 1014 1017 1021,01 1022,02 1023 1027 1028 1602 1603 1609 1611 1615 1616 1701,01 1702,02 1711,02 1711,02 1711,02	5383 1439 5728 1779 1982 2847 3342 2721 3331 1925 3689 1787 2289 3220 3927 3530 3354 2642 3225 3779 1989 2835 2735 2842 325 3779 1989 2835 2735 2842 2842 325 3898 4047 2091	2422 940 140 549 272 1321 2129 2738 2043 2333 1547 2559 1785 254 497 515 549 255 273 682 417 572 790 484 482 3083 1627	1710 4443 1299 5179 1507 661 518 604 678 798 378 1180 32 2035 2723 3412 2981 3099 2863 3382 1387 2045 1664 3446 3644 464	0.586156825 MIN 0.174623816 NONMIN 0.097289785 NONMIN 0.095844972 NONMIN 0.095844972 NONMIN 0.0968498486 MIN 0.0968498486 MIN 0.0968498486 MIN 0.096898486 MIN 0.750329922 MIN 0.750329922 MIN 0.095839584 MIN 0.095839584 MIN 0.085039594 MIN 0.10365407 NONMIN 0.15654079 NONMIN 0.156524079 NONMIN 0.159524079 NONMIN 0.159524079 NONMIN 0.103393051 NONMIN 0.095037318 NONMIN 0.095037318 NONMIN 0.095037318 NONMIN 0.110346853 NONMIN 0.205495570 NONMIN 0.205495570 NONMIN 0.275959612 NONMIN 0.275959612 NONMIN 0.77505660 NONMIN 0.175959911 NONMIN 0.77505660 NONMIN 0.175959611 NONMIN	1290 1571 2183 554 2299 761 778 1346 1308 1129 832 1731 885 1131 1682 1598 2112 1682 1516 1308 1495 1699 982 1481 1077 1897	451 373 290 22 231 30 325 897 358 353 322 354 842 311 168 177 896 225 227 253 187 381 97 127 270 468 158	839 1198 1873 532 2028 731 453 449 951 743 976 478 889 354 985 1421 1417 1437 1294 1029 1242 1242 1242 1364 950 1627	0.349612403 LOW 0.25742839 NONLOW 0.134073047 NONLOW 0.139711191 NONLOW 0.102257638 NONLOW 0.039421813 NONLOW 0.47737789 LOW 0.268419019 LOW 0.271322358 LOW 0.340142085 LOW 0.240142085 LOW 0.425490789 LOW 0.425490789 LOW 0.425490789 LOW 0.446772797 NONLOW 0.110763454 NONLOW 0.139739197 LOW 0.158379081 NONLOW 0.126239799 NONLOW 0.127213555 NONLOW 0.127213555 NONLOW 0.137229875 LOW 0.066322822 NONLOW 0.117223955 NONLOW 0.117213555 NONLOW 0.117213555 NONLOW 0.117213555 NONLOW 0.117213555 NONLOW 0.117213555 NONLOW 0.117213555 NONLOW 0.11721319149 NONLOW 0.11721319149 NONLOW 0.11721319149 NONLOW 0.11721319149 NONLOW 0.11721319149 NONLOW 0.11721319149 NONLOW	3284 3677 5656 1679 2750 4278 3087 5236 1692 2630 3550 2841 3478 3436 2707 2707 2465 5893 2706 4787 2460 2908 3506 3093 2783 2783 2783 2783 2783 2783 2783 278	314 0.05615106 NONPOV 510 0.138700027 NONPOV 58 0.038593717 NONPOV 58 0.038593717 NONPOV 58 0.0385454752 NONPOV 403 0.14854555 NONPOV 104 0.051465721 NONPOV 104 0.051465721 NONPOV 104 0.051465721 NONPOV 107 0.071425571 NONPOV 107 0.071425571 NONPOV 108 0.057260204 NONPOV 109 0.057260204 NONPOV 109 0.0515768 NONPOV 109 0.0515768 NONPOV 109 0.051435407 NONPOV 100 0.05143540
313 39035168100 Census Tract 1661.02, Cayahoga Coarty, Chio 314 390351681000 Census Tract 1601, Cayahoga Coarty, Chio 315 39035101000 Census Tract 1601, Cayahoga Coarty, Chio 316 39035101700 Census Tract 1014, Cayahoga Coarty, Chio 317 39035102100 Census Tract 1021.02, Cayahoga Coarty, Chio 318 39035102100 Census Tract 1021.02, Cayahoga Coarty, Chio 318 39035102100 Census Tract 1022.02, Cayahoga Coarty, Chio 319 39035102100 Census Tract 1022.02, Cayahoga Coarty, Chio 321 39035102300 Census Tract 1022, Cayahoga Coarty, Chio 321 3903510200 Census Tract 1022, Cayahoga Coarty, Chio 322 39035102000 Census Tract 1022, Cayahoga Coarty, Chio 323 39035102000 Census Tract 1022, Cayahoga Coarty, Chio 323 39035100200 Census Tract 1028, Cayahoga Coarty, Chio 325 39035100000 Census Tract 1608, Cayahoga Coarty, Chio 325 39035100000 Census Tract 1608, Cayahoga Coarty, Chio 327 39035101000 Census Tract 1609, Cayahoga Coarty, Chio 327 39035101000 Census Tract 1614, Cayahoga Coarty, Chio 320 39035101000 Census Tract 1614, Cayahoga Coarty, Chio 330 39035101000 Census Tract 1615, Cayahoga Coarty, Chio 331 39035101000 Census Tract 1615, Cayahoga Coarty, Chio 331 39035101001 Census Tract 1701.01, Cayahoga Coarty, Chio 343 39035170101 Census Tract 1702.01, Cayahoga Coarty, Chio 334 39035170101 Census Tract 1702.01, Cayahoga Coarty, Chio 335 39035171002 Census Tract 1702.01, Cayahoga Coarty, Chio 336 39035171004 Census Tract 1702.01, Cayahoga Coarty, Chio 336 39035171004 Census Tract 1702.01, Cayahoga Coarty, Chio 336 39035171004 Census Tract 1702.01, Cayahoga Coarty, Chio 336 39035170000 Census Tract 1702.01, Cayahoga Coarty, Chio 336 39035171004 Census Tract 1702.01, Cayahoga Centry, Chio 336 39035171004 Census Tract 1702.01, Cayahoga Centry, Chio 336 39035171004 Census Tract 1702.01, Cayahoga Cent	1581,01 1581,02 1681 1001 1014 1021,01 1021,01 1022 1023 1023 1026 1602 1602 1602 1609 1610 1611 1614 1615 1615 1616 1702,01 1702,01 1702,01 1702,01 1702,01	5383 1439 5728 1779 1882 2847 3342 2721 3131 1925 3689 1787 2389 3220 3927 3530 3354 2842 3325 3779 1859 2835 2128 3927 2893 2927 2893 2927 2927 2927 2927 2927 2927 2927 29	2422 940 140 549 2772 1321 2129 2738 2043 2353 1547 2599 1755 294 497 515 549 295 273 662 417 790 484 462 3083 1627 999	1710 4443 1299 5179 1507 661 518 604 678 378 1180 32 2035 2723 3412 2881 3099 2563 3382 1387 2045 1644 3446 864	0.586156825 MIN 0.174623816 NONMIN 0.097289785 NONMIN 0.095844972 NONMIN 0.095844972 NONMIN 0.095839885 NONMIN 0.095839886 MIN 0.095839886 MIN 0.750826902 MIN 0.750826902 MIN 0.09583937558 MIN 0.08583937558 MIN 0.08593938 MIN 0.110968487 NONMIN 0.151849838 NONMIN 0.151849838 NONMIN 0.151849838 NONMIN 0.151849838 NONMIN 0.206271318 NONMIN 0.103369501 NONMIN 0.21085707 NONMIN 0.211798885 MIN 0.77098850 MIN	1290 1871 2183 554 2259 761 778 1346 1306 1126 832 1731 685 1131 1595 2112 1662 1516 1308 1495 1659 982 1461 1077 1897	451 373 290 22 231 30 325 397 355 383 322 354 342 311 166 177 695 222 277 253 187 381 97 127 270 468 156 279	839 1198 1873 532 2028 731 453 449 951 743 976 478 889 354 965 1421 1417 1294 1029 1242 1472 601 1384 950 1627 1436 893	0.349612403 LOW 0.25742839 NONLOW 0.134073047 NONLOW 0.039711191 NONLOW 0.039711191 NONLOW 0.039421813 NONLOW 0.039421813 NONLOW 0.47737739 LOW 0.271822355 LOW 0.2407396 NONLOW 0.241822355 LOW 0.340132096 LOW 0.425480799 LOW 0.425480799 LOW 0.425480799 LOW 0.43672977 NONLOW 0.110763454 NONLOW 0.135739091 NONLOW 0.135739091 NONLOW 0.112713505 NONLOW 0.12723930799 NONLOW 0.112713505 NONLOW 0.1127137571 LOW	3284 3877 5656 1879 2750 4278 3087 5236 1892 2841 3650 2841 3678 3436 2707 6465 5800 2706 4757 2460 2508 3606 3093 2783 2994 1883	314 0.05615106 NONPOV 510 0.138700027 NONPOV 58 0.036593717 NONPOV 58 0.036593717 NONPOV 58 0.036544372 NONPOV 327 0.076437558 NONPOV 223 0.056216158 NONPOV 104 0.051465721 NONPOV 115 0.06521673 NONPOV 41 0.051613538 NONPOV 427 0.077425571 NONPOV 427 0.077425571 NONPOV 429 0.05636560 NONPOV 421 0.045475637 NONPOV 425 0.05636560 NONPOV 426 0.05636560 NONPOV 427 0.07745638 NONPOV 428 0.0563660 NONPOV 429 0.051435407 NONPOV 129 0.051435407 NONPOV 120 0.0574560 NONPOV 120 0.0574560 NONPOV 121 0.072563543 NONPOV 122 0.072563543 NONPOV 123 0.057472158 NONPOV 124 0.072563543 NONPOV 125 0.057472158 NONPOV 126 0.072563543 NONPOV 127 0.072563543 NONPOV 128 0.057472158 NONPOV 129 0.057472158 NONPOV 120 0.072563543 NONPOV 121 0.115562971 NONPOV 121 0.115562971 NONPOV 121 0.115562971 NONPOV 121 0.115562971 NONPOV 127 0.05233333 NONPOV 127 0.05233333 NONPOV 127 0.05233333 NONPOV
313 39035168100 Centeus Tract 1661.02, Cayahoga County, Chio 314 39035160100 Centeus Tract 1601, Cayahoga County, Chio 315 3903510100 Centeus Tract 1601, Cayahoga County, Chio 316 39035101700 Centeus Tract 1017, Cayahoga County, Chio 316 39035101700 Centeus Tract 1017, Cayahoga County, Chio 318 39035102101 Centeus Tract 1021.02, Cayahoga County, Chio 319 39035102100 Centeus Tract 1021.02, Cayahoga County, Chio 319 39035102100 Centeus Tract 1022, Cayahoga County, Chio 320 39035102300 Centeus Tract 1022, Cayahoga County, Chio 321 39035102300 Centeus Tract 1028, Cayahoga County, Chio 322 39035102000 Centeus Tract 1028, Cayahoga County, Chio 323 39035100200 Centeus Tract 1028, Cayahoga County, Chio 324 39035100000 Centeus Tract 1602, Cayahoga County, Chio 325 39035100000 Centeus Tract 1608, Cayahoga County, Chio 325 390351001000 Centeus Tract 1608, Cayahoga County, Chio 327 39035101000 Centeus Tract 1608, Cayahoga County, Chio 329 3903510100 Centeus Tract 1608, Cayahoga County, Chio 320 3903510100 Centeus Tract 1608, Cayahoga County, Chio 330 3903510100 Centeus Tract 1614, Cayahoga County, Chio 330 3903510100 Centeus Tract 1615, Cayahoga County, Chio 331 3903510000 Centeus Tract 1616, Cayahoga County, Chio 331 3903510000 Centeus Tract 1702.01, Cayahoga County, Chio 333 39035170101 Centeus Tract 1702.02, Cayahoga County, Chio 333 39035170101 Centeus Tract 1702.02, Cayahoga County, Chio 333 39035170201 Centeus Tract 1702.02, Cayahoga County, Chio 333 3903517000 Centeus Tract 1702.02, Cayahoga County, Chio 333 3903517000 Centeus Tract 1702.02, Cayahoga County, Chio 333 3903517000 Centeus Tract 1702.03, Cay	1581.01 1581.02 1601 1014 1021.01 1022.02 1023 1027 1028 1602 1602 1605 1609 1611 1615 1612 1614 1615 1616 1702.02 1711.02 1712.03 1711.02 1711.02 1711.02 1711.03 1712.04 1034 1034 1034 1034 1035 1036 1037 1037 1037 1037 1037 1037 1037 1037	5383 1439 5728 1779 1982 2647 3342 2721 3331 1925 3689 1787 2289 3220 3027 3530 3354 2242 3225 3779 1959 2835 2128 3898 4047 2091 1567 1157 3332	2422 940 140 549 272 1321 2129 2738 2043 2333 1547 2559 1755 549 254 497 515 549 255 273 682 417 572 790 484 452 2083	1710 4443 1299 5179 1507 661 518 604 678 798 378 1180 322 2035 2723 3412 2981 3099 2883 3362 2883 3362 2884 3446 3644 3446 3685 4855 482	0.586156825 MIN 0.174623816 NONMIN 0.097289785 NONMIN 0.095844972 NONMIN 0.095844972 NONMIN 0.095849885 NONMIN 0.095839885 NONMIN 0.095839888 MIN 0.750828902 MIN 0.750828902 MIN 0.750828902 MIN 0.095839588 MIN 0.0858387588 MIN 0.10958547838 NONMIN 0.15554079 NONMIN 0.155524079 NONMIN 0.159524079 NONMIN 0.10958387588 NOMIN 0.295838758 NOMIN 0.295838758 NOMIN 0.2958581 NOMIN 0.2958581 NOMIN 0.2958581 NOMIN 0.2958581 NOMIN 0.27585961 NOMIN 0.27585961 NOMIN 0.27585961 NOMIN 0.27585961 NOMIN 0.27585961 NOMIN 0.27585961 NOMIN 0.775985961 NOMIN 0.775975969 MIN 0.775975996 MIN 0.375759991 NOMIN 0.775975996 MIN 0.375759991 NOMIN	1290 1671 2163 654 2259 761 778 1346 1306 1126 832 1731 686 1131 1598 2112 1662 1516 1308 1495 1689 982 1481 1077 1897 1897 1897 1897 1897	451 373 290 22 231 30 325 997 355 353 322 354 842 311 166 177 896 225 222 277 253 187 97 127 270 468 156 279 175 279 279 488 156 279 279 270 270 270 270 270 270 270 270	859 1198 1373 532 2028 731 453 449 951 743 976 478 889 354 421 1417 1294 1029 1242 1472 1242 1472 1384 950 1627 1436 950 1627	0.349612403 LOW 0.25742839 NONLOW 0.134073047 NONLOW 0.134073047 NONLOW 0.039711191 NONLOW 0.039421813 NONLOW 0.039421813 NONLOW 0.47757789 LOW 0.271822358 LOW 0.271822358 LOW 0.24807398 NONLOW 0.488424032 LOW 0.488424032 LOW 0.488424032 LOW 0.488424032 LOW 0.148772378 NONLOW 0.110783454 NONLOW 0.12907197 LOW 0.110783456 NONLOW 0.150373051 NONLOW 0.150373051 NONLOW 0.150373051 NONLOW 0.1107213505 NONLOW 0.1107213505 NONLOW 0.110720149 NONLOW 0.117720149 NONLOW	5284 5677 5656 1679 2750 4278 5087 5236 1692 2650 2641 3678 3435 2707 6465 5893 2706 4757 2460 2508 3606 3606 3606 3606 3606 3606 3606 36	314 0.096615104 NONPOV 510 0.138700027 NONPOV 388 0.088593717 NONPOV 55 0.034544372 NONPOV 430 0.14854545 NONPOV 327 0.078437588 NONPOV 328 0.054914156 NONPOV 1377 0.262387013 POV 141 0.0613538 NONPOV 224 0.063085692 NONPOV 411 0.0613538 NONPOV 227 0.072428571 NONPOV 229 0.07278204 NONPOV 239 0.07278204 NONPOV 441 0.05015786 NONPOV 451 0.05015786 NONPOV 452 0.05615845 NONPOV 129 0.07281578 NONPOV 120 0.07281543 NONPOV 121 0.07281543 NONPOV 122 0.07281543 NONPOV 123 0.07281543 NONPOV 124 0.07281543 NONPOV 125 0.07281543 NONPOV 126 0.07281543 NONPOV 127 0.07281543 NONPOV 128 0.014772158 NONPOV 129 0.014772158 NONPOV 120 0.01405442 NONPOV 121 0.114531723 NONPOV 122 0.07283133 NONPOV 123 0.114531723 NONPOV 124 0.08233333 NONPOV 125 0.08233333 NONPOV 126 0.08233333 NONPOV 127 0.08233333 NONPOV 128 0.014772158 NONPOV 129 0.014772158 NONPOV 120 0.08233333 NONPOV 121 0.113562971 NONPOV 121 0.113562971 NONPOV 121 0.113562971 NONPOV 121 0.113562971 NONPOV 121 0.113562971 NONPOV 121 0.11362971 NONPOV 121 0.11362971 NONPOV 121 0.11362971 NONPOV 120 0.08233333 NONPOV 120 0.08233333 NONPOV 120 0.0824242 NONPOV 120 0.08233333 NONPOV 120 0.08233333 NONPOV 120 0.08233333 NONPOV 120 0.08233333 NONPOV 120 0.08233333 NONPOV
313 39035168102 Cernisa Triect 1661.02, Cayahoga Coarty, Ohio 314 39035168100 Cernisa Triect 1601, Cayahoga Coarty, Ohio 315 3903510100 Cernisa Triect 1604, Cayahoga Coarty, Ohio 316 39035101700 Cernisa Triect 1014, Cayahoga Coarty, Ohio 317 39035102101 Cernisa Triect 1021.01, Cayahoga Coarty, Ohio 317 39035102101 Cernisa Triect 1021.02, Cayahoga Coarty, Ohio 319 39035102200 Cernisa Triect 1021.02, Cayahoga Coarty, Ohio 320 39035102200 Cernisa Triect 1022, Cayahoga Coarty, Ohio 321 39035102200 Cernisa Triect 1027, Cayahoga Coarty, Ohio 322 39035102200 Cernisa Triect 1027, Cayahoga Coarty, Ohio 323 39035102200 Cernisa Triect 1027, Cayahoga Coarty, Ohio 323 39035102000 Cernisa Triect 1027, Cayahoga Coarty, Ohio 323 39035100200 Cernisa Triect 1028, Cayahoga Coarty, Ohio 324 39035100200 Cernisa Triect 1608, Cayahoga Coarty, Ohio 325 39035100000 Cernisa Triect 1609, Cayahoga Coarty, Ohio 327 3903510100 Cernisa Triect 1609, Cayahoga Coarty, Ohio 327 3903510100 Cernisa Triect 1614, Cayahoga Coarty, Ohio 330 39035101000 Cernisa Triect 1614, Cayahoga Coarty, Ohio 330 3903510100 Cernisa Triect 1615, Cayahoga Coarty, Ohio 331 3903510100 Cernisa Triect 1615, Cayahoga Coarty, Ohio 333 39035170101 Cernisa Triect 1615, Cayahoga Coarty, Ohio 333 39035170202 Cernisa Triect 1702.01, Cayahoga Coarty, Ohio 333 39035171000 Cernisa Triect 1702.01, Cayahoga Coarty, Ohio 333 39035170202 Cernisa Triect 1702.01, Cayahoga Coarty, Ohio 333 39035171000 Cernisa Triect 1702.01, Cayahoga Coarty, Ohio 333 39035171000 Cernisa Triect 1702.01, Cayahoga Coarty, Ohio 330 39035171000 Cernisa Triect 1702.01, Cayahoga Coarty, Ohio 340 39035171000 Cernisa Triect 1702.01, Cayahoga Coarty, Ohio 340 39035171000 Cernisa Triect 1702.01, Cayahoga Coarty, Ohio 340 39035171000 Cernisa Triect 1702.01, Cayahoga Coarty,	1581,01 1581,02 1581,02 1681 1691 1014 1021,01 1022,01 1022 1022 1022 1022 102	5383 1439 5728 1779 1882 2847 3342 2721 3131 1925 3689 1787 2289 3220 3327 3354 2842 3225 3779 1989 2735 2128 325 327 327 328 327 328 327 328 327 328 329 329 329 329 329 329 329 329 329 329	2422 940 140 549 272 1321 2133 2738 2043 2333 1547 2559 1765 294 497 515 549 295 273 682 417 572 790 484 484 482 3083 1822 3083 1929 3083 1929 3083 1939 3083 1949 3083 3084 3084 3085	1710 4443 1299 5179 1507 681 518 604 678 798 378 1180 32 2035 2723 3412 2881 3099 2589 2589 2589 4584 464 464 464 568 855 482 783	0.586156825 MIN 0.174623816 NONMIN 0.097289785 NONMIN 0.095844972 NONMIN 0.095844972 NONMIN 0.095849785 NONMIN 0.0958394885 NONMIN 0.0958398486 MIN 0.095839584 MIN 0.095839584 MIN 0.095839584 MIN 0.085839586 MIN 0.085839586 MIN 0.110098487 NONMIN 0.110143986 NONMIN 0.156347826 NONMIN 0.156347826 NONMIN 0.159587670 NONMIN 0.109589570 NONMIN 0.109589570 NONMIN 0.109589570 NONMIN 0.11034685 NONMIN 0.278659612 NONMIN 0.278659610 NONMIN 0.2856442137 MIN 0.885642137 MIN 0.8856442137 MIN 0.885644137 MIN	1290 1671 2163 654 2299 761 778 1346 1308 1128 832 1731 666 1131 1598 2112 1662 1516 1306 1495 1690 962 1461 1077 1897 1894 827 1897 1894 827 873 1273 1273	451 373 290 22 231 30 325 897 355 383 322 354 842 311 166 177 695 225 222 277 253 187 361 97 127 270 468 156 279 175 388 196	859 1198 1873 532 2028 731 453 449 951 743 976 478 889 354 965 1421 1417 1294 1029 1242 1472 601 1364 950 1627 1438 685 393 498 885 1091	0.349512403 LOW 0.125742839 NONLOW 0.134073047 NONLOW 0.039711191 NONLOW 0.039711191 NONLOW 0.039421813 NONLOW 0.039421813 NONLOW 0.47737789 LOW 0.2711322355 LOW 0.340142095 LOW 0.2401386 NONLOW 0.425480799 LOW 0.425480799 LOW 0.425480799 LOW 0.425480799 NONLOW 0.110783454 NONLOW 0.110783454 NONLOW 0.110783454 NONLOW 0.110783456 NONLOW 0.112713505 NONLOW 0.1127135071 LOW 0.1127135071 LOW 0.245793319 NONLOW 0.112713571 LOW 0.245793319 NONLOW 0.112713571 LOW 0.245793319 NONLOW 0.11275571 LOW 0.245793319 NONLOW	3284 3877 5656 1879 2750 4278 3087 5236 1892 2850 3650 2841 3878 3435 2707 6465 5893 2706 4757 2460 2508 3505 3093 2783 3494 3594 1863 1868 3000 3488 1388 1388 1388 1388 1388 1388 1388	314 0.056615104 NONPOV 510 0.138700027 NONPOV 388 0.088592717 NONPOV 55 0.034544372 NONPOV 403 0.144654545 NONPOV 327 0.078437588 NONPOV 328 0.094014158 NONPOV 1377 0.262367313 POV 141 0.06121673 NONPOV 41 0.06121673 NONPOV 424 0.05006562 NONPOV 427 0.077425571 NONPOV 427 0.077425571 NONPOV 429 0.047435817 POV 429 0.08516847 NONPOV 429 0.08516847 NONPOV 429 0.05515768 NONPOV 420 0.0551435407 NONPOV 420 0.072783030 NONPOV 421 0.072783333 NONPOV 422 0.072783343 NONPOV 423 0.072783343 NONPOV 424 0.072783543 NONPOV 425 0.072783543 NONPOV 426 0.072783543 NONPOV 427 0.07283543 NONPOV 428 0.07283543 NONPOV 429 0.072783543 NONPOV 421 0.014772158 NONPOV 421 0.072783543 NONPOV 422 0.07283543 NONPOV 423 0.114331723 NONPOV 424 0.07283543 NONPOV 425 0.07283543 NONPOV 426 0.072835333 NONPOV 427 0.05233333 NONPOV 429 0.072935353 NONPOV 420 0.072935353 NONPOV 420 0.172903563 POV 420 0.152267928 NONPOV
313 39035168100 Centeus Tract 1661.02, Cayahoga County, Chio 314 39035160100 Centeus Tract 1601, Cayahoga County, Chio 315 3903510100 Centeus Tract 1601, Cayahoga County, Chio 316 39035101700 Centeus Tract 1017, Cayahoga County, Chio 316 39035101700 Centeus Tract 1017, Cayahoga County, Chio 318 39035102101 Centeus Tract 1021.02, Cayahoga County, Chio 319 39035102100 Centeus Tract 1021.02, Cayahoga County, Chio 319 39035102100 Centeus Tract 1022, Cayahoga County, Chio 320 39035102300 Centeus Tract 1022, Cayahoga County, Chio 321 39035102300 Centeus Tract 1028, Cayahoga County, Chio 322 39035102000 Centeus Tract 1028, Cayahoga County, Chio 323 39035100200 Centeus Tract 1028, Cayahoga County, Chio 324 39035100000 Centeus Tract 1602, Cayahoga County, Chio 325 39035100000 Centeus Tract 1608, Cayahoga County, Chio 325 390351001000 Centeus Tract 1608, Cayahoga County, Chio 327 39035101000 Centeus Tract 1608, Cayahoga County, Chio 329 3903510100 Centeus Tract 1608, Cayahoga County, Chio 320 3903510100 Centeus Tract 1608, Cayahoga County, Chio 330 3903510100 Centeus Tract 1614, Cayahoga County, Chio 330 3903510100 Centeus Tract 1615, Cayahoga County, Chio 331 3903510000 Centeus Tract 1616, Cayahoga County, Chio 331 3903510000 Centeus Tract 1702.01, Cayahoga County, Chio 333 39035170101 Centeus Tract 1702.02, Cayahoga County, Chio 333 39035170101 Centeus Tract 1702.02, Cayahoga County, Chio 333 39035170201 Centeus Tract 1702.02, Cayahoga County, Chio 333 3903517000 Centeus Tract 1702.02, Cayahoga County, Chio 333 3903517000 Centeus Tract 1702.02, Cayahoga County, Chio 333 3903517000 Centeus Tract 1702.03, Cay	1581.01 1581.02 1601 1014 1021.01 1022.02 1023 1027 1028 1602 1602 1605 1609 1611 1615 1612 1614 1615 1616 1702.02 1711.02 1712.03 1711.02 1711.02 1711.02 1711.03 1712.04 1034 1034 1034 1034 1035 1036 1037 1037 1037 1037 1037 1037 1037 1037	5383 1439 5728 1779 1982 2647 3342 2721 3331 1925 3689 1787 2289 3220 3027 3530 3354 2242 3225 3779 1959 2835 2128 3898 4047 2091 1567 1157 3332	2422 940 140 549 272 1321 2129 2738 2043 2333 1547 2559 1755 549 254 497 515 549 255 273 682 417 572 790 484 452 2083	1710 4443 1299 5179 1507 661 518 604 678 798 378 1180 322 2035 2723 3412 2981 3099 2883 3362 2883 3362 2884 3446 3644 3446 3685 4855 482	0.586156825 MIN 0.174623816 NONMIN 0.097289785 NONMIN 0.095844972 NONMIN 0.095844972 NONMIN 0.095849885 NONMIN 0.095839885 NONMIN 0.095839888 MIN 0.750828902 MIN 0.750828902 MIN 0.750828902 MIN 0.095839588 MIN 0.0858387588 MIN 0.10958547838 NONMIN 0.15554079 NONMIN 0.155524079 NONMIN 0.159524079 NONMIN 0.10958387588 NOMIN 0.295838758 NOMIN 0.295838758 NOMIN 0.2958581 NOMIN 0.2958581 NOMIN 0.2958581 NOMIN 0.2958581 NOMIN 0.27585961 NOMIN 0.27585961 NOMIN 0.27585961 NOMIN 0.27585961 NOMIN 0.27585961 NOMIN 0.27585961 NOMIN 0.775985961 NOMIN 0.775975969 MIN 0.775975996 MIN 0.375759991 NOMIN 0.775975996 MIN 0.375759991 NOMIN	1290 1671 2163 654 2259 761 778 1346 1306 1126 832 1731 686 1131 1598 2112 1662 1516 1308 1495 1689 982 1481 1077 1897 1897 1897 1897 1897	451 373 290 22 231 30 325 997 355 353 322 354 842 311 166 177 896 225 222 277 253 187 97 127 270 468 156 279 175 279 279 488 156 279 279 270 270 270 270 270 270 270 270	859 1198 1373 532 2028 731 453 449 951 743 976 478 889 354 421 1417 1294 1029 1242 1472 1242 1472 1384 950 1627 1436 950 1627	0.349612403 LOW 0.25742839 NONLOW 0.134073047 NONLOW 0.134073047 NONLOW 0.039711191 NONLOW 0.039421813 NONLOW 0.039421813 NONLOW 0.47757789 LOW 0.271822358 LOW 0.271822358 LOW 0.24807398 NONLOW 0.488424032 LOW 0.488424032 LOW 0.488424032 LOW 0.488424032 LOW 0.148772378 NONLOW 0.110783454 NONLOW 0.12907197 LOW 0.110783456 NONLOW 0.150373051 NONLOW 0.150373051 NONLOW 0.150373051 NONLOW 0.1107213505 NONLOW 0.1107213505 NONLOW 0.110720149 NONLOW 0.117720149 NONLOW	5284 5677 5656 1679 2750 4278 5087 5236 1692 2650 2641 3678 3435 2707 6465 5893 2706 4757 2460 2508 3606 3606 3606 3606 3606 3606 3606 36	314 0.039615104 NONPOV 510 0.138700027 NONPOV 388 0.088593717 NONPOV 55 0.034544372 NONPOV 430 0.14854545 NONPOV 327 0.078437588 NONPOV 1377 0.252387013 POV 141 0.0613838 NONPOV 224 0.08308582 NONPOV 41 0.01613838 NONPOV 227 0.077428571 NONPOV 229 0.072782204 NONPOV 237 0.07428578 NONPOV 240 0.08508588 NONPOV 251 0.072782204 NONPOV 252 0.07278204 NONPOV 150 0.086518847 NONPOV 150 0.08518847 NONPOV 150 0.0728178 NONPOV 151 0.07281818 NONPOV 152 0.07281818 NONPOV 153 0.07281818 NONPOV 154 0.07281818 NONPOV 155 0.07281818 NONPOV 156 0.07281818 NONPOV 157 0.07281818 NONPOV 158 0.014772188 NONPOV 159 0.014772188 NONPOV 150 0.08308333 NONPOV 151 0.114331723 NONPOV 152 0.07283333 NONPOV 153 0.014772188 NONPOV 154 0.08233333 NONPOV 157 0.08233333 NONPOV 157 0.08233333 NONPOV 157 0.08233333 NONPOV 157 0.08233333 NONPOV 157 0.08233333 NONPOV 159 0.08233333 NONPOV 160 0.08233333 NONPOV 161 0.082333333 NONPOV 162 0.082422 NONPOV 163 0.082422 NONPOV 164 0.082422 NONPOV

# Attachment J: GCRTA Vehicle Assignment by Route 2021

# GCRTA Vehicle Assignment by Route 2021

	OCI	IA VEHICLE ASSI		10 2021	
		Vehicle_Assigned?	Values		
		TRUE	TRUE	FALSE	
MINLOW_Status	fixed_Route	Average of Fleet_Age	Count of Fleet_Age		No Vehicle Data
MINLOW	1			35	4%
MINLOW	2		150	0	0%
MINLOW	3		933	25	3%
MINLOW	6		1,156	188	14%
MINLOW	7			0	0%
MINLOW	8			0	0%
MINLOW	9			0	0%
MINLOW	10		•	0	0%
MINLOW	11			0	0%
MINLOW	14		973	13	1%
MINLOW	15	4.68	856	13	1%
MINLOW	16	13.50	175	0	0%
MINLOW	18		260	52	17%
MINLOW	19		978	0	0%
MINLOW	22	10.67	788	155	16%
MINLOW	25			88	15%
MINLOW	28	4.67	1,003	17	2%
MINLOW	31	4.26	624	0	0%
MINLOW	34	4.88	150	5	3%
MINLOW	37	4.36	450	0	0%
MINLOW	39	4.58	130	0	0%
MINLOW	40	3.86	490	0	0%
MINLOW	41	4.29	753	0	0%
MINLOW	45	14.21	483	70	13%
MINLOW	48	4.02	626	0	0%
MINLOW	50	4.75	234	0	0%
MINLOW	51	4.06	916	86	9%
MINLOW	62	5.00	505	0	0%
MINLOW	71	12.70	358	40	10%
MINLOW	78		476	82	15%
MINLOW	90	12.61	405	48	11%
MINLOW	94	4.58	242	6	2%
MINLOW Total		6.70	18,410	923	5%
NONMINLOW	26			101	11%
NONMINLOW	53	4.00	315	40	11%
NONMINLOW	54	15.71	224	32	13%
NONMINLOW	55	7.69	490	38	7%
NONMINLOW	77	10.19	314	32	9%
NONMINLOW	83	14.69	407	105	21%
NONMINLOW	86	13.86	210	30	13%
NONMINLOW	251	2.00	60	0	0%
NONMINLOW Total		11.19	2,857	378	12%

## Attachment K: GCRTA Vehicle Headway by Route 2021

# GCRTA Vehicle Headway by Route 2021<sup>1</sup>


ROUTE#	ROUTE NAME	PEAK	BASE	DISTRICT	CAT	CLASSIFICATION	SERVICE TIME
1	1 - ST. CLAIR	15	15	HAYDEN	R	MINLOW	All Day
2	2 - EAST 79TH	60	60	TRISKETT	CF	MINLOW	All Day
3	3 - SUPERIOR	15	15	HAYDEN	R	MINLOW	All Day
6	6 - HEALTHLINE	15	15	HAYDEN	R	MINLOW	All Day
7	7/7A - MONTICELLO	30	30	HAYDEN	CF	MINLOW	All Day
8	8 - CEDAR-BUCKEYE	60	60	HAYDEN	R	MINLOW	All Day
9	9 - MAYFIELD-HOUGH	30	30	HAYDEN	R	MINLOW	All Day
10	10 - EAST 105TH-LAKESHORE	15	15	HAYDEN	CF	MINLOW	All Day
11	11 - QUINCY-CEDAR	30	30	HAYDEN	R	MINLOW	All Day
14	14/14A - KINSMAN	15	15	HAYDEN	R	MINLOW	All Day
15	15 - UNION-HARVARD	15	15	HAYDEN	R	MINLOW	All Day
16	16 - EAST 55TH	60	60	TRISKETT	CF	MINLOW	All Day
18	WEST 98TH-GARFIELD	60	60	TRISKETT	CF	MINLOW	All Day
19	19/19A/19B - BROADWAY	15	15	HAYDEN	R	MINLOW	All Day
22	22 - LORAIN	15	15	TRISKETT	R	MINLOW	All Day
25	25 - MADISON-CLARK	30	30	TRISKETT	R	MINLOW	All Day
26	26/26A - DETROIT	15	15	TRISKETT	R	NONMINLOW	All Day
28	28/28A - EUCLID	15	15	HAYDEN	CF	MINLOW	All Day
31	31 - ST. CLAIR-BABBITT	30	30	HAYDEN	CF	MINLOW	All Day
34	34 - EAST 200TH-GREEN	60	60	HAYDEN	CF	MINLOW	All Day
35	35 - LEE BLVD-EAST 123RD	45	45	HAYDEN	CF	MINLOW	All Day
37	37 - HAYDEN-EAST 185TH	30	30	HAYDEN	CF	MINLOW	All Day
39	39 - LAKESHORE	30	N/A	HAYDEN	R	MINLOW	Peak
40	40 - LAKEVIEW-LEE	30	30	HAYDEN	CF	MINLOW	All Day
41	41/41F - WARRENSVILLE	30	30	HAYDEN	CF	MINLOW	All Day
45	45 - RIDGE-FULTON	30	30	TRISKETT	R	MINLOW	All Day
48	48 - EAST 131ST	30	30	HAYDEN	CF	MINLOW	All Day
50	50 - EAST 116TH	60	60	HAYDEN	CF	MINLOW	All Day
51	51/51A - METROHEALTH LINE	15	15	TRISKETT	R	MINLOW	All Day
53	53/53A - METROHEALTH LINE-BROADVIEW	30	60	TRISKETT	R	NONMINLOW	All Day
54	54 - BROOKPARK-ROCKSIDE	60	60	TRISKETT	CF	NONMINLOW	All Day
55	55/B/C - CLEVELAND STATE LINE	15	30	TRISKETT	R	NONMINLOW	All Day
62	B LINE TROLLEY	15	15	TRISKETT	DL	MINLOW	All Day
71	71 - PEARL-TIEDEMAN	30	60	TRISKETT	R	MINLOW	All Day
77	77 - BRECKSVILLE	60	60	TRISKETT	R	NONMINLOW	All Day
78	78- WEST 117TH-PURITAS	30	30	TRISKETT	CF	MINLOW	All Day
83	83 -WARREN-W. 130TH	30	30	TRISKETT	CF	NONMINLOW	All Day
86	86 - ROCKY RIVER DR-BAGLEY	60	60	TRISKETT	CF	NONMINLOW	All Day
90	90 - BROADWAY-LIBBY	30	30	TRISKETT	R	MINLOW	All Day
94	94 - EAST 260TH-RICHMOND	60	60	HAYDEN	CF	MINLOW	All Day
251	251 - STRONGSVILLE P-N-R	30	N/A	TRISKETT	PNR	NONMINLOW	Peak

<sup>1</sup> Schedules effective June 2021

## **Attachment L: GCRTA On-Time Performance 2021**

Contract Con		and the second s	Time Perfori	mance by Rout	e 2021			
Sum of On_Time_Performance		Report_Month						
MINLOW_Status	Route Route_Name	July 2021	The second secon	September 2021	October 2021	November 2021	December 2021 On Time Perform	
MINLOW	1 1 St. Clair	85.14%	85.63%	88.33%	92.01%	92.40%	87.66%	88.46
MINLOW	2 2 E.79	80.30%	84.23%	84.20%	84.27%	84.62%	83.75%	83.59
MINLOW	3 3 Superior	92.26%	90.48%	83.88%	86.89%	87.64%	86.38%	88.01
MINLOW	6 HealthLine	88.31%	85.71%	87.10%	89.07%	89.40%	90.17%	88.40
MINLOW	7 7/7A Monticello	90.70%	89.32%	88.42%	88.53%	89.19%	88.97%	89.19
MINLOW	8 8 Cedar - Buckeye	82.69%	79.54%	80.55%	85.53%	89.32%	87.95%	84.66
MINLOW	9 9 Mayfield - Hough	81.16%	80.31%	80.83%	79.89%	78.94%	77.72%	79.82
MINLOW	10 10 E.105 - Lakeshore	88.25%	87.77%	86.74%	87.30%	88.38%	89.58%	88.03
MINLOW	11 11 Quincy - Cedar	71.86%	69.47%	65.87%	64.35%	66.46%	70.63%	68.17
MINLOW	14 14/14A Kinsman	68.45%	64.36%	61.00%	54.65%	59.18%	63.79%	61.98
MINLOW	15 15 Union - Harvard	63.61%	66.38%	61.09%	69.26%	74.08%	76.11%	68.64
MINLOW	16 16 E.55	89.75%	90.44%	90.15%	86.53%	91.21%	89.67%	89.68
MINLOW	18 18 W.98 - Garfield	85.50%	84.77%	84.81%	87.26%	87.13%	86.59%	86.03
MINLOW	19 19/19A/19B Broadway	81.36%	80.23%	79.81%	82.18%	83.17%	83.18%	81.68
MINLOW	22 22 Lorain	72.67%	70.90%	75.08%	75.18%	79.69%	78.97%	75.36
MINLOW	25 25 Madison - Clark	80.06%	78.88%	80.92%	78.03%	80.92%	81.16%	79.99
MINLOW	28 28/28A Euclid	93.59%	93.95%	93.73%	86.37%	86.40%	86.78%	90.27
MINLOW	31 31 St. Clair - Babbitt	36.87%	86.20%	90.72%	92.01%	88.55%	90.79%	89.14
MINLOW	34 34 E.200 - Green	79.72%	86.12%	88.75%	85.13%	87.29%	87.10%	85.74
MINLOW	35 35 Lee - E.123	73.72.0		00.75%	43.434	01,25,0	90.26%	90.26
MINLOW	37 37 Hayden - E.185	83.29%	83.00%	91.10%	92.23%	92.98%	91.04%	89.14
MINLOW	39 39 Lakeshore	94.26%	93.72%	92.56%	92.47%	95.90%	91.52%	93.42
MINLOW	40 40 Lakeview - Lee	90.24%	87.91%	85.03%	86.48%	85.79%	89.09%	87.51
MINLOW	41 41/41F Warrensville	82.54%	81.88%	79.50%	82.92%	87.10%	88.79%	84.07
MINLOW	45 45 Ridge - Fulton	77.59%	80.84%	84.66%	84.74%	85.66%	85.70%	83.31
MINLOW	48 48 E.131	90.44%	87.50%	86.13%	84.18%	86.63%	87.94%	87.17
MINLOW	50 50 E.116	88.70%	88.55%	85.48%	93.56%	93.92%	92.26%	90.38
MINLOW	51 51/51A MetroHealth Line	71.77%	70.47%	73.34%	74.72%	79.90%	80.57%	75.07
MITTER TO	and distance of the state of th	84.83%		79.99%	79.90%			10 -10-1
MINLOW	62 B-Line Trolley		81.48%			80.33%	79.07%	80.98
MINLOW	71 71 Pearl - Tiedeman	87.23%	85.03%	83.15%	82.70%	83.43%	81.83%	83.82
MINLOW	78 78 W.117 - Puritas	91.17%	89.37%	87.67%	84.33%	85.03%	86.97%	87.37
MINLOW	90 90 Broadway - Libby	80.28%	77.00%	73.67%	75.72%	80.68%	83.71%	78.46
MINLOW On Time Performance - MINLOW Route	94 94 E.260 - Richmond	83.52%	82.35%	83.59%	84.32%	87.39%	84.57%	84.33 81.15
CONTRACTOR DESCRIPTION OF THE PARTY OF THE P		81.46%	80.23%	79.83%	80.26%	82.15%	82.86%	
NONMINLOW	26 26/26A Detroit	68.71%	67.55%	72.72%	73.63%	73.68%	76.97%	72.33
NONMINLOW	53 53/53A MetroHealth - Broadview	84.77%	84.37%	82.34%	83.26%	84.36%	86.42%	84.24
NONMINLOW	54 54 Brookpark - Rockside	92.41%	91.89%	90.14%	84.14%	83,38%	83.88%	87.41
NONMINLOW	55 55/55B/55C Cleveland State Line	82.28%	78.77%	77.65%	75.34%	79.62%	81.72%	79.19
NONMINLOW	.77 77 Brecksville	86.52%	87.06%	84.12%	84.97%	83.99%	82.18%	84.79
NONMINLOW	83 83 Warren - W.130	86.87%	88.08%	86.06%	87.06%	88.44%	86.46%	87.13
NONMINLOW	86 86 Rocky River Dr - Bagley	83,27%	86.01%	85.28%	83.95%	85.47%	79.68%	83.97
NONMINLOW	251 251 Strongsville Park-n-Ride	89.97%	86.18%	81.54%	80.00%	86.46%	86.92%	85.34
On Time Performance - NONMINLOW		80.63%	79.59%	79.92%	79.67%	80,64%	81.48%	80.32
On Time Performance - Fixed Route Bu	is Service	81.35%	80.14%	79.84%	80.17%	81.93%	82.66%	81.03

# Attachment M: GCRTA Title VI Analysis 4.12.2020



To: Joel Freilich, Director, Service Management Dept.

From: Jeffrey Macko, Planning Team Leader, Service Planning Section

Subject: GCRTA April 12 Service Reduction - Title VI Analysis

Date: April 24, 2020

Effective April 12, 2020, the Greater Cleveland Regional Transit Authority (GCRTA) implemented a major service reduction in response to the COVID-19 pandemic. Since the duration of the reduced service was not known, the GCRTA Service Planning staff performed a Title VI equity analysis prior to implementing the service reduction.


Analysis of the service reduction showed that no service area residents would experience a change in transit service availability as defined in the GCRTA transit availability standard approved by the Federal Transit Administration and set forth in the GCRTA Service Code Section 1013.04. Therefore, the analysis concluded that no disparate impact and no disproportionate burden would occur with respect to transit service availability.

Review of all the other service standards and policies showed that three of them (i.e., on-time performance, service amenities, and vehicle assignment) were likewise unaffected by the service reduction, and therefore had no potential for disparate impact and/or disproportionate burden.

The potential for disparate impact and disproportionate burden was limited to two closely related standards - vehicle load and vehicle headway – because service frequencies were changed on many routes, effective April 12. Therefore a route-by-route analysis was conducted to determine, first, whether either standard would be violated by the service change, and second, whether the service change would cause a disparate impact or a disproportionate burden

The first analysis showed that neither standard would be violated. Vehicle loads and vehicle headways were expected to remain compliant with the applicable standards. Monitoring will be conducted on a short-term and long-term basis to detect and correct any violation of the applicable standards.

The second analysis was conducted by separating all the routes into the categories previously established by the GCRTA Title VI service monitoring system. In this monitoring system, a GCRTA route is classified as a "MINLOW" route if it serves



Minority/Low-Income areas as defined in the most recent FTA Title VI Circular. All routes not classified as "MINLOW" are classified as "NONMINLOW." Adverse changes to vehicle loads and vehicle headways can be quantified by calculating the percentage reduction of in-service vehicle-hours per week operated on each route. The analysis results are presented in Table 1, below.

Table 1: Analysis Results

	Pre April 12 In-Service Vehicle Hours	Post April 12 In-Service Vehicle Hours	Percent Change
MINLOW ROUTES*	21,512.50	18,891.48	-12%
NONMINLOW*	1,789.02	1,380.02	-23%

<sup>\*</sup> As defined in the preceding paragraph

As shown in Table 1, the adverse effects are actually less significant on the "MINLOW" routes than on the other ("NONMINLOW") routes. In conclusion, the analysis showed that the April 12 service change does not have a disparate impact or a disproportionate burden as defined in the GCRTA Title VI policies.

Seffrey Macko

Planning Team Leader, Service Planning Section